



Completed

2.4 - 2.9m, Low Priority

Less than 2.4m, High Priority

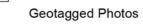
Less than 2.4m, Medium Priority

Less than 2.4m, Low Priority

Temporary Link **Missing Links Priority**

Long Term Planning Option

Property Boundaries
















Map 43 - A



Completed

2.4 - 2.9m, Low Priority

Less than 2.4m, High Priority

Less than 2.4m, Medium Priority

Less than 2.4m, Low Priority

Temporary Link **Missing Links Priority**

Long Term Planning Option

Property Boundaries

Geotagged Photos













Map 44 - A



Map 44 - B



Map 44 - C



Completed

2.4 - 2.9m, Low Priority

Less than 2.4m, High Priority

Less than 2.4m, Medium Priority

Less than 2.4m, Low Priority

Temporary Link

Missing Links Priority

Long Term Planning Option

Property Boundaries

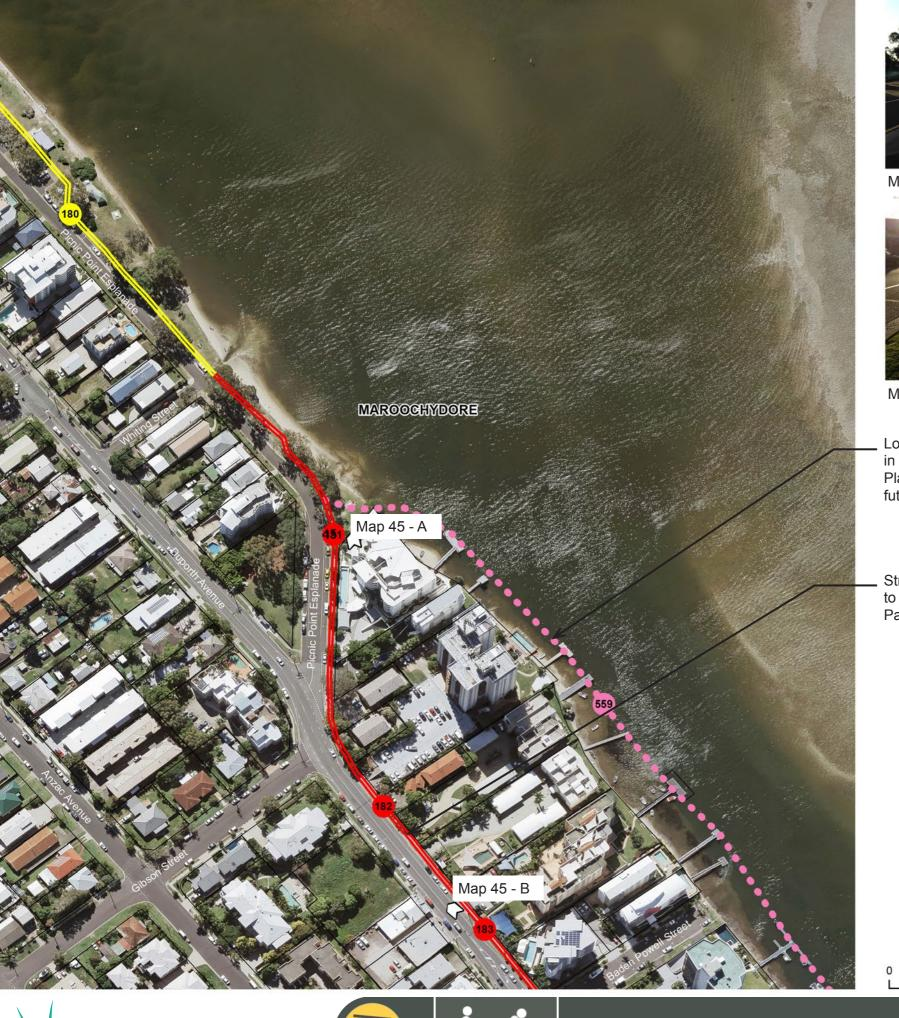
Geotagged Photos













Map 45 - A



Map 45 - B

Long-term planning option as detailed in Maroochy North Shore Local Area Plan. Pathway alignment subject to future investigation.

Streetscape treatment required to reduce safety risks to Coastal Pathway users



Key Plan Coastal Pathway Category

Completed

2.4 - 2.9m, Low Priority

Less than 2.4m, High Priority

Less than 2.4m, Medium Priority

Less than 2.4m, Low Priority

Temporary Link

Missing Links Priority

--- High

. . . . lov

Lo

Long Term Planning Option

Property Boundaries



Geotagged Photos















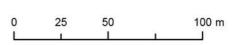
Map 46 - A



Map 46 - B

Long-term planning option as detailed in Maroochy North Shore Local Area Plan. Pathway alignment subject to future investigation.

Streetscape treatment required to reduce safety risks to Coastal Pathway users





Key Plan Coastal Pathway Category

Completed

2.4 - 2.9m, Low Priority

Less than 2.4m, High Priority

Less than 2.4m, Medium Priority

Less than 2.4m, Low Priority Temporary Link

Missing Links Priority

High

Long Term Planning Option

Property Boundaries

Geotagged Photos









Long-term planning option as detailed in Maroochy North Shore Local Area Plan. Pathway alignment subject to future investigation.



Key Plan Coastal Pathway Category

Completed

2.4 - 2.9m, Low Priority

Less than 2.4m, High Priority

Less than 2.4m, Medium Priority

Less than 2.4m, Low Priority Temporary Link

Missing Links Priority

High

Long Term Planning Option

Property Boundaries



















Map 48 - A



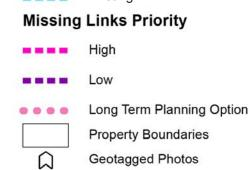
Map 48 - B

Long-term planning option, pathway alignment subject to future investigation.



Key Plan Coastal Pathway Category



















Map 49 - A

Long-term planning option, pathway alignment subject to future investigation.



Key Plan Coastal Pathway Category

Completed

2.4 - 2.9m, Low Priority

Less than 2.4m, High Priority

Less than 2.4m, Medium Priority

Less than 2.4m, Low Priority **Existing Link**

Missing Links Priority

Long Term Planning Option

Property Boundaries

Geotagged Photos













Map 50 - A



Map 50 - B



Completed

2.4 - 2.9m, Low Priority

Less than 2.4m, High Priority

Less than 2.4m, Medium Priority

Less than 2.4m, Low Priority

Temporary Link

Missing Links Priority

Long Term Planning Option **Property Boundaries**

Geotagged Photos



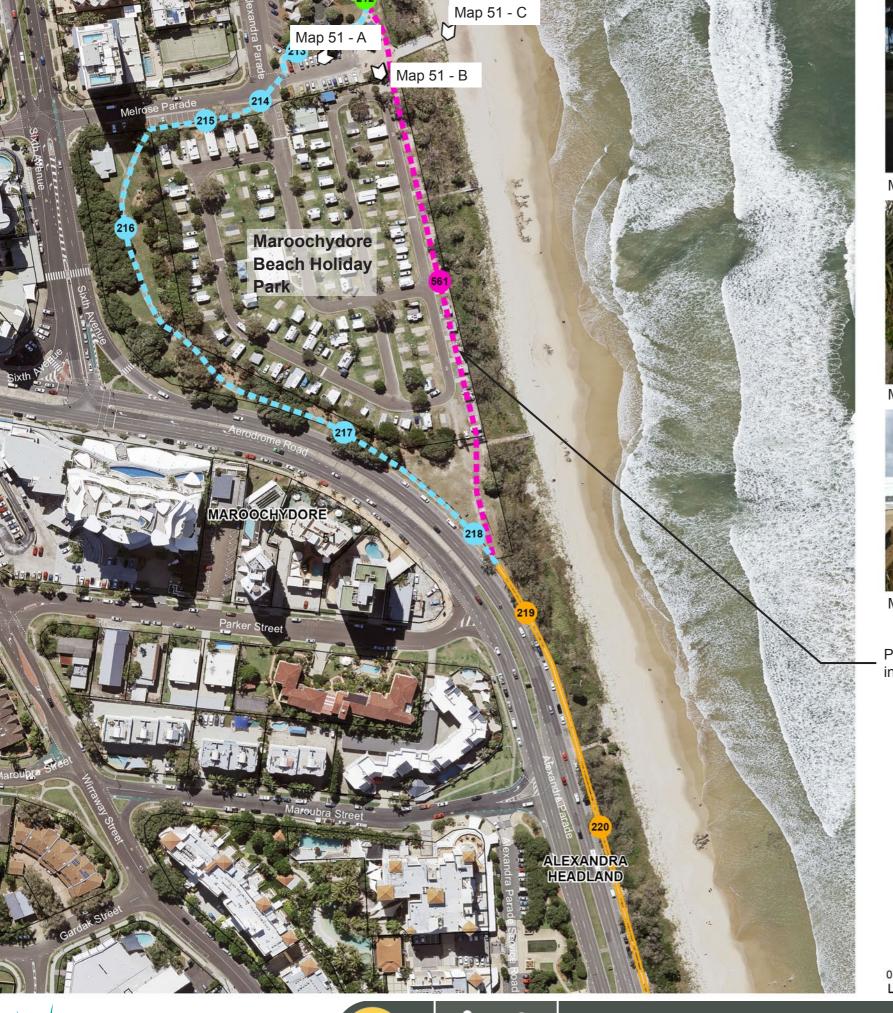






100 m

Conflict points





Map 51 - A



Map 51 - B



Map 51 - C

Pathway alignment subject to future investigation.



Key Plan Coastal Pathway Category

Completed

2.4 - 2.9m, Low Priority

Less than 2.4m, High Priority

Less than 2.4m, Medium Priority

Less than 2.4m, Low Priority

Temporary Link **Missing Links Priority**

Long Term Planning Option

Property Boundaries

Geotagged Photos
















Map 52 - A



Signage required to direct cyclists to rear of Surf Club to reduce user conflicts

Map 52 - B



Coastal Pathway Category

Completed 2.4 - 2.9m, Low Priority Less than 2.4m, High Priority

Less than 2.4m, Medium Priority

Less than 2.4m, Low Priority

Temporary Link **Missing Links Priority**

Long Term Planning Option **Property Boundaries**

Geotagged Photos













Map 53 - A

Signage required to direct cyclists to rear of Surf Club to reduce user conflicts



Key Plan Coastal Pathway Category

Completed

2.4 - 2.9m, Low Priority

Less than 2.4m, High Priority

Less than 2.4m, Medium Priority

Less than 2.4m, Low Priority

Temporary Link

Missing Links Priority

High

Long Term Planning Option **Property Boundaries**

Geotagged Photos









100 m

Map 53