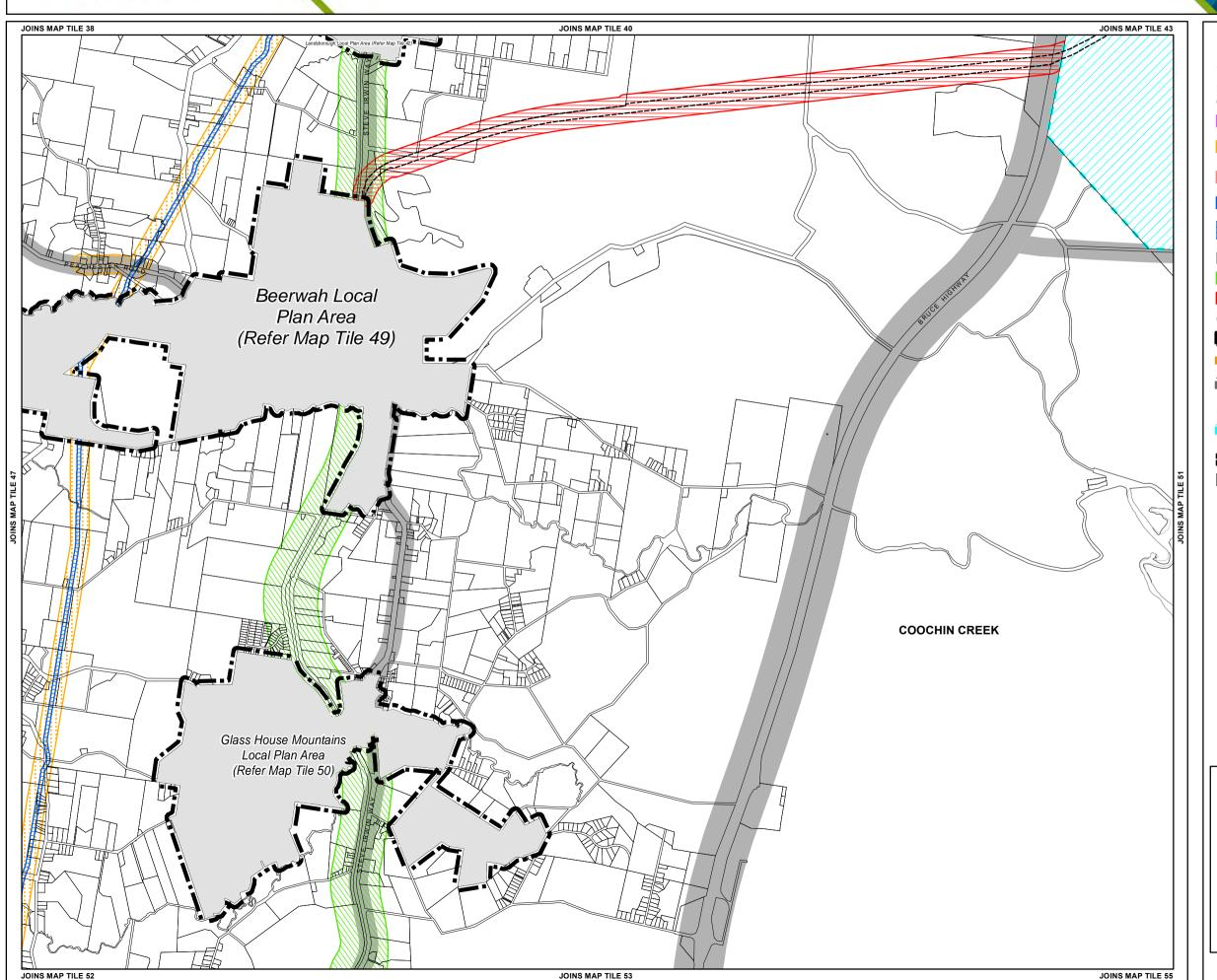


Sunshine Coast Planning Scheme 2014



Regional Infrastructure Overlay Map

Land Subject to Regional Infrastructure

Gas Pipeline Corridor and Buffer

High Voltage Electricity Line and Buffer (Electricity - Distribution)

High Voltage Electricity Line and Buffer (Electricity - Transmission)

Water Supply Pipeline and Buffer

Wastewater Treatment Plant and Buffer

Major Road Corridor and Buffer (Note 1)

Railway Corridor and Buffer

Dedicated Transit Corridor and Buffer

Other Elements

Local Plan Area Boundary

Declared Master Planned Area (see Part 10 - Other Plans)

Land within Development Control Plan 1 - Kawana Waters which is the subject of the Kawana Waters Development Agreement (see Section 1.2 - Planning Scheme Components)

Priority Development Area (subject to the *Economic Development Act 2012*)

Dedicated Public Transport Corridor (CAMCOS)

DCDB 6 March 2019 © State Government

Note — Overlays provide a trigger for consideration of an overlay issue to be verified by further on-site investigations.

Note — In certain circumstances pre-existing development approvals may override


Note 1 : The Major Road Corridor and Buffer layer incorporates designated Transport Noise Corridors for the purposes of the Building Act 1975.

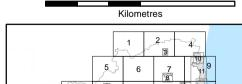
Disclaimer

While every care is taken to ensure the accuracy of this product, neither the Sunshine Coast Regional Council nor the State of Queensland makes any representations or warranties about its accuracy, reliability, completeness or suitability for any particular purpose and disclaims all responsibility and all liability (including without limitation, liability in negligence) for all expenses, losses, damages (including indirect or consequential damage) and costs that may occur as a result of the product being inaccurate or incomplete in any way or for any reason.

© Crown and Council Copyright Reserved 2019

ocentric Datum of Australia 1994 (GDA94)







Overlay Map OVM48K