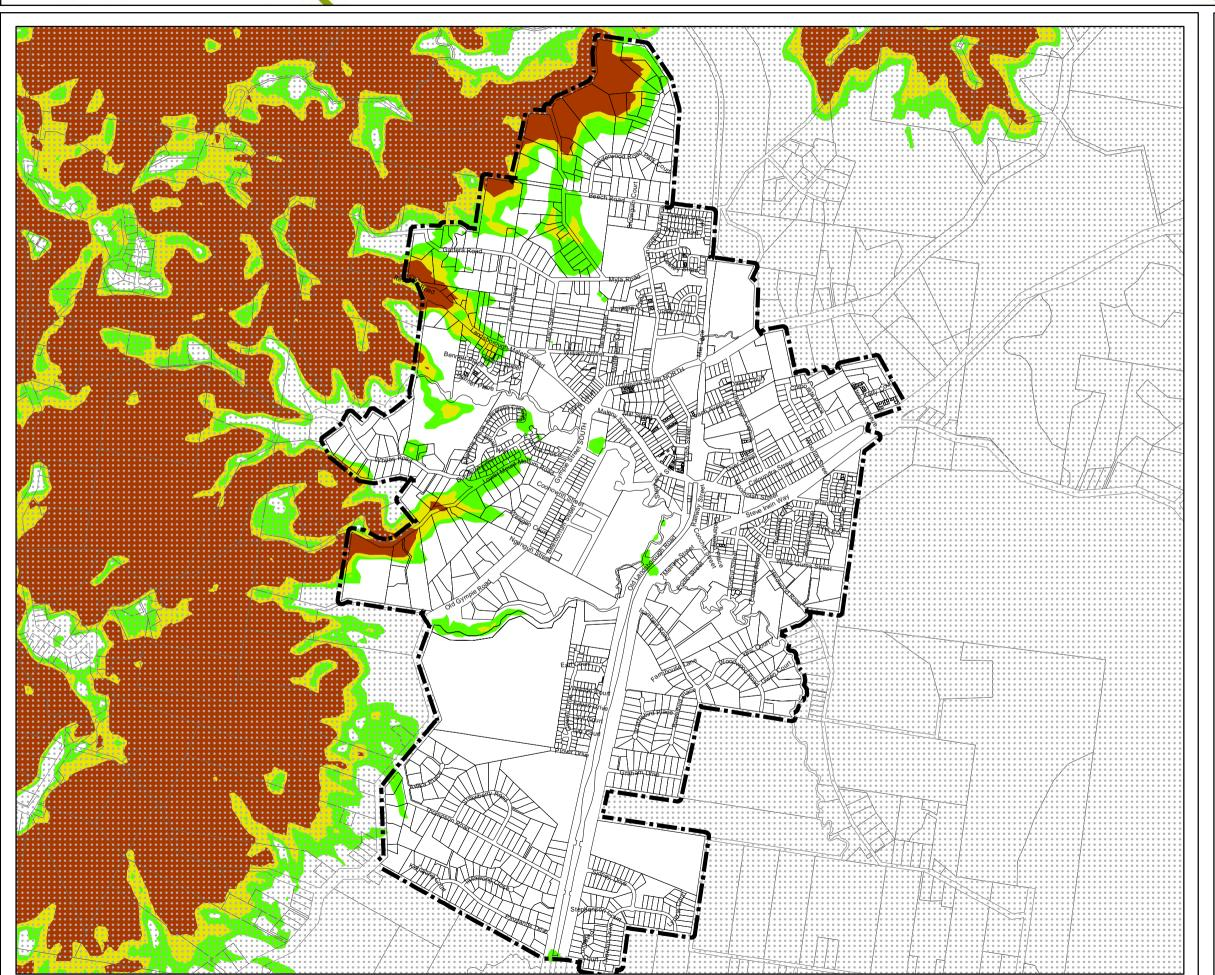



Sunshine Coast Planning Scheme 2014 **Landsborough Local Plan Area**



Landslide Hazard and Steep Land Overlay Map (ii) (Steep Land)



Note — Overlays provide a trigger for consideration of an overlay issue to be verified by further on-site investigations.

Note — In certain circumstances pre-existing development approvals may override the operation of an overlay.

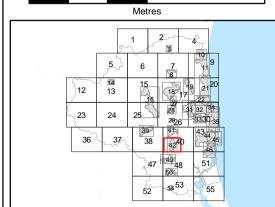
Disclaimer

While every care is taken to ensure the accuracy of this product, neither the Sunshine Coast Regional Council nor the State of Queensland makes any representations or warranties about its accuracy, reliability, completeness or suitability for any particular purpose and disclaims all responsibility and all liability (including without limitation, liability in negligence) for all expenses, losses, damages (including indirect or consequential damage) and costs that may occur as a result of the arradict being inaccurate or incomplete in any way or for any reason.

tric Datum of Australia 2020 (GDA2020)



Approx Scale @ A3 1:21,173



Overlay Map OVM 42J(ii)