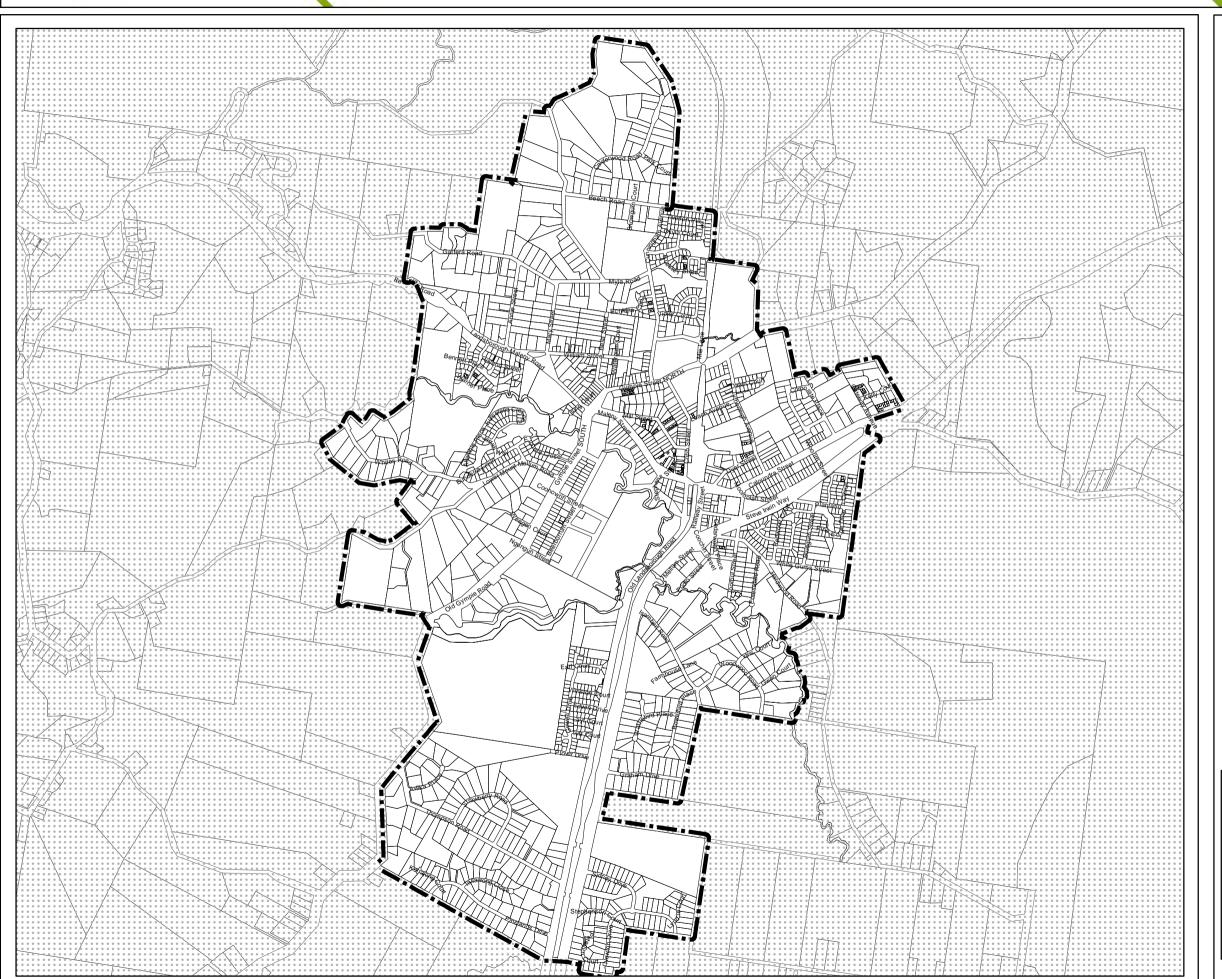


## Sunshine Coast Planning Scheme 2014 **Landsborough Local Plan Area**



## **Extractive Resources** Overlay Map

Land Subject to Extractive Resources Overlay

State Key Resource Area - Resource / Processing

State Key Resource Area - Separation Area

Local Resource / Processing Area

Local Separation Area

Transport Route and Transport Route Separation Area

Local Plan Area Boundary

Declared Master Planned Area

(see Part 10 - Other Plans)

Land within Development Control Plan 1 - Kawana Waters which is the subject of the Kawana Waters Development Agreement (see Section 1.2 - Planning Scheme Components)

Priority Development Area (subject to the *Economic Development Act 2012*)

DCDB 6 April 2022 © State Government

**Note** — In certain circumstances pre-existing development approvals may override the operation of an overlay.

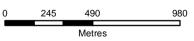
Disclaimer

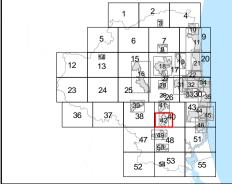
While every care is taken to ensure the accuracy of this product, neither the Sunshine Coast Regional Council nor the State of Queensland makes any representations or warranties about its accuracy, reliability, completeness or suitability for any particular purpose and disclaims all responsibility and all liability (including without limitation, liability in negligence) for all expenses, losses, damages (including indirect or consequential damage) and costs that may occur as a result of the product being inaccurate or incomplete in any way or for any reason.

© Crown and Council Copyright Reserved 2022

ntric Datum of Australia 2020 (GDA2020)

Approx Scale @ A3 1:21,173





Overlay Map OVM42F

Sunshine Coast Planning Scheme 2014