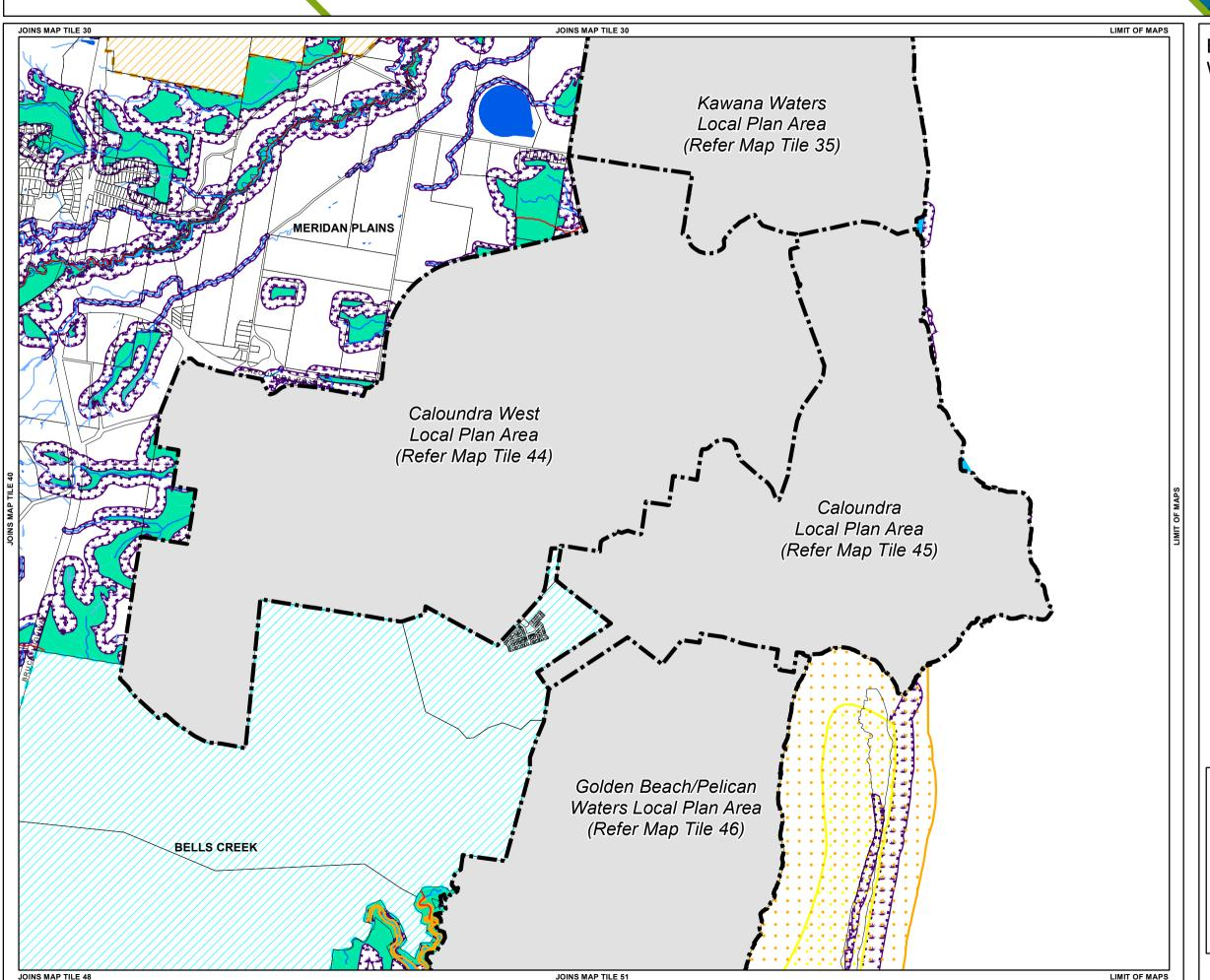


# Sunshine Coast Planning Scheme 2014



## Biodiversity, Waterways and Wetlands Overlay Map (ii)

Land Subject to Biodiversity, Waterways and

Stream Order 1 - 2

Stream Order 3 - 4

Stream Order 5 and above

Natural Waterbodies Constructed Waterbodies

Ramsar Wetlands

### **Declared Fish Habitat Areas**

Declared Fish Habitat Area

Riparian Protection Area

## **Other Elements**

Local Plan Area Boundary

Declared Master Planned Area

(see Part 10 - Other Plans) Land within Development Control Plan 1 - Kawana

Waters which is the subject of the Kawana Waters Development Agreement (see Section 1.2 - Planning Scheme Components)

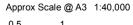
Priority Development Area (subject to the Economic Development Act 2012)

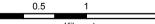
DCDB 28 January 2013 © State Government

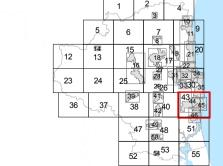
 ${f Note}$  — In certain circumstances pre-existing development approvals may over the operation of an overlay.

Disclaimer

While every care is taken to ensure the accuracy of this product, neither the Sunshine Coast Regional Council nor the State of Queensland makes any representations or warranties about its accuracy, reliability, completeness or suitability for any particular purpose and disclaims all responsibility and all liability (including without limitation, liability in negligence) for all expenses, losses, damages (including indirect or consequential damage) and costs that may occur as a result of the







Overlay Map OVM43C(ii)