1. INTRODUCTION

This Volume of the Planning Scheme contains Structure Plans for areas identified as requiring more detailed guidance in respect to planning and infrastructure outcomes.

Structure Plans provide a largely self contained planning framework for each Structure Plan Area and to the extent provided for in Section 2.6 (Structure Plans) of Volume 1, prevail over the provisions contained in the other volumes of the planning scheme.

2. MAROOCHYDORE PRINCIPAL ACTIVITY CENTRE STRUCTURE PLAN

1

2. Maroochydore Principal Activity Centre Structure Plan

TABLE OF CONTENTS

2.	Mar	oochydore	e Principal Activity Centre Structure Plan	6
	2.1	Prelimina	ıry	6
		2.1.1	Introduction	6
		2.1.2	Purpose of Structure Plan	6
		2.1.3	Master Planned Area	6
		2.1.4	Structure Plan Elements	6
		2.1.5	Relationship to Sustainable Planning Act 2009	7
		2.1.6	Compliance with the Structure Plan	7
		2.1.7	Relationship to State Planning Instruments	8
		2.1.8	Relationship to Maroochy Plan 2000	8
		2.1.9	Planning Scheme Policy for the Maroochydore PAC Structure Plan	9
		2.1.10	Infrastructure Arrangements	9
		2.1.11	Maroochydore PAC Structure Plan Definition of Terms	9
	2.2	Master Pl	anned Area Strategic Framework	12
		2.2.1	Introduction	12
		2.2.2	Master Planned Area Context and Setting	12
		2.2.3	Master Planned Area Strategic Outcomes	12
		2.2.4	Strategic Outcome 1 – Intent for Master Planned Area	13
		2.2.5	Strategic Outcome 2 – Intent for Maroochydore Central Precinct	14
		2.2.6	Strategic Outcome 3 – Intent for Preferred Dominant Land Uses	15
		2.2.6.1	Mixed Use Retail Core Area	15
		2.2.6.2	Commercial Area	15
		2.2.6.3	Mixed Use Area	15
		2.2.6.4	Residential Area	15
		2.2.6.5	Urban Open Space Area	15
		2.2.6.6	Local Government Community Facilities	15
		2.2.6.7	State Government Community Facilities	15
		2.2.7	Strategic Outcome 4 – Land Use Structure	16
		2.2.8	Strategic Outcome 5 – Environment	16
		2.2.9	Strategic Outcome 6 – Economic Development and Principal Activity Centr Function Supported by Appropriate Integrated Transport Planning	
		2.2.10	Strategic Outcome 7 – Community	18
		2.2.11	Strategic Outcome 8 – Character and Identity	19
		2.2.12	Strategic Outcome 9 – Open Space Network	19
		2.2.13	Strategic Outcome 10 – Integrated Transport	20
		2.2.14	Strategic Outcome 11 – Infrastructure	21

2.3	Master Pl	anned Area Master Planning Process	
	2.3.1	Introduction	25
	2.3.2	Master Plans	25
	2.3.3	Master Plan Requirements	25
	2.3.3.1	District Strategy Master Plan	25
	2.3.3.2	Local Development Master Plans	27
	2.3.4	Public Notification of Master Plans	27
	2.3.5	Assessment of Master Plans by the State	27
	2.3.6	Variation to Levels of Assessment in Master Plans	28
	2.3.7	Development Not to Be Carried Out Until Master Plans Have Been Made	
	2.3.8	Development Not to Be Carried Out Until Master Plans Have Been Made	
2.4	Master Pl	anned Area Precincts and Sub-precincts	30
	2.4.1	Introduction	
	2.4.2	Division of Master Planned Area into Precincts and Sub-precincts	
	2.4.3	Tables of Development Assessment	
	2.4.3.1	Tables of Development Assessment Generally	30
	2.4.3.2	Table of Development Assessment for Material Change of Use	33
	2.4.3.3	Tables of Development Assessment for Development Other Than Material Change	of Use 115
2.5	Maroochy	dore Structure Plan Area Code	117
	2.5.1	Introduction	117
	2.5.2	Overall Outcomes for the Whole of the Master Planned Area	118
	2.5.3	Specific Outcomes for the Whole of the Master Planned Area	118
	2.5.4	Overall Outcomes for the State Government Precinct	132
	2.5.5	Overall Outcomes for the Dalton Drive West Precinct	132
	2.5.6	Specific Outcomes for the State Government Precinct and the Dalton Drive West 133	Precinct
	2.5.7	Overall Outcomes for the Dalton Drive South Precinct	136
	2.5.8	Specific Outcomes for the Dalton Drive South Precinct	136
	2.5.9	Overall Outcomes for the Aerodrome Road Precinct	138
	2.5.10	Specific Outcomes for the Aerodrome Road Precinct	138
	2.5.11	Overall Outcomes for the Government Precinct	140
	2.5.12	Specific Outcomes for the Government Precinct	140
	2.5.13	Overall Outcomes for the Ocean Street Precinct	142
	2.5.14	Specific Outcomes for the Ocean Street Precinct	142
	2.5.15	Overall Outcomes for the Maroochydore North Precinct	144
	2.5.16	Specific Outcomes for the Maroochydore North Precinct	144
	2.5.17	Overall Outcomes for the Maroochy Boulevard Precinct	146
	2.5.18	Specific Outcomes for the Maroochydore Boulevard Precinct	146
	2.5.19	Overall Outcomes for the Plaza Parade Precinct	148
	2.5.20	Specific Outcomes for the Plaza Parade Precinct	148
	2.5.21	Overall Outcomes for the Sunshine Plaza Precinct (Master Plan Unit)	150
	2.5.22	Specific Outcomes for the Sunshine Plaza Precinct (Master Plan Unit)	150

2.5.23	Overall Outcomes for the Maroochydore Central Precinct (Master Plan Unit)154
2.5.24	Specific Outcomes for the Maroochydore Central Precinct (Master Plan Unit)154
2.5.25	Overall Outcomes for the Development of Infrastructure and Services
2.5.26	Specific Outcomes for the Development of Infrastructure and Services

4

LIST OF TABLES

Table 2.1.5	Master Planned Area Maps
Table 2.3.2	Master Plans
Table 2.3.3A	District Strategy Master Plan Requirements
Table 2.3.3B	Local Development Master Plan Requirements
Table 2.3.5	Public Notification Requirements
Table 2.3.6A	Development Not to Be Carried Out Until Master Plans Have Been Made
Table 2.3.6B	Impact Assessable Development That May Be Not Be Varied
Table 2.4.2	Master Planned Area Precincts and Sub-precincts
Table 2.5.26	Sequencing of Development and Infrastructure for the Maroochydore Central Precinct (Master Plan Unit)

LIST OF MAPS

Map 5.1	Maroochydore PAC Master Planned Area and Master Plan Units.
Map 5.2	Maroochydore PAC Master Planned Area Land Use Structure
Map 5.3	Maroochydore PAC Master Planned Area Major Infrastructure Elements
Map 5.4	Maroochydore PAC Master Planned Area Precincts and Sub-precincts
Мар 5.5	Maroochydore PAC Master Planned Area Height of Buildings and Structures
Map 5.6	Maroochydore PAC Master Planned Area Active Frontages, Gateways and Activity Nodes
Мар 5.7	Maroochydore PAC Master Planned Area Maroochydore Central Precinct (Master Plan Unit) Sequencing of Development and Infrastructure
Map 5.8	Maroochydore PAC Master Planned Area Road Transport Infrastructure Network
Map 5.9	Maroochydore PAC Master Planned Area Public Transport Infrastructure Network
Map 5.10	Maroochydore PAC Master Planned Area Bicycle and Pedestrian Infrastructure Network
Map 5.11	Maroochydore PAC Master Planned Area Water Supply Infrastructure Network
Map 5.12	Maroochydore PAC Master Planned Area Sewer Infrastructure Network
Map 5.13	Maroochydore PAC Master Planned Area Storm water Infrastructure Network
Map 5.14	Maroochydore PAC Master Planned Area Urban Open Space Infrastructure Network
Map 5.15	Maroochydore PAC Master Planned Area Community Facilities Infrastructure Network
Map 5.16	Maroochydore PAC Master Planned Area Electricity Infrastructure Network
Map 5.17	Maroochydore PAC Master Planned Area Telecommunications Infrastructure Network

LIST OF FIGURES

Figure 5.1 Maroochydore PAC Master Planned Area Public Pedestrian Promenade Location and Design

2. Maroochydore Principal Activity Centre Structure Plan

2.1 Preliminary

2.1.1 Introduction

This part comprises the Maroochydore PAC Structure Plan.

2.1.2 Purpose of Structure Plan

The Maroochydore PAC Structure Plan provides an integrated land use and infrastructure framework for the Master Planned Area and includes a master planning framework for the Master Planned Area.

2.1.3 Master Planned Area

The Master Planned Area for the Maroochydore PAC Structure Plan is identified on Map 5.1 (Maroochydore PAC Master Planned Area and Master Plan Units).

2.1.4 Structure Plan Elements

- (1) The Maroochydore PAC Structure Plan comprises the following elements:-
 - (a) a strategic framework for the Master Planned Area in accordance with Section 141(3)(a) of the *Sustainable Planning Act 2009*;
 - (b) a master planning process for the master plan unit of part of the Master Planned Area being land included in the Maroochydore Central Precinct (Master Plan Unit) as specifically identified on Map 5.1 (Maroochydore PAC Master Planned Area and Master Plan Units) in accordance with Section 141(2)(b)(i) of the Sustainable Planning Act 2009;
 - (c) the category of development (referred to as the level of assessment) and codes for development in the Master Planned Area in accordance with Section 141(2)(c) of the *Sustainable Planning Act 2009*;
 - (d) a Maroochydore Structure Plan Area Code in accordance with Section 141(2)(a) of the *Sustainable Planning Act 2009*.
- (2) The Maroochydore PAC Structure Plan is supported by the following:-
 - (a) *Maroochy Plan 2000*;
 - (b) the *Planning Scheme Policy for the Maroochydore PAC Structure Plan*;
 - (c) infrastructure arrangements which apply to land in the Master Planned Area.
- (3) The structure plan maps specified in **Table 2.1.4** (Master Planned Area Maps) identify in a spatial context the outcomes intended for the Master Planned Area.

Column 1	Column 2
Map Number	Map Title
Map 5.1	Maroochydore PAC Master Planned Area and Master Plan Units
Map 5.2	Maroochydore PAC Master Planned Area Land Use Structure
Map 5.3	Maroochydore PAC Master Planned Area Major Infrastructure Elements
Map 5.4	Maroochydore PAC Master Planned Area Precincts and Sub-precincts
Map 5.5	Maroochydore PAC Master Planned Area Height of Buildings and Structures
Map 5.6	Maroochydore PAC Master Planned Area Active Frontages, Gateways and Activity Nodes
Map 5.7	Maroochydore PAC Master Planned Area Maroochydore Central Precinct (Master Plan Unit) Sequencing of Development and Infrastructure
Map 5.8	Maroochydore PAC Master Planned Area Road Transport Infrastructure Network

Table 2.1.4 Master Planned Area Maps

Column 1	Column 2
Map Number	Map Title
Map 5.9	Maroochydore PAC Master Planned Area Public Transport Infrastructure Network
Map 5.10	Maroochydore PAC Master Planned Area Bicycle and Pedestrian Infrastructure Network
Map 5.11	Maroochydore PAC Master Planned Area Water Supply Infrastructure Network
Map 5.12	Maroochydore PAC Master Planned Area Sewer Infrastructure Network
Map 5.13	Maroochydore PAC Master Planned Area Stormwater Infrastructure Network
Map 5.14	Maroochydore PAC Master Planned Area Urban Open Space Infrastructure Network
Map 5.15	Maroochydore PAC Master Planned Area Community Facilities Infrastructure Network
Map 5.16	Maroochydore PAC Master Planned Area Electricity Infrastructure Network
Map 5.17	Maroochydore PAC Master Planned Area Telecommunications Infrastructure Network

2.1.5 Relationship to *Sustainable Planning Act 2009*

The Maroochydore PAC Structure Plan provides a Structure Plan for a declared Master Planned Area pursuant to Chapter 4, Part 2 of the *Sustainable Planning Act 2009* which specifies the following:-

- (a) a strategic framework, including strategic outcomes for the Master Planned Area that:-
 - (i) are applicable to the assessment of a master plan for a master plan unit; and
 - (ii) applies to assessable development requiring impact assessment in the Master Planned Area;
- (b) requirements for the making of a master plan for a master plan unit which may make variations to the following:-
 - (i) the precincts and sub-precincts within a master plan unit;
 - (ii) the level of assessment for development in a precinct or sub-precinct within a master plan unit;
- (c) a Structure Plan Area Code that:-
 - (i) is applicable to the assessment of a master plan for a master plan unit;
 - (ii) applies to self assessable and compliance assessable development in the Master Planned Area.

2.1.6 Compliance with the Structure Plan

- (1) The following rules apply in determining compliance with the Maroochydore PAC Structure Plan for a master plan:-
 - (a) the master plan does not conflict with the Structure Plan Area Code¹ if it complies with the specific outcomes for the Structure Plan Area Code or the overall outcomes of the Structure Plan Area Code if it does not comply with the specific outcomes;
 - (b) the master plan does not compromise the achievement of the strategic outcomes² for the Master Planned Area if:-
 - (i) it complies with the Structure Plan Area Code; or
 - (ii) it is consistent with the strategic outcomes.
- (2) The following rules apply in determining compliance with the Structure Plan Area Code for self assessable development:-
 - (i) the development must comply with the acceptable solutions in the Structure Plan Area Code and any applicable Master Plan Unit Code;
 - (ii) where the development does not comply with the acceptable solutions the development becomes assessable development.
- (3) The following rules apply in determining compliance with the Structure Plan or a master plan for assessable development requiring code assessment:-
 - (a) the development complies with the Maroochydore PAC Structure Plan or a master plan if it complies with the specific outcomes of the Structure Plan Area Code or applicable Master Plan Unit Code or the overall outcomes of the Structure Plan Area Code or applicable Master Plan Unit Code if it does not comply with the specific outcomes; and
 - (b) development which complies with a master plan complies with the Maroochydore PAC Structure Plan.

7

See Section 181(1)(f) of the Sustainable Planning Act 2009.

See Section 182(1)(e) of the Sustainable Planning Act 2009.

- (4) The following rules apply in determining compliance with the Maroochydore PAC Structure Plan for assessable development requiring impact assessment:-
 - (a) the development complies with the Structure Plan Area Code or a Master Plan Unit Code if it complies with the specific outcomes of the Structure Plan Area Code or applicable Master Plan Unit Code or the overall outcomes of the Structure Plan Area Code or Master Plan Unit Code if it does not comply with the specific outcomes; and
 - (b) the development complies with the strategic outcomes for the Maroochydore PAC Structure Plan if it is consistent with the strategic outcomes of the Maroochydore PAC Structure Plan.

2.1.7 Relationship to State Planning Instruments

- (1) The Minister has identified that the SEQ Regional Plan as it applies to the Master Planned Area is appropriately reflected in the Maroochydore PAC Structure Plan.
- (2) The Minister has identified that the following state planning policies are appropriately reflected in the Maroochydore PAC Structure Plan:-
 - (a) SPP 1/02 Development in the Vicinity of Certain Airports and Aviation Facilities;
 - (b) SPP 2/02 Planning and Managing Development Involving Acid Sulfate Soils;
 - (c) SPP 1/03 Mitigating the Adverse Impacts of Flood, Bushfire and Landslide;
 - (d) SPP 1/07 Housing and Residential Development;
 - (e) SPP 2/10 South East Queensland Koala Conservation;
 - (f) The State Coastal Management Plan Queensland's Coastal Policy.

2.1.8 Relationship to Maroochy Plan 2000

- (1) In addition to this Volume, the following provisions of Maroochy Plan 2000 apply to the Master Planned Area:-
 - (a) Volume 1 (Administration and Assessment Requirements) except for:-
 - (i) the administrative definitions in Section 3.2 (Administrative Definitions) for the terms defined in Section 2.1.4 (Definitions of Terms in Maroochydore PAC Structure Plan);
 - (ii) the assessment tables and related provisions contained in Section 4 (Assessment of Material Change of Use in Precinct Classes), Section 5 (Assessment of Other Forms of Development) and Section 6 (Assessment of Development in Special Management Areas);
 - (iii) Section 7 (Particular Requirements for Places Having Cultural Heritage Significance);
 - (b) Volume 2 (Strategic Plan);
 - (c) Volume 4 (Planning Scheme Codes) other than the following:-
 - (i) Section 2.1.1 (Code for Nature Conservation and Biodiversity);
 - (ii) Section 2.1.4 (Code for Development on Steep or Unstable Land);
 - (iii) Section 2.1.5 (Code for Development in Water Resource Catchment Areas);
 - (iv) Section 2.1.6 (Code for Development in Bushfire Prone Areas);
 - (v) Section 2.1.8 (Code for the Protection of Extractive Resources);
 - (vi) Section 3 (Code for Rural Development and Use);
 - (vii) Section 4.5 (Code for the Development and Use of Caravan and Relocatable Home Parks);
 - (viii) Section 4.8 (Code for Bed and Breakfast Accommodation);
 - (ix) Section 5.1 (Code for Town and Village Centres);
 - (x) Section 5.2 (Code for Local Centres and General Stores);
 - (xi) Section 6.1 (Code for Industries in Urban Areas);
 - (xii) Section 6.3 (Code for Extractive Industry);
 - (xiii) Section 7 (Local Area Codes);
 - (d) the Planning Scheme Policies in the Appendices.
- (2) The provisions of the Maroochydore PAC Structure Plan prevail over the other provisions of *Maroochy Plan 2000* to the extent of any inconsistency.

2.1.9 Planning Scheme Policy for the Maroochydore PAC Structure Plan

A planning scheme policy for the Maroochydore PAC Structure Plan may provide for the following:-

- (a) information that Council may request for a development application in the Master Planned Area;
- (b) guidance about the achievement of outcomes for the Master Planned Area; and
- (c) standards identified in the Maroochydore Structure Plan Area Code.

2.1.10 Infrastructure Arrangements

An infrastructure arrangement is:-

- (a) an infrastructure agreement entered into between the owner of land in the Master Planned Area and the Council which is identified as an infrastructure arrangement for the purposes of this document;
- (b) any other infrastructure funding or delivery measure that may be imposed by or agreed to by the State government or any other public sector entity.

2.1.11 Maroochydore PAC Structure Plan Definition of Terms

In the Maroochydore PAC Structure Plan:-

Affordable housing means housing for which low to moderate income earning households pay no more than 30% of gross household income on rent and no more than 35% for home purchase and that is appropriate to the needs of low-income households in terms of design, location and access to services and facilities.

Affordable living means housing and neighbourhoods that are designed to minimise the cost of living through a range of measures including the following:-

- (a) provision of appropriate employment, community infrastructure and open space;
- (b) provision of high quality public transport and bicycle and pedestrian infrastructure networks;
- (c) design for water and energy efficiency.

Defined flood event means the modelled 1:100 year Average Recurrence Flood level with a provisional allowance based on the projection by the Intergovernmental Panel on Climate Change (IPCC) for the effects of climate change on rainfall intensity and sea level rise as specified in the *Planning Scheme Policy for the Maroochydore PAC Structure Plan*.

Green Star Certified Rating means the rating as that specified by the Green Building Council of Australia.

Height means the total height of a building or other structure measured in metres and storeys from the minimum habitable floor level.

Infrastructure arrangement see Section 2.1.10(1) (Infrastructure Arrangements).

Maroochydore PAC Structure Plan means the Maroochydore Principal Activity Centre Structure Plan.

Minimum habitable floor level means the minimum level of a lot to which the floor level of a habitable room must be built to satisfy the flood immunity requirements as specified in the Maroochydore PAC Structure Plan Area Code.

SEQ Regional Plan means the South East Queensland Regional Plan 2009-2031.

Storey means a space within a building which is situated between one floor level and the floor level next above, including a mezzanine level, or if there is no floor level above, the ceiling or roof above, but not a space containing only the following:-

- (a) a lift shaft, stairway or meter room;
- (b) a lift motor, air conditioning or other mechanical or electrical plant at roof top level.

Master Planned Area see Section 2.1.3 (Master Planned Area).

Substation means infrastructure used for converting, transforming or controlling electricity as per the *Electricity Act 1994*. This term includes the following:-

- (a) land used for a zone substation (33kV/11kV), direct transformation zone substation (110kV/11kV) or bulk supply substation (110kV/33kV) but does not include 11kV to 415V distribution transformers;
- (b) a future substation site bought for future use as an electricity substation.

Universal design means the design of the built environment to be usable by all people without the need for further adaption or specialised design.

Urban Open Space for the purposes of calculating urban open space for the Maroochydore Central Precinct (Master Plan Unit) means all publicly accessible open space:-

- (a) including a parkland, pavement, boardwalk, pathway, cycle way, transit way, median strip, garden, plaza, square, courtyard and waterway;
- (b) but excluding the designated carriageway of a road for vehicle use only.

Map 5.1 Maroochydore PAC Master Planned Area and Master Plan Units

2.2 Master Planned Area Strategic Framework

2.2.1 Introduction

- (1) This section provides a strategic framework for the Master Planned Area.
- (2) The strategic framework seeks to achieve ecological sustainability as defined by the *Sustainable Planning Act 2009* and is the basis of the outcomes specified in the Maroochydore PAC Structure Plan.
- (3) The strategic framework comprises the following for the Master Planned Area:-
 - (a) a context and setting statement;
 - (b) the strategic outcomes.

2.2.2 Master Planned Area Context and Setting

- (1) This section is extrinsic material under section 15 of the *Statutory Instruments Act 1992* and does not form part of the Maroochydore PAC Structure Plan and assists in the interpretation of the Maroochydore PAC Structure Plan.
- (2) The context and setting of the Master Planned Area is as follows:-

Maroochydore is located centrally in the Sunshine Coast sub-region on the banks of the Maroochy River.

The Master Planned Area takes in the central part of Maroochydore including the town centre core and adjoining commercial and mixed use areas.

This part of Maroochydore comprises the Maroochydore Principal Activity Centre and is intended to be comprehensively developed as the regional centre for the Sunshine Coast sub-region.

The Master Planned Area is approximately 205 hectares in area with boundaries generally defined by the following:-

- (a) Maroochydore Road, Duporth Avenue and the Maroochy River in the North;
- (b) Memorial Avenue, Second Avenue, Kingsford Smith Avenue, Fifth Avenue, Aerodrome Road, Parker Street, Second Avenue and the eastern boundary of Horton Park Golf Course in the East;
- (c) the Sunshine Motorway in the south;
- (d) Evans Street, Millwell Road, the eastern portion of the Sunshine Cove development and Maroochy Boulevard in the west.

The Master Planned Area is characterised by gently undulating topography which reflects its location within the coastal plain. Apart from some narrow corridors along waterways, there is little natural vegetation remaining within the Master Planned Area.

The Maroochy River waterfront and Cornmeal Creek provide an attractive waterside setting and are prominent landscape elements. The Cornmeal Creek Promenade takes maximum advantage of this setting and is part of an emerging waterside open space and pedestrian path network that defines the essential character of Maroochydore as an emerging coastal, subtropical city centre. Maud Canal which flows to Cornmeal Creek is an under-utilised and generally overlooked urban drain.

The Master Planned Area is primarily urban in nature and accommodates a range of major retail and commercial facilities. There is also a concentration of civic and administration facilities, particularly in the vicinity of Cornmeal Parade and First Avenue. Intensive residential development is generally concentrated along Duporth Avenue where waterfront views are available.

Horton Park Golf Course is a major undeveloped part of the Master Planned Area and its development has been identified as critical to establishing a more sustainable land use structure and delivering much needed infrastructure to the Master Planned Area.

2.2.3 Master Planned Area Strategic Outcomes

(1) The strategic outcomes for the Master Planned Area comprise the following:-

- (a) intent for Master Planned Area;
- (b) intent for Maroochydore Central Precinct (Master Plan Unit);
- (c) intent for preferred dominant land uses;
- (d) land use structure;
- (e) environment;
- (f) economic development and Principal Activity Centre role and function supported by appropriate integrated transport planning;
- (g) community;
- (h) character and identity;
- (i) open space network;
- (j) integrated transport;
- (k) infrastructure.
- (2) The following structure plan maps spatially represent elements of the desired environmental outcomes for the Master Planned Area:-
 - (a) Map 5.2 (Maroochydore PAC Master Planned Area Land Use Structure);
 - (b) Map 5.3 (Maroochydore PAC Master Planned Area Major Infrastructure Elements).

2.2.4 Strategic Outcome 1 – Intent for Master Planned Area

- (1) The Maroochydore PAC Master Planned Area is developed as the Principal Activity Centre for the Sunshine Coast sub-region. It is characterised by diversity, efficiency, sophistication, ecological sustainability and a unique coastal, subtropical style. It is the green, vibrant hub of Australia's most sustainable sub-region.
- (2) Development in the Master Planned Area provides for the widest range and highest order retail, commercial, residential and community facilities to be accommodated within the Maroochydore Principal Activity Centre in an arrangement that produces mixed land use outcomes, supports public and active transport modes and creates a large number of jobs in a wide array of creative and successful enterprises.
- (3) Development in the Master Planned Area recognises and reinforces the natural attributes of Maroochydore by celebrating its waterfront setting and creating buildings, landscapes and a series of interconnected waterside public spaces that emphasise an outdoor lifestyle and a strong affinity with 'living on the coast'. All aspects of development are designed to prioritise and reinforce these cultural associations as a point of difference and competitive economic advantage. Subtropical architecture and landscaping creates an urban environment that is textured, green, cool and ecologically sustainable.
- (4) Development in the Master Planned Area provides for the establishment of a major community node incorporating cultural and performing arts, learning and public administration facilities in conjunction with civic spaces and public art to create a rich community heart that serves the needs of the communities of Maroochydore and the Sunshine Coast sub-region. This community heart provides a central focus for the Principal Activity Centre and is connected to and easily accessible from all parts of the Master Planned Area via the open space network and an extensive landscaped path system.
- (5) Development in the Master Planned Area provides for the establishment of a greater diversity of in-centre housing, thus increasing the activity and vibrancy of Maroochydore and offering high quality living environments that are close to public transport and everything the Principal Activity Centre has to offer.
- (6) Development in the Master Planned Area provides for the establishment of a highly permeable street network that is convenient, attractive and friendly for pedestrians and that allows for effective vehicle movement and circulation.
- (7) Development in the Master Planned Area provides for the establishment of the dedicated transit corridor (CAMCOS) and for the transit station and interchange (CAMCOS) as major elements of a multi-modal public transport system that provides high quality public transport access to the Principal Activity Centre and connects Maroochydore to the Regional Transit System.
- (8) Development in the Master Planned Area provides for the establishment of strong linkages and connectivity between each of the precincts within the Master Planned Area and in particular, the establishment of a walkable waterfront, public pedestrian promenade and other urban elements that create a connected, permeable Principal Activity Centre.

(9) Development in the Master Planned Area provides for approximately 4,000 additional dwellings to be accommodated in the Master Planned Area.

2.2.5 Strategic Outcome 2 – Intent for Maroochydore Central Precinct (Master Plan Unit)

- (1) The Maroochydore Central Precinct (Master Plan Unit) is developed as the most significant strategic site within the Master Planned Area, providing the critical connections and infrastructure investment necessary to ensure that the Principal Activity Centre can grow sustainably and mature into the future.
- (2) Development in the Maroochydore Central Precinct (Master Plan Unit) provides for all future core retail development and higher order comparison shopping other than that intended for the Sunshine Plaza Precinct (Master Plan Unit).
- (3) Development in the Maroochydore Central Precinct (Master Plan Unit) occurs in accordance with the master planning framework and provides for the progressive development of the whole of the precinct and its seamless integration with surrounding parts of the Master Planned Area.
- (4) Development in the Maroochydore Central Precinct (Master Plan Unit) provides for the creation of a well defined and articulated city centre development, focussed on the new transit station and interchange (CAMCOS) and incorporating civic uses, large areas of open space and the highest concentration of future retail development and commercial activity within the Principal Activity Centre.
- (5) Development in the Maroochydore Central Precinct (Master Plan Unit) provides for the Mixed Use Retail Core Area to be established as a new focal point for retail development and commercial activity, strengthening and diversifying the existing town centre core area and providing a multi-faceted and rich urban environment.
- (6) Development provides for the Mixed Use Retail Core Area in the Maroochydore Central Precinct (Master Plan Unit) to:-
 - (a) be fully integrated with the Mixed Use Retail Core Area of the Sunshine Plaza Precinct (Master Plan Unit);
 - (b) be integrated with the transit station and interchange (CAMCOS);
 - (c) incorporate an open and permeable built environment that facilitates convenient movement of people through the precinct to other parts of the Principal Activity Centre; and
 - (d) have strong visual connections to the new Regional Arts and Cultural Centre and adjoining open space and waterside areas.
- (7) Development in the Maroochydore Central Precinct (Master Plan Unit) provides for the establishment of a substantial amount of medium density residential accommodation, supporting the viability and vitality of the Principal Activity Centre and optimising access to community services and public transport. Residential uses are generally accommodated within mixed use buildings and offer a range of housing choices that address changing demographic trends, facilitate social diversity and provide opportunities for affordable living.
- (8) Development in the Maroochydore Central Precinct (Master Plan Unit) provides for the precinct to be established as a world class transit oriented development that also provides a benchmark for ecological sustainability and reflects the coastal, subtropical character of the sub-region through local interpretations of subtropical architecture and landscape design.
- (9) Development in the Maroochydore Central Precinct (Master Plan Unit) provides for at least 40% of the precinct (including waterway areas) to be set aside as public open space in a configuration that further extends and links Maroochydore's extensive waterside open space network and provides a visual focus for the development and a retreat from the more intensive elements of the urban landscape. This parkland area is the defining element of the Maroochydore Central Precinct (Master Plan Unit), contributing greatly to a design emphasis on outdoor activity, recreation and liveability.
- (10) Development in the Maroochydore Central Precinct (Master Plan Unit) provides for a high level of pedestrian connectivity to Plaza Parade, Sunshine Plaza and the new transit station and interchange (CAMCOS) and provides for the establishment of an expansive public pedestrian promenade along Cornmeal Creek and Maud Canal linking these key areas and nodes.
- (11) Development in the Maroochydore Central Precinct (Master Plan Unit) provides for the establishment of the infrastructure planned for the precinct and recognises the critical link between infrastructure provision in the Maroochydore Central Precinct (Master Plan Unit) and the future sustainable development of the Maroochydore Principal Activity Centre. Development that does not appropriately recognise the role of Maroochydore Central

Precinct (Master Plan Unit) either in terms of the nature of the development proposed or the infrastructure proposed to be provided is the antithesis of what is intended for the Maroochydore Central Precinct (Master Plan Unit).

(12) Development in the Maroochydore Central Precinct (Master Plan Unit) complies with the development entitlements specified for the precinct.

2.2.6 Strategic Outcome 3 – Intent for Preferred Dominant Land Uses

2.2.6.1 Mixed Use Retail Core Area Intent

Development in the Master Planned Area provides for the Mixed Use Retail Core Area to be developed as a mixed use retail core which is focussed on the town centre heart and contains the highest order retail uses in the Master Planned Area in conjunction with a range of commercial uses and a significant quantity of residential dwellings located above lower level retail and commercial uses. The Mixed Use Retail Core Area is intended to be the most concentrated urban setting in the Master Planned Area and is to provide the greatest range and diversity of uses. The Mixed Use Retail Core Area is to incorporate street fronting main street layouts and utilise urban open spaces and the transit station and interchange (CAMCOS) as structural elements. The Mixed Use Retail Core Area is to be developed to ensure a seamless integration between the Sunshine Plaza Precinct (Master Plan Unit) and the Retail Sub-precinct of the Maroochydore Central Precinct (Master Plan Unit).

2.2.6.2 Commercial Area Intent

Development in the Master Planned Area provides for the Commercial Area to be developed predominantly for a range of medium to high intensity commercial, educational and government uses in buildings that contain either no or only a relatively small proportion of residential uses and only limited retail uses.

2.2.6.3 Mixed Use Area Intent

Development in the Master Planned Area provides for the Mixed Use Area to be developed with a mix of, residential, commercial, entertainment and limited retail uses in a range of configurations where the relative intensity of development, height of the built form and mix of uses reflects the preferred character of the area.

2.2.6.4 Residential Area Intent

Development in the Master Planned Area provides for the Residential Area to be developed for medium intensity residential uses including residential care facilities, short term accommodation and multiple dwelling units in various configurations. The Residential Area is intended to accommodate only a very limited range of small scale retail, commercial and community uses that meet the convenience needs of the population within the Residential Area.

2.2.6.5 Urban Open Space Area Intent

Development in the Master Planned Area provides for the Urban Open Space Area to be developed for a range of public park infrastructure required to service the Maroochydore community in the Master Planned Area and the broader community of the sub-region. The Urban Open Space Area includes land designated for a civic plaza, transit plaza, public amphitheatre, district recreation park, local recreation park, the Cornmeal Creek Plaza, Sunshine Gardens and other urban open spaces as referred to in the Maroochydore PAC Structure Plan.

2.2.6.6 Local Government Community Facilities Intent

Development in the Master Planned Area provides for local government community facilities to be developed to service the needs of the Maroochydore community in the Master Planned Area and the broader community of the sub-region. The Local Government Community Facilities Area includes land for a proposed regional library, local community centre, meeting spaces and administration space as well as land for a proposed regional arts centre. The local government Community Facilities Area also includes land used for some already existing local government community facilities. It is intended that the Local Government Community Facilities Area be reserved and developed for their intended purpose.

2.2.6.7 State Government Community Facilities Intent

Development in the Master Planned Area provides for State government community facilities to be developed to service the needs of the Maroochydore community in the Master Planned Area and the broader community of the sub-region. The State Government Community Facilities Area includes land for already existing public schools and for the proposed regional health facility. It is intended that State Government Community Facilities be reserved and developed for their intended purpose.

2.2.7 Strategic Outcome 4 – Land Use Structure

- (1) Development in the Master Planned Area facilitates the following:-
 - (a) a world class, sustainable, transit oriented centre, incorporating a range of land uses including retail, other commercial activities, residential, community facilities and open space, all within a mixed-use environment;
 - (b) a compact and permeable town centre heart created in the Maroochydore Central Precinct (Master Plan Unit), based on the transit station and interchange (CAMCOS), a pedestrian dominated main street and the civic plaza, regional arts centre and other community facilities and the urban open space infrastructure network centred on Maud Canal;
 - (c) a core of high intensity residential and commercial uses within a walkable distance of community facilities and the transit station and interchange (CAMCOS);
 - (d) a movement network which creates a high degree of accessibility and permeability, and which prioritises pedestrians, cyclists and public transport;
 - (e) an extensive and integrated network of urban open space infrastructure, community facilities infrastructure and other public spaces.
- (2) Development in the Master Planned Area complies with the land use structure identified conceptually for the Maroochydore Central Precinct (Master Plan Unit) and specifically outside of the Maroochydore Central Precinct (Master Plan Unit) on Map 5.2 (Maroochydore PAC Master Planned Area Land Use Structure) that incorporates the following:-
 - (a) the Mixed Use Retail Core Area;
 - (b) the Commercial Area;
 - (c) the Mixed Use Area;
 - (d) the Residential Area;
 - (e) the Urban Open Space Area;
 - (f) Local Government Community Facilities;
 - (g) State Government Community Facilities.
- (3) Development in the Master Planned Area:-
 - (a) is limited to the capacity of existing and planned infrastructure networks as identified conceptually and in part only on Map 5.3 (Maroochydore PAC Master Planned Area Major Infrastructure Elements);
 - (b) provides for and otherwise does not compromise the existing and planned infrastructure networks as identified conceptually and in part only on Map 5.3 (Maroochydore PAC Master Planned Area Infrastructure Elements); and
 - (c) occurs in a sequenced and orderly manner that provides for the most efficient and effective provision of this infrastructure in the public interest.

2.2.8 Strategic Outcome 5 – Environment

- (1) Development in the Master Planned Area minimises its ecological footprint and reflects the principles of ecologically sustainable development, including the following:-
 - (a) minimisation of energy consumption;
 - (b) maximisation of opportunities for renewable energy use;
 - (c) minimisation of water consumption through reuse, use of alternative sources and demand reduction measures;
 - (d) protection of water quality;
 - (e) landscaping to minimise heat sink impacts.
- (2) Development in the Master Planned Area minimises the impacts on biodiversity values having regard to the following:-
 - (a) the nature of the specific biodiversity values of the site and adjacent land, protected marine plants, wetlands and waterways;
 - (b) the intent for the Master Planned Area to be comprehensively developed as a Principal Activity Centre.

- (3) Development in the Master Planned Area provides a built form and open spaces that are designed to optimise the subtropical climate and coastal location.
- (4) Development in the Master Planned Area provides a built form and infrastructure networks that are designed to enhance water quality and riparian health.
- (5) Development in the Master Planned Area enhances environmental values through well planned urban open space that also assists in the management of flood and storm surge risk and increasing community resilience to climate change.
- (6) Development in the Master Planned Area is characterised by a 'green feel' and provides for the use of mature native trees and landscaping.
- (7) Development in the Master Planned Area supports the integration of land uses with major transport facilities and provides for a high level of pedestrian and cyclist accessibility, comfort and safety.

2.2.9 Strategic Outcome 6 – Economic Development and Principal Activity Centre Role and Function Supported by Appropriate Integrated Transport Planning

- (1) The Master Planned Area accommodates the highest order and widest range of commercial uses and is the major contributor to the economic self-containment of the Sunshine Coast sub-region, provided that priority is always accorded to the appropriate planning and delivery of efficient and safe integrated transport networks.
- (2) The Master Planned Area provides a diversified, viable and positive commercial environment in which opportunities are maximised for a range of employment and business investment, particularly in innovative, knowledge based businesses, including lifestyle, education and health sectors.
- (3) The Master Planned Area accommodates a significant resident population and is connected to high quality, fast and frequent public transport services from all major residential areas and centres throughout the Sunshine Coast subregion that provides easy access to a wide employee and customer base that supports economic activity in the Master Planned Area.
- (4) Development in the Master Planned Area, other than in the Aerodrome Road Precinct, Maroochy Boulevard Precinct and Dalton Drive West Precinct, does not comprise showrooms so that it does not delay or compromise the following:-
 - (a) the capacity of the existing and planned road transport infrastructure networks in the Master Planned Area;
 - (b) the employment potential of the Master Planned Area;
 - (c) the intended urban design outcomes for the Master Planned Area;
 - (d) the principle of a transit oriented community through pedestrian and cycle paths and public transport;
 - (e) the development of showrooms in other areas intended for this use by *Maroochy Plan 2000* outside of the Master Planned Area.
- (5) Development for retail uses in the Master Planned Area, in particular the Sunshine Plaza Precinct (Master Plan Unit), Dalton Drive West Precinct, Ocean Street Precinct and Maroochy Boulevard Precinct does not delay or compromise the following:-
 - (a) the development of the Retail Sub-precinct of the Maroochydore Central Precinct (Master Plan Unit) which is intended to accommodate the highest concentration of future gross floor area for retail uses in the retail core of the Master Planned Area;
 - (b) the capacity of existing and planned infrastructure networks in the Master Planned Area and in particular, the Maroochydore Central Precinct (Master Plan Unit);
 - (c) the achievement of transit oriented development in the Master Planned Area and in particular, the Maroochydore Central Precinct (Master Plan Unit);
 - (d) the provision of the planned integrated transport infrastructure networks, in particular, the dedicated transit corridor (CAMCOS), a pedestrian dominated Main Street, a north-south link and east-west links in the Maroochydore Central Precinct (Master Plan Unit) to provide for the planned function of the Maroochydore Principal Activity Centre;
 - (e) the provision of planned urban open space and community facility infrastructure networks, in particular the central parkland, the civic plaza, district recreation park, local recreation park, public amphitheatre, regional

arts and exhibition centre, other local community facilities infrastructure and a transit plaza in the Maroochydore Central Precinct (Master Plan Unit) to provide for the future development of the Maroochydore Principal Activity Centre;

- (f) the achievement of other intended regional outcomes for the Maroochydore Principal Activity Centre as envisaged in the SEQ Regional Plan.
- (6) Development in the Master Planned Area for a full line supermarket, discount department store and similar higher order retail use is limited to the Sunshine Plaza Precinct (Master Plan Unit) and the Retail Core Sub-precinct of the Maroochydore Central Precinct (Master Plan Unit) so as not to delay or compromise the following:-
 - (a) the development of the retail core of the Maroochydore Principal Activity Centre;
 - (b) the capacity of the existing and planned infrastructure networks in the Master Planned Area, in particular the road transport infrastructure network;
 - (c) the achievement of transit oriented development in the Master Planned Area and in particular the Maroochydore Central Precinct (Master Plan Unit).
- (7) Development in the Retail Core Sub-precinct of the Maroochydore Central Precinct (Master Plan Unit) does not delay or compromise the following:-
 - (a) the capacity of the existing and planned infrastructure networks in the Master Planned Area and in particular the Maroochydore Central Precinct (Master Plan Unit);
 - (b) the distribution of smaller scale retail uses within other sub-precincts of the Maroochydore Central Precinct (Master Plan Unit).
- (8) Development in the Master Planned Area:-
 - (a) provides a benefit to and satisfies both a community and an economic need;
 - (b) remedies any negative impacts arising from services or facilities associated with an existing or planned development in the Master Planned Area being put in jeopardy due to an adverse physical or financial impact; and
 - (c) improves traffic and transport circulation and capacity within the Master Planned Area.

2.2.10 Strategic Outcome 7 – Community

- (1) The Master Planned Area accommodates significant community facilities including regional and local level health, education, cultural and entertainment facilities together with other community support services which enrich community life. These community facilities exhibit exemplar public building design featuring state of the art form and detailing and innovative use of materials. These community facilities are integrated with the bicycle and pedestrian infrastructure network, the public transport infrastructure network and the urban open space infrastructure network and are prominent and highly accessible features of the Principal Activity Centre.
- (2) The Master Planned Area is based on an urban open space infrastructure network which is integrated with the built environment and designed to provide opportunities for a range of recreation facilities and community activities including a civic plaza, a transit plaza, public amphitheatre, district and local recreation parks, Cornmeal Creek Plaza and Sunshine Gardens.
- (3) The Master Planned Area specifically includes provision for a cultural entertainment area to include a regional arts centre, regional library, public amphitheatre, meeting and gathering spaces which are designed to enliven, enrich and celebrate the sub-region's cultural diversity.
- (4) Development in the Master Planned Area for mixed-use buildings provides for the co-location of housing with commercial uses providing employment and services to contribute to the vibrancy of the Maroochydore Principal Activity Centre.
- (5) Development in the Master Planned Area provides for a range of medium and higher intensity residential uses centred in and around the core of the Master Planned Area which are universally designed, diverse in size and include a component of affordable living.
- (6) Development in the Master Planned Area provides a high level of amenity for residential uses through careful building design and relationship to open space, in particular the urban open space infrastructure network, whilst

recognising the vibrant inner-urban environment and high level of accessibility to infrastructure and services afforded by the Maroochydore Principal Activity Centre.

2.2.11 Strategic Outcome 8 – Character and Identity

- (1) The Structure Plan provides for an expanded Maroochydore Centre, reconfiguring existing inward focusing shopping centre facilities to be part of a larger integrated Principal Regional Activity Centre.
- (2) Development in the Master Planned Area provides for a built form and open space, in particular the urban open space and community facilities infrastructure networks, which optimise the unique subtropical, coastal and waterfront qualities of the Maroochydore Principal Activity Centre.
- (3) Development in the Master Planned Area provides for the creation of an identifiable heart, which reflects a sense of place and a high quality, active, pedestrian-focussed and safe street environment and public realm.
- (4) Development in the Master Planned Area incorporates a diverse and varied built form which:-
 - (a) reinforces the character and identity of Maroochydore as the Principal Activity Centre for the Sunshine Coast; and
 - (b) ensures appropriate transitioning of built form to areas adjoining the Master Planned Area.
- (5) Development in the Master Planned Area provides for buildings to be of a height and scale sufficient to accommodate the range and extent of functions required for the Maroochydore Principal Activity Centre, whilst maintaining a human scale, appropriately framing and activating streets and open spaces and minimising overshadowing.
- (6) Development in the Master Planned Area provides for the use of the ground storey of a building to be adapted over time.
- (7) Development in the Master Planned Area promotes permeability and is supported by an interconnected system of active, accessible and usable public spaces with high quality, consistent mature and canopied streetscaping and landscaping.
- (8) Development in the Master Planned Area provides for high quality pedestrian and cycle movement which is integrated with the public transport infrastructure network, urban open space infrastructure network and community facilities infrastructure network.

2.2.12 Strategic Outcome 9 – Open Space Network

- (1) Development in the Master Planned Area provides for an integrated urban open space infrastructure network which:-
 - (a) consists of a network of land in public ownership including recreational facilities, waterways, public spaces and bicycle and pedestrian components of the road transport infrastructure network;
 - (b) provides for the recreational and social needs of residents and the workforce in the Master Planned Area as well as providing for the recreational and social needs of residents of the Sunshine Coast sub-region;
 - (c) provides for the primary component of the bicycle and pedestrian infrastructure network in the Maroochydore Central Precinct (Master Plan Unit);
 - (d) radiates from the Urban Open Space Area of the Maroochydore Central Precinct (Master Plan Unit) and facilitates the integration of the whole of the Master Planned Area;
 - (e) connects with the bicycle and pedestrian infrastructure network and urban open space infrastructure network external to the Master Planned Area;
 - (f) adjoins and interconnects public lands and community facilities;
 - (g) is in close proximity of uses such as cafes, restaurants and retail uses that activate and improve safety in the open space infrastructure network;
 - (h) performs flood mitigation and stormwater management functions that minimise risk from natural hazards;
 - (i) provides a centrepiece for the Master Planned Area which defines its landscape character; and
 - (j) enhances environmental values including riparian health and water quality.

- (2) Development in the Master Planned Area provides for the urban open space infrastructure network specifically identified on Map 5.3 (Maroochydore PAC Master Planned Area Major Infrastructure Elements) that incorporates the following:-
 - (a) a large expanse of central parkland focused on Maud Canal in the Urban Open Space Area of the Maroochydore Central Precinct (Master Plan Unit) including waterway area which represents approximately 40% of the Maroochydore Central Precinct (Master Plan Unit) and provides for a wide range of formal and informal active and passive recreational facilities and gathering spaces;
 - (b) a public pedestrian promenade in public ownership along Cornmeal Creek and Maud Canal linking Sunshine Plaza to the new transit station and interchange;
 - (c) a walkable waterfront in public ownership comprising a continuous high quality bicycle and pedestrian movement corridor along the Cotton Tree foreshore, Cornmeal Creek and Maud Canal;
 - (d) the Dalton Lakes Drainage Reserve which functions as a water management area and buffer to the Sunshine Motorway and Maroochy Boulevard;
 - (e) a range of civic facilities, plazas and other public and semi-public spaces.

2.2.13 Strategic Outcome 10 – Integrated Transport

- (1) Development in the Master Planned Area provides for an integrated transport infrastructure network which:-
 - (a) accommodates in order of priority, the following:-
 - (i) pedestrians;
 - (ii) cyclists;
 - (iii) public transport;
 - (iv) freight and service vehicles;
 - (iv) private motor vehicles;
 - (b) comprises an efficient road transport infrastructure network which provides for public transport and bicycle and pedestrian movements to be accommodated on streets that are also attractive, landscaped boulevards;
 - (c) enhances the role of the Maroochydore Principal Activity Centre as the principal hub for public transport infrastructure and services within the Sunshine Coast sub-region;
 - (d) integrates with land uses and facilitates transit oriented development in the Master Planned Area;
 - (e) provides for public parking facilities in consolidated locations that are accessible but do not dominate or detract from the streetscape;
 - (f) avoids traffic and overflow parking being introduced into residential areas surrounding the Master Planned Area; and
 - (g) provides for parking to be managed with the supply of parking facilities aligned with land use and transport options.
- (2) Development in the Master Planned Area provides for the integrated transport infrastructure network identified conceptually and in part only on Map 5.3 (Maroochydore PAC Master Planned Area Major Infrastructure Elements) that incorporates the following:-
 - (a) a bicycle and pedestrian infrastructure network comprising the following:-
 - (i) the Cornmeal Creek corridor including the public pedestrian promenade;
 - (ii) the Maud Canal corridor including the public pedestrian promenade;
 - (iii) connections to the district and shire-wide bicycle and pedestrian routes;
 - (iv) local bicycle and pedestrian paths on all streets;
 - bicycle and pedestrian crossings of major roads and waterways to ensure a safe and continuous movement network;
 - (vi) quality pedestrian and cyclist access to bus stops, public transport stations and streets within the walking and cycling catchments;
 - (vii) end of trip facilities to be provided at major public transport locations and as part of new and refurbished developments;
 - (b) a public transport infrastructure network and services comprising the following:-
 - (i) the dedicated transit corridor (CAMCOS);

- (ii) a transit station and interchange (CAMCOS) that is centrally located in the Mixed Use Retail Core Area of the Maroochydore Central Precinct (Master Plan Unit);
- (iii) regional public transport including a transit interchange on Horton Parade prior to the establishment of the primary central transit station and interchange (CAMCOS);
- (iv) public transport routes servicing areas internal and external to the Master Planned Area and including provision for local people movers, local buses and feeder services;
- (v) frequent connections of services to other centres in the Sunshine Coast sub-region;
- (c) road transport infrastructure comprising the following:-
 - (i) a pedestrian dominated main street extending from Maroochy Boulevard to Aerodrome Road through the Mixed Use Retail Core Area of the Maroochydore Central Precinct (Master Plan Unit);
 - a major east-west road and public transport link in the northern part of the Maroochydore Central Precinct (Master Plan Unit) from Plaza Parade through to Maud Street connecting the Main Street and the major north-south road;
 - (iii) an east-west road link connecting Maroochy Boulevard with the main street and the major northsouth road through the Maroochydore Central Precinct (Master Plan Unit);
 - (iv) a new road that extends Southern Drive to connect Amaroo Court with Maroochydore Road and an extension of Primary School Court and Pikki Street to link Southern Drive and Evans Street;
 - a road connection across Maroochy Boulevard mid-way between the Dalton Drive extension and Plaza Parade to provide a direct linkage between the Maroochydore Central Precinct (Master Plan Unit) and Sunshine Cove;
 - (vi) major public parking facilities particularly additional public parking facilities in the Maroochydore Central Precinct (Master Plan Unit).

2.2.14 Strategic Outcome 11 – Infrastructure

- (1) Development in the Master Planned Area provides for other infrastructure networks identified conceptually and in part only on Map 5.3 (Maroochydore PAC Master Planned Area Major Infrastructure Elements) that incorporate the following:-
 - (a) community facilities infrastructure;
 - (b) urban open space infrastructure;
 - (c) electricity and telecommunications infrastructure;
 - (d) integrated urban water cycle management infrastructure.
- (2) Development in the Master Planned Area provides for community facilities infrastructure which comprises the following:-
 - (a) land for a proposed regional arts centre in the Maroochydore Central Precinct (Master Plan Unit);
 - (b) land for a proposed regional library, local community centre, meeting spaces and administration space in the Maroochydore Central Precinct (Master Plan Unit);
 - (c) other community infrastructure and services that meet the needs of the residents of the Master Planned Area and the Sunshine Coast sub-region.
- (3) Development in the Master Planned Area provides for urban open space infrastructure which comprises the following:-
 - (a) land for a civic plaza co-located with the community facilities infrastructure in the Maroochydore Central Precinct (Master Plan Unit);
 - (b) land for a transit plaza co-located with the transit station and interchange (CAMCOS) and inter-linked with the civic plaza in the Maroochydore Central Precinct (Master Plan Unit);
 - (c) land for a public amphitheatre located in the northern part of the Urban Open Space Area of the Maroochydore Central Precinct (Master Plan Unit);
 - (d) land for a local recreation park located in the central part of the Urban Open Space Area of the Maroochydore Central Precinct (Master Plan Unit);

- (e) land for a district recreation park located in the southern part of the Urban Open Space Area of the Maroochydore Central Precinct (Master Plan Unit);
- (f) other infrastructure and services in the Urban Open Space Area of the Maroochydore Central Precinct (Master Plan Unit) to provide for a range of active and passive informal recreation activities and community gathering spaces.
- (4) Development in the Master Planned Area provides for the establishment of a world class telecommunications infrastructure network.
- (5) Development in the Master Planned Area provides for electricity infrastructure and integrated urban water cycle management infrastructure comprising water supply infrastructure, sewerage infrastructure and stormwater infrastructure that enables the sustainable and innovative management of waste, water, energy and other natural resources.
- (6) Development in the Master Planned Area provides for infrastructure and services which are designed and constructed as follows:-
 - (a) to comply with and not otherwise compromise the planned infrastructure networks and hierarchies;
 - (b) to be co-located, where reasonably practicable, with other infrastructure networks;
 - (c) to minimise the overall life cycle costs of the infrastructure and the network;
 - (d) to achieve a high level of environmental performance;
 - (e) to be provided ahead of or in conjunction with the early stages of development.

Map 5.2 Maroochydore PAC Master Planned Area Land Use Structure

Map 5.3 Maroochydore PAC Master Planned Area Major Infrastructure Elements

2.3 Master Planned Area Master Planning Process

2.3.1 Introduction

This section specifies the following:-

- (a) the master plans to be made in respect to the Maroochydore Central Precinct (Master Plan Unit) and the Sunshine Plaza Precinct (Master Plan Unit) in accordance with Section 141(2)(b)(i) of the Sustainable *Planning Act 2009*;
- (b) the requirements, including the requirements for public notification of particular master plans in accordance with Section 141(2)(b)(ii) and (iv) of the *Sustainable Planning Act 2009*;
- (c) the variations to the levels of assessment for development in precincts and sub-precincts which may be made by a master plan in accordance with Section 141(3)(b) of the *Sustainable Planning Act 2009*;
- (d) the development that cannot be carried out until master plans have been made in accordance with Section 141(3)(c) of the *Sustainable Planning Act 2009*;
- (e) the circumstances under which a development application for a preliminary approval to which Section 242 of the *Sustainable Planning Act 2009* applies can be made for development in the Master Planned Area in accordance with Sections 134(1)(b) and 141(3)(d) of the *Sustainable Planning Act 2009*.

2.3.2 Master Plans

- (1) Chapter 4, Part 3 of the Sustainable Planning Act 2009 applies to the following:-
 - (a) Sunshine Plaza Precinct (Master Plan Unit);
 - (b) Maroochydore Central Precinct (Master Plan Unit).
- (2) A master plan specified in column 1 of Table 2.3.2 (Master Plans) is required to be made for all or part of the master plan units specified in column 2 of Table 2.3.2, the locations of which are identified conceptually on Map 5.1 (Maroochydore PAC Master Planned Area and Master Plan Units).

Table 2.3.2 Master Plans

Column 1 Master plans	Column 2 Master planning unit
District Strategy Master Plan	Maroochydore Central Precinct. Sunshine Plaza Precinct.
Local Development Master Plan	Each sub-precinct of the Maroochydore Central Precinct (Master Plan Unit) unless otherwise specified in the District Strategy Master Plan.

2.3.3 Master Plan Requirements

2.3.3.1 District Strategy Master Plan

A District Strategy Master Plan is to comply with the requirements specified in Table 2.3.3A (District Strategy Master Plan Requirements).

Column 1		Column 2
Requirements		Description of requirements
Object		A District Strategy Master Plan is to specify in further detail the type, scale, location and timing of development in the Master Plan Unit.
Content for Maroochydore Precinct	the Central	 The Maroochydore Central Precinct District Strategy Master Plan is to include the following:- (a) the sub-precincts in the Maroochydore Central Precinct (Master Plan Unit) as specifically identified on Map 5.4 (Maroochydore PAC Master Planned Area Precincts and Sub-precincts) and any proposed variations to the sub-precinct; (b) a plan and supporting text that clearly articulates the way in which the Maroochydore Central Precinct (Master Plan Unit) will be integrated with the Sunshine Plaza Precinct (Master Plan Unit) will be integrated with the Sunshine Plaza Precinct (Master Plan Unit) in order for the two precincts to complement one another. In particular, the Master Plan should detail the interface with the Sunshine Plaza Precinct (Master Plan Unit) along Maud
		 Canal and Plaza Parade; (c) the road transport infrastructure network within the District Strategy Master Plan Unit comprising sub-arterial roads, collector streets;

Column 1 Requirements	 Column 2 Description of requirements (d) the public transport infrastructure network within the District Strategy Master Plan Unit comprising the dedicated transit corridor (CAMCOS), the transit station and interchange (CAMCOS), dedicated transit lanes and regional, local and shuttle bus routes; (e) the bicycle and pedestrian infrastructure network within the District Strategy Master Plan Unit comprising major bicycle and pedestrian infrastructure and Shire wide, district and local bicycle
	 (d) the public transport infrastructure network within the District Strategy Master Plan Unit comprising the dedicated transit corridor (CAMCOS), the transit station and interchange (CAMCOS), dedicated transit lanes and regional, local and shuttle bus routes; (e) the bicycle and pedestrian infrastructure network within the District Strategy Master Plan Unit
	 and pedestrian routes; the urban open space infrastructure network within the District Strategy Master Plan Unit;
	 (g) the community facilities infrastructure network in the District Strategy Master Plan Unit; (h) a statement of the mix of uses and densities to be achieved for each sub-precinct;
	 (i) a District Strategy Master Plan Unit Code that:- (i) states the development entitlements for the Maroochydore Central Precinct (Master Plan Unit);
	(ii) states the development obligations for the Maroochydore Central Precinct (Master Plan Unit); and
	(iii) includes district strategy master plan maps that give a spatial dimension to the matters the subject of the code;
	 (j) the level of assessment for development in each sub-precinct in the Maroochydore Central Precinct (Master Plan Unit) and any proposed variation to a Development Assessment Table in Section 2.4.3 (Development Assessment Tables);
	 (k) other codes applicable to development in the Maroochydore Central Precinct (Master Plan Unit); (l) a statement as to when the development of the Maroochydore Central Precinct (Master Plan Unit) is to be completed;
	(m) any area for which a Local Development Master Plan is to be made.
Content for the Sunshine Plaza Precinct	The Sunshine Plaza Precinct District Strategy Master Plan is to include the following:-(a) the sub-precincts within the Sunshine Plaza Precinct, where relevant;
	(b) a plan and supporting text that clearly articulates the manner in which the Sunshine Plaza Precinct (Master Plan Unit) will provide for an expanded Maroochydore Centre, reconfiguring an existing inward focusing shopping centre to be part of a larger integrated Principal Regional Activity Centre, including how the precinct is to be integrated with the Maroochydore Central Precinct (Master Plan Unit) in order for the two precincts to complement one another. In particular, the Master Plan should detail the interface with the Maroochydore Central Precinct (Master Plan
	Unit) along Maud Canal and Plaza Parade;(c) the master plan's relationship with the external road transport infrastructure within the
	Maroochydore PAC Master Planned Area comprising sub-arterial roads, trunk collector roads and main streets;(d) the internal road transport infrastructure network within the Sunshine Plaza Precinct (Master Plan
	Unit), including access locations and car parking; (e) the public transport infrastructure network within the District Strategy Master Plan Unit and
	 linkages to the broader public transport infrastructure network as identified on Map 5.9 Maroochydore PAC Master Planned Area Public Transport Infrastructure Network; (f) the bicycle and pedestrian infrastructure network within the District Strategy Master Plan Unit
	comprising major bicycle and pedestrian infrastructure and Shire wide, district and local bicycle and pedestrian routes;
	 (g) the urban open space infrastructure network within the District Strategy Master Plan Unit; (h) a statement of the mix of uses and densities to be achieved for any sub-precinct; (i) a District Strategy Master Plan Unit Code that:-
	 (i) states the development entitlements for the Sunshine Plaza Precinct (Master Plan Unit); (ii) states the development obligations for the Sunshine Plaza Precinct (Master Plan Unit); and (iii) includes district strategy master plan maps that give a spatial dimension to the matters the subject of the code;
	 (j) the level of assessment for development in the Sunshine Plaza Precinct (Master Plan Unit) and any proposed variation to a Development Assessment Table in Section 2.4.3. (Development Assessment Tables);
	 (k) other codes applicable to development in the Sunshine Plaza Precinct (Master Plan Unit); (l) a statement as to when the development of the Sunshine Plaza Precinct (Master Plan Unit) is to be completed;
	(m) any area for which a Local Development Master Plan is to be made.
Development and infrastructure elements	The District Strategy Master Plan Unit Code is to include the following:-(a) the type, scale, location and timing of development of the Sunshine Plaza Precinct (Master Plan
	 Unit) or each sub-precinct in the Maroochydore Central Precinct (Master Plan Unit); (b) the type, scale, location and timing of the infrastructure networks that exist or are to be provided to service development in the Sunshine Plaza Precinct (Master Plan Unit) or each sub-precinct in the Maroochydore Central Precinct (Master Plan Unit).
Master plan maps	The District Strategy Master Plan Unit Code is to include maps that:-
	(a) give a spatial representation of the development and infrastructure elements;
	(b) identify precincts and sub-precincts on a cadastral basis; and
	(c) are at a scale of approximately 1:5,000.

2.3.3.2 Local Development Master Plans

A Local Development Master Plan is to comply with the requirements specified in Table 2.3.3B (Local Development Master Plan Requirements).

Column 1	Column 2
Requirements	Description of requirements
Object	A Local Development Master Plan is to specify in further detail the type, scale, location and timing of
Content	development in the relevant sub-precinct of the Maroochydore Central Precinct (Master Plan Unit). A Local Development Master Plan is to include the following:-
Content	 (a) the sub-precincts in the Maroochydore Central Precinct (Master Plan Unit) as specifically identified on Map 5.4 (Maroochydore PAC Master Planned Area Precincts and Sub-precincts) and any proposed variations to the sub-precincts; (b) a Local Development Master Plan Unit Code that:-
	 states the development obligations for the Local Development Master Plan Unit under the District Strategy Master Plan and the Maroochydore PAC Structure Plan;
	 states the development entitlements for the Local Development Master Plan Unit under the District Strategy Master Plan and the Maroochydore PAC Structure Plan;
	(iii) states the assessment criteria for the Local Development Master Plan Unit under the District Strategy Master Plan and the Maroochydore PAC Structure Plan which may include site or precinct specific assessment criteria relating to such matters as building layouts, setbacks and elevations, access and car parking, the configuration of private open space, landscape treatments and the like; and
	 (iv) includes Local Development Master Plan Maps that give a spatial representation of the matters the subject of the Code;
	 (c) the level of assessment for development in each precinct and sub-precinct within the Local Development Master Plan Unit and any proposed variation to a Development Assessment Table in Section 12.4.3 (Development Assessment Tables);
	(d) other codes applicable to development in the Local Development Master Plan Unit;
	(e) a statement as to when the development of the Local Master Plan Unit is to be completed;
	(f) a plan of subdivision for each precinct in the Local Development Master Plan Unit.
Development a infrastructure elements	 The Local Development Master Plan Unit Code is to include the following:- (a) the type, scale, location and timing of development in the relevant sub-precinct of the Maroochydore Central Precinct (Master Plan Unit); (b) the type, scale, location and timing of the infrastructure networks that exist or are to be supplied to service development in the relevant sub-precinct of the Maroochydore Central Precinct (Master Plan Unit).
Master plan maps	The Local Development Master Plan Unit Code is to include maps that:-
	(a) give a spatial representation of the development and infrastructure elements;
	(b) identify precincts and sub-precincts on a cadastral basis; and
	(c) are at a scale of approximately 1:2,500.

Table 2.3.3B Local Development Master Plan Requirements

2.3.4 Public Notification of Master Plans

The master plans specified in Column 1 of **Table 2.3.4** (**Public Notification Requirements**) are to be publicly notified in accordance with Column 2 of Table 2.3.5.

Column 1 Master plan	Column 3 Public notification requirements
For the District Strategy Master Plans stated in Table 2.3.2	The consultation period is to be for at least 20 Business Days
Master Plans	

2.3.5 Assessment of Master Plans by the State

- (1) All master plans must be assessed by the State.
- (2) The coordinating agency for each master plan application is the chief executive of the entity stated in Table 1, Column 1 of the Master Planned Area declaration for Maroochydore, gazetted on 18 December 2009.

- (3) The coordinating agency's jurisdiction for each master plan application is stated in Table 1, Column 2 of the Master Planned Area declaration for Maroochydore, gazetted on 18 December 2009, but does not include a referral jurisdiction stated in Column 3 of the same table.
- (4) The participating agencies for each master plan application are stated in Table 2, Column 1 of the Master Planned Area declaration for Maroochydore, gazetted on 18 December 2009.
- (5) The participating agencies jurisdiction for each master plan application is stated in Table 2, Column 2 of the Master Planned Area declaration for Maroochydore, gazetted on 18 December 2009, but does not include a referral jurisdiction stated in Column 3 of the same table.
- (6) **Table 2.3.5 (Other Participating Agencies and their Jurisdiction)** identifies other participating agencies and their jurisdiction for the Master Planned Area.

Table 2.3.5 Other Participating Agencies and their Jurisdiction

Column 1	Column 2	
Participating agency	Jurisdiction of participating agency	
Northern SEQ Distributor-Retailer Authority under the South East Queensland Water (Distribution and Retail Restructuring) Act 2009.	Planning for and management of water infrastructure under the South East Queensland Water (Distribution and Retail Restructuring) Act 2009.	

2.3.6 Variation to Levels of Assessment in Master Plans

A master plan for the Maroochydore Central Precinct (Master Plan Unit), may vary the level of assessment stated in the Table of Development Assessment in Section 2.4.3 (Tables of Development Assessment) as follows:-

- (a) for assessable development requiring impact assessment vary the level of assessment to self assessable development or assessable development requiring code assessment or development requiring compliance assessment, unless the development is for a use stated in Table 2.3.6 (Impact Assessable Development That May Not Be Varied)3;
- (b) for code assessable development vary the level of assessment to self assessable development or development requiring compliance assessment;
- (c) increase the level of assessment.

Table 2.3.6 Impact Assessable Development That May Not Be Varied

Column 1 Impact Assess	able Development That May Not Be Varied
(a)	Detached house;
(b)	Dual occupancy;
(c)	Caravan park;
(d)	Bed and breakfast;
(e)	Institutional residence;
(f)	Showroom;
(g)	Light industry;
(h)	Car washing station;
(i)	Service station;
(j)	Transport station;
(k)	Cemetery; and
(1)	Crematorium.

2.3.7 Development Not to Be Carried Out Until Master Plans Have Been Made

Development specified in Column 2 of **Table 2.3.7 (Development Not to be Carried Out Until Master Plans Have Been Made**) cannot be carried out in the Maroochydore Central Precinct (Master Plan Unit) until the master plans required for the area or the part of the area have been made.

³ **Table 2.3.6 (Impact Assessable Development That May Be Made Self Assessable or Code Assessable)** should be read in conjunction with the Table of Development Assessment for Material Change of Use for the Maroochydore Central Precinct (Master Plan Unit) contained in **Section 2.4.3 (Development Assessment Tables)**.

Column 1 Development that can be carried out before the master plans have been made		Column 2 Development that cannot be carried out until the master plans have been made	
(1)	Exempt development under the Maroochydore PAC Structure Plan or a master plan.	Development not specified in Column 1.	
(2)	Development for a lawful use.		
(3)	Development carried out by a public sector entity (e.g. access roads, creek crossings, bicycle and pedestrian corridors, stormwater conduits or similar).		
(4)	Development for a Major utility where for an electricity substation.		

Table 2.3.7 Development Not To Be Carried Out Until Master Plans Have Been Made

2.3.8 Development Not to Be Carried Out Until Master Plans Have Been Made

A development application for a preliminary approval to which Section 242 of the *Sustainable Planning Act 2009* applies can be made for development in the Master Planned Area other than the Maroochydore Central Precinct (Master Plan Unit) and the Sunshine Plaza Precinct (Master Plan Unit).

2.4 Master Planned Area Precincts and Sub-precincts

2.4.1 Introduction

This section specifies the following:-

- (1) the precincts and sub-precincts into which the Master Planned Area is divided unless varied by a master plan for the Maroochydore Central Precinct (Master Plan Unit);
- (2) the level of assessment of development in the Master Planned Area unless varied by a master plan for the Maroochydore Central Precinct (Master Plan Unit);
- (3) the assessment criteria for development being the following:-
 - (a) applicable codes for self assessable development and development requiring code assessment in the Master Planned Area;
 - (b) the provisions of *Maroochy Plan 2000* applicable to the Master Planned Area for development requiring impact assessment in the Master Planned Area.

2.4.2 Division of Master Planned Area into Precincts and Sub-precincts

The Master Planned Area is divided into the precincts and sub-precincts specified in Table 2.4.2 (Master Planned Area Precincts and Sub-precincts) as specified on Map 5.4 (Maroochydore PAC Master Planned Area Precincts and Sub-precincts).

Table 2.4.2 Master Planned Area Precincts and Sub-precincts

Colum Precine		Column 2		
(1)	State Government Precinct	Sub-precincts Not applicable		
(2)	Dalton Drive West Precinct	Not applicable		
(3)	Dalton Drive South Precinct	Not applicable		
(4)	Aerodrome Road Precinct	Not applicable		
(5)	Government Precinct	Not applicable		
(6)	Ocean Street Precinct	Not applicable		
(7)	Maroochydore North Precinct	Not applicable		
(8)	Maroochy Boulevard Precinct	Not applicable		
(9)	Plaza Parade Precinct	Not applicable		
(10)	Sunshine Plaza Precinct (Master Plan Unit)	Not applicable		
(11)	Maroochydore Central Precinct (Master Plan Unit)	Parkland Sub-precinct		
		(a) Community Facilities Sub-precinct		
		(b) Retail Sub-precinct		
		(c) Commercial Sub-precinct		
		(d) Main Street South Sub-precinct		
		(e) Main Street North Sub-precinct		
		(f) Residential Sub-precinct		

2.4.3 Tables of Development Assessment

2.4.3.1 Tables of Development Assessment Generally

- (1) The Tables of Development Assessment regulate development being a material change of use, reconfiguring a lot, building work and operational work.
- (2) The Tables of Development Assessment identify whether development is exempt, self assessable, assessable development requiring impact assessment.

- (3) For development being a material change of use, the Tables of Development Assessment also identify whether a use is:-
 - (a) a consistent use being a use that is consistent with the intent for the precinct and intended to occur within the precinct; and
 - (b) an inconsistent use being a use that is inconsistent with the intent for the precinct and not intended to occur within the precinct.
- (4) The Tables of Development Assessment also identify the following:-
 - (a) applicable codes for development requiring self assessment and code assessment;
 - (b) the provisions of *Maroochy Plan 2000* applicable to the Master Planned Area for development requiring impact assessment.
- (5) The Tables of Development Assessment are listed in Table 2.4.2A (Development Type and Development Assessment Tables).

Column 1	Column 2	Column 3
Sub-section	Development Type	Development Assessment Table
2.4.2A	Precinct and Sub-precinct Development Assessment Tables Material Change of Use	State Government Precinct Development Assessment Table (Table 2.4.3.2) Dalton Drive West Precinct Development Assessment Table (Table 2.4.3.2) Dalton Drive South Precinct Development Assessment Table (Table 2.4.3.2) Aerodrome Road Precinct Development Assessment Table (Table 2.4.3.2) Government Precinct Development Assessment Table (Table 2.4.3.2) Ocean Street Precinct Development Assessment Table (Table 2.4.3.2) Maroochydore North Precinct Development Assessment Table (Table 2.4.3.2) Maroochy Boulevard Precinct Development Assessment Table (Table 2.4.3.2) Plaza Parade Precinct Development Assessment Table (Table 2.4.3.2) Sunshine Plaza Precinct (Master Plan Unit) Development Assessment Table (Table 2.4.3.2) Maroochydore Central Precinct Development Assessment Table (Table 2.4.3.2)
2.4.3.3	Other Development Assessment Tables Reconfiguring a Lot Building Work Operational Work	Reconfiguring a Lot Development Assessment Table (Table 2.4.3.3) Building Work (where not associated with a Material Change of Use)Development Assessment Table (Table 2.4.3.3) Operational Work (whether or not associated with a Material Change of Use) Development Assessment Table (Table 2.4.3.3)

Table 2.4.2A Development Type and Development Assessment Tables

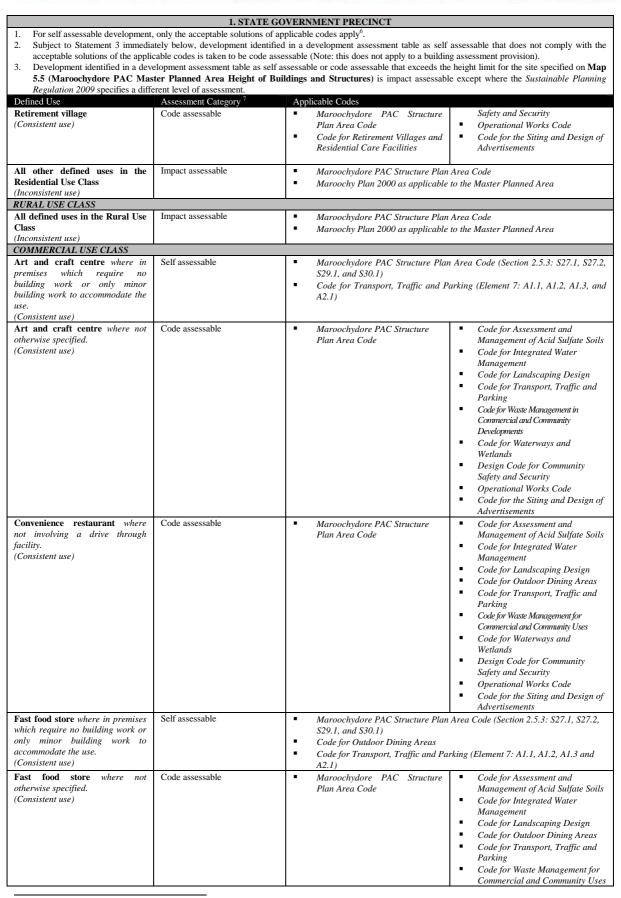
Map 5.4 Maroochydore PAC Master Planned Area Precincts and Sub-Precincts

2.4.3.2	Table of Development As.	sessment for Material	Change of Use
---------	--------------------------	-----------------------	---------------

1 For solf assessable daval		GOVERNMENT PRECINCT		
 For self assessable development, only the acceptable solutions of applicable codes apply⁴. Subject to Statement 3 immediately below, development identified in a development assessment table as self assessable that does not comply with the acceptable solutions of the applicable codes is taken to be code assessable (Note: this does not apply to a building assessment provision). Development identified in a development assessment table as self assessable or code assessable that exceeds the height limit for the site specified on Map 5.5 (Maroochydore PAC Master Planned Area Height of Buildings and Structures) is impact assessable except where the <i>Sustainable Planning Regulation 2009</i> specifies a different level of assessment. 				
Defined Use RESIDENTIAL USE CLASS	Assessment Category ⁵	Applicable Codes		
Accommodation building (Consistent use)	Code assessable	Maroochydore PAC Structure Plan Area Code	 Code for Assessment and Management of Acid Sulfate Soils Code for Integrated Water Management Code for Landscaping Design Code for Transport, Traffic and Parking Code for Waterways and Wetlands Design Code for Community Safety and Security Operational Works Code Code for the Siting and Design of Advertisements 	
Caretaker's residence (Consistent use)	Code assessable	 Maroochydore PAC Structure Plan Area Code Code for Caretaker's Residence 	 Code for Assessment and Management of Acid Sulfate Soils Code for Integrated Water Management Code for Landscaping Design Code for Transport, Traffic and Parking Code for Waterways and Wetlands Design Code for Community Safety and Security Operational Works Code Code for the Siting and Design of Advertisements 	
Display home where associated with an accommodation building, multiple dwelling units or a retirement village. (Consistent use)	Code assessable	Maroochydore PAC Structure Plan		
 (consistent use) (a) require no building work or only minor building work or accommodate the use; and (b) does not involve any of the following uses/activities:- any form of vehicle repair/services; panel beating; vehicle detailing; spray painting; engine reconditioning or repair; wood working/manufacture involving the use of power tools; furniture manufacture; metal working; welding; dance studio/classes; or martial arts coaching. 	Self assessable	Code for Home-based Business		
(Consistent use) Home-based business where not otherwise specified.	Code assessable	 Maroochydore PAC Structure Plan Area Code Code for Home-based Business 	 Code for Assessment and Management of Acid Sulfate Soils Code for Integrated Water Management Code for Landscaping Design Code for Transport, Traffic and Parking Code for Waterways and 	

⁴ Under section 236 of the Sustainable Planning Act 2009 self assessable development must comply with applicable codes. ⁵ Applicants should note that building work may still be assessable under the Building Code of Australia and the Building Regulation 2006 (Note: building work that is a 'building assessment provision' is only assessable against the Building Regulation 2006).

1 For calf agage-black		GOVERNMENT PRECINCT	
 Subject to Statement 3 in acceptable solutions of th Development identified i Map 5.5 (Maroochydor 	e applicable codes is taken to be cod n a development assessment table as	tified in a development assessment table as sel e assessable (Note: this does not apply to a bui a self assessable or code assessable that exceed ight of Buildings and Structures) is impact	lding assessment provision). Is the height limit for the site specified on
Defined Use	Assessment Category ⁵	Applicable Codes	
			 Wetlands Design Code for Community Safety and Security Operational Works Code Code for the Siting and Design of Advertisements
Institutional residence (Consistent use)	Code assessable	Maroochydore PAC Structure Plan Area Code	 Code for Assessment and Management of Acid Sulfate Soils Code for Integrated Water Management Code for Landscaping Design Code for Transport, Traffic and Parking Code for Waterways and Wetlands Design Code for Community Safety and Security Operational Works Code Code for the Siting and Design of Advertisements
Motel (Consistent use)	Code assessable	 Maroochydore PAC Structure Plan Area Code Code for the Development and Use of Motels 	 Code for Assessment and Management of Acid Sulfate Soils Code for Integrated Water Management Code for Conductor Code for Constant of Code for Transport, Traffic and Parking Code for Waterways and Wetlands Design Code for Community Safety and Security Operational Works Code Code for the Siting and Design of Advertisements
Multiple dwelling units (Consistent use)	Code assessable	Maroochydore PAC Structure Plan Area Code	 Code for Assessment and Management of Acid Sulfate Soils Code for Integrated Water Management Code for Landscaping Design Code for Transport, Traffic and Parking Code for Waterways and Wetlands Design Code for Community Safety and Security Operational Works Code Code for the Siting and Design of Advertisements
Residential care facility (Consistent use)	Code assessable	 Maroochydore PAC Structure Plan Area Code Code for Retirement Villages and Residential Care Facilities 	 Code for Assessment and Management of Acid Sulfate Soils Code for Integrated Water Management Code for Landscaping Design Code for Transport, Traffic and Parking Code for Waterways and Wetlands Design Code for Community Safety and Security Operational Works Code Code for the Siting and Design of Advertisements
Retirement village (Consistent use)	Code assessable	 Maroochydore PAC Structure Plan Area Code Code for Retirement Villages and Residential Care Facilities 	 Code for Assessment and Management of Acid Sulfate Soils Code for Integrated Water Management Code for Landscaping Design Code for Transport, Traffic and Parking Code for Waterways and Wetlands Design Code for Community

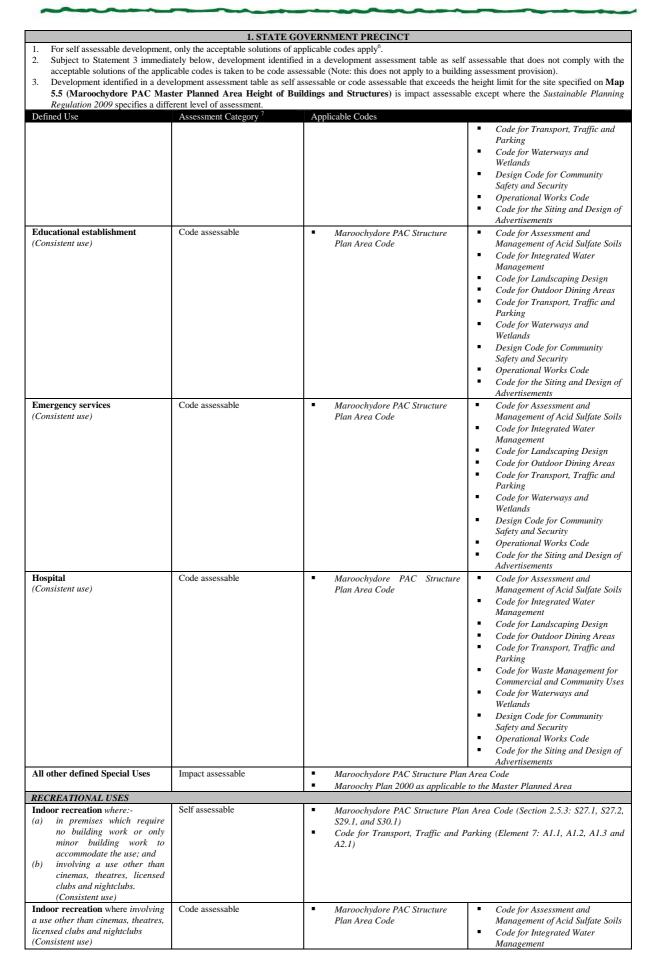


⁶ Under section 236 of the Sustainable Planning Act 2009 self assessable development must comply with applicable codes. ⁷ Applicants should note that building work may still be assessable under the Building Code of Australia and the Building Regulation 2006 (Note: building work that is a 'building assessment provision' is only assessable against the Building Regulation 2006).

1 STATE COVEDNMENT DECINCT			
1. STATE GOVERNMENT PRECINCT 1. For self assessable development, only the acceptable solutions of applicable codes apply ⁶ . 2. Subject to Statement 3 immediately below, development identified in a development assessment table as self assessable that does not comply with the acceptable solutions of the applicable codes is taken to be code assessable (Note: this does not apply to a building assessment provision). 3. Development identified in a development assessment table as self assessable that exceeds the height limit for the site specified on Map 5.5 (Maroochydore PAC Master Planned Area Height of Buildings and Structures) is impact assessable except where the Sustainable Planning Regulation 2009 specifies a different level of assessment.			
Defined Use	Assessment Category ⁷	Applicable Codes	
Market where conducted by a not-	Self assessable	Code for Markets (Element 2: A1.1	 Code for Waterways and Wetlands Design Code for Community Safety and Security Operational Works Code Code for the Siting and Design of Advertisements Advertisement 3)
for-profit organisation on Council or public owned or controlled land (except where conducted more than 4 times a year). (Consistent use)		Code for Markels (Licineni 2. 11.1	
Market where not otherwise specified	Code assessable	Code for Markets	 Code for Transport, Traffic and Parking Design Code for Community Safety and Security Code for Waste Management for Commercial and Community Uses Operational Works Code Code for the Siting and Design of Advertisements
Medical centre where in premises which require no building work or only minor building work to accommodate the use. (Consistent use)	Self assessable	S29.1, and S30.1)	Area Code (Section 2.5.3: S27.1, S27.2, rking (Element 7: A1.1, A1.2, A1.3 and
Medical centre where not otherwise specified. (Consistent use)	Code assessable	 Maroochydore PAC Structure Plan Area Code 	 Code for Assessment and Management of Acid Sulfate Soils Code for Integrated Water Management Code for Landscaping Design Code for Transport, Traffic and Parking Code for Waste Management for Commercial and Community Uses Code for Waterways and Wetlands Design Code for Community Safety and Security Operational Works Code Code for the Siting and Design of Advertisements
Office where in premises which require no building work or only minor building work to accommodate the use. (Consistent use)	Self assessable	S29.1, and S30.1)	Area Code (Section 2.5.3: \$27.1, \$27.2, rking (Element 7: A1.1, A1.2, A1.3 and
Office where not otherwise specified. (Consistent use)	Code assessable	Maroochydore PAC Structure Plan Area Code	 Code for Assessment and Management of Acid Sulfate Soils Code for Integrated Water Management Code for Landscaping Design Code for Transport, Traffic and Parking Code for Wate Management for Commercial and Community Uses Code for Waterways and Wetlands Design Code for Community Safety and Security Operational Works Code Code for the Siting and Design of Advertisements
Restaurant where in premises which require no building work or only minor building work to accommodate the use. (Consistent use)	Self assessable	 Maroochydore PAC Structure Plan Area Code (Section 2.5.3: S27.1, S27.2, S29.1, and S30.1) Code for Outdoor Dining Areas Code for Ortansport, Traffic and Parking (Element 7: A1.1, A1.2, A1.3 and A2.1) 	
Restaurant where not otherwise specified. (Consistent use)	Code assessable	Maroochydore PAC Structure Plan Area Code	 Code for Assessment and Management of Acid Sulfate Soils Code for Integrated Water Management

1. STATE GOVERNMENT PRECINCT			
 For self assessable development, only the acceptable solutions of applicable codes apply⁶. Subject to Statement 3 immediately below, development identified in a development assessment table as self assessable that does not comply with the acceptable solutions of the applicable codes is taken to be code assessable (Note: this does not apply to a building assessment provision). Development identified in a development assessment table as self assessable or code assessable that exceeds the height limit for the site specified on Map 5.5 (Maroochydore PAC Master Planned Area Height of Buildings and Structures) is impact assessable except where the Sustainable Planning Regulation 2009 specifies a different level of assessment. 			
Defined Use	Assessment Category 7	Applicable Codes	
			 Code for Landscaping Design Code for Outdoor Dining Areas Code for Transport, Traffic and Parking Code for Waste Management for Commercial and Community Uses Code for Waterways and Wetlands Design Code for Community Safety and Security Operational Works Code Code for the Siting and Design of Advertisements
 Shop where:- (a) in premises which require no building work or only minor building work to accommodate the use; and (b) each individual tenancy does not exceed a gross floor area of 450m². (Consistent use) 	Self assessable	\$29.1, and \$30.1)	Area Code (Section 2.5.3: S27.1, S27.2, rking (Element 7: A1.1, A1.2, A1.3 and
 Shop where:- (a) in premises which require building work (other than minor building work) to accommodate the use; and (b) each individual tenancy does not exceed a gross floor area of 450m². (Consistent use) 	Code assessable	Maroochydore PAC Structure Plan Area Code	 Code for Assessment and Management of Acid Sulfate Soils Code for Integrated Water Management Code for Landscaping Design Code for Transport, Traffic and Parking Code for Waste Management for Commercial and Community Uses Code for Waterways and Wetlands Design Code for Community Safety and Security Operational Works Code
Shopping complex where each individual tenancy does not exceed a gross floor area of 450m ² . (Consistent use)	Code assessable	 Maroochydore PAC Structure Plan Area Code 	 Code for Assessment and Management of Acid Sulfate Soils Code for Integrated Water Management Code for Landscaping Design Code for Outdoor Dining Areas Code for Wateron Traffic and Parking Code for Waste Management for Commercial and Community Uses Code for Waterways and Wetlands Design Code for Community Safety and Security Operational Works Code Code for the Siting and Design of Advertisements
All other defined uses in the Commercial Use Class (Inconsistent use)	Impact assessable	 Maroochydore PAC Structure Plan Maroochy Plan 2000 as applicable 	
INDUSTRIAL USE CLASS All defined uses in the Industrial	Impact assessable	Maroochydore PAC Structure Plan	Area Code
Use Class (Inconsistent use)	mpact assessable	 Maroochydore PAC Structure Plan Maroochy Plan 2000 as applicable 	
COMMUNITY USES Child care centre where in	Self assessable	Maroochudora DAC Structure Di	Area Code (Section 2.5.2, 527.1, 527.2
premises which require no building work or only minor building work to accommodate the use.	Sen assessable	 Maroochydore PAC Structure Plan Area Code (Section 2.5.3: S27.1, S27.2, S29.1, and S30.1) Code for Child Care Centres (Element 1: A2.1, A2.2, Element 2: A1, A2.2 and A2.3) Code for Transport, Traffic and Parking (Element 7: A1.1, A1.2, A1.3 and 	
(Consistent use) Child care centre where not otherwise specified. (Consistent use)	Code assessable	A2.1) Maroochydore PAC Structure Plan Area Code Code for Child Care Centres	 Code for Assessment and Management of Acid Sulfate Soils Code for Integrated Water
			Management

1. For self assessable development	I. STATE GOVERNMENT PRECINCT 1. For self assessable development, only the acceptable solutions of applicable codes apply ⁶ .			
		essable (Note: this does not apply to a building		
		ssessable or code assessable that exceeds th		
5.5 (Maroochydore PAC Mas Regulation 2009 specifies a diffe		ldings and Structures) is impact assessab	le except where the Sustainable Planning	
Defined Use	Assessment Category 7	Applicable Codes	_	
Defined Osc	Assessment category	Applicable Codes	 Code for Landscaping Design 	
			 Code for Outdoor Dining Areas 	
			Code for Transport, Traffic and	
			Parking	
			Code for Waste Management for	
			Commercial and Community Uses	
			 Code for Waterways and Wetlands 	
			 Design Code for Community 	
			Safety and Security	
			 Operational Works Code 	
			• Code for the Siting and Design of	
×			Advertisements	
Local utility (Consistent use)	Exempt	 None Applicable 		
Major utility where for	Exempt	 None Applicable 		
underground high voltage sub	r r			
transmission powerlines and				
associated transition structures.				
(Consistent use) Major utility where for an	Code assessable	Maroochydore PAC Structure	 Code for Assessment and 	
electricity substation.	Code assessable	 Maroochydore PAC Structure Plan Area Code 	- Code for Assessment and Management of Acid Sulfate Soils	
(Consistent Use)			Code for Integrated Water	
			Management	
			 Code for Landscaping Design 	
			 Code for Outdoor Dining Areas 	
			 Code for Transport, Traffic and Decline 	
			Parking Code for Waterways and	
			- Code for waterways and Wetlands	
			 Design Code for Community 	
			Safety and Security	
			 Operational Works Code 	
Telecommunications facility	Code assessable	 Maroochydore PAC Structure 	 Code for Assessment and 	
(Medium Impact)		Plan Area Code Code for Telecommunications	Management of Acid Sulfate Soils Code for Integrated Water	
		 Code for Telecommunications Facilities 	 Code for Integrated Water Management 	
		1 actimes	 Code for Landscaping Design 	
			 Code for Outdoor Dining Areas 	
			Code for Transport, Traffic and	
			Parking	
			 Code for Waterways and 	
			WetlandsDesign Code for Community	
			Safety and Security	
			 Operational Works Code 	
			 Code for the Siting and Design of 	
			Advertisements	
All other defined Community	Impact assessable	 Maroochydore PAC Structure Plan 		
Uses	<u> </u>	 Maroochy Plan 2000 as applicable 	e to the Master Planned Area	
SPECIAL USES Church	Code assessable	Maroochydore PAC Structure	 Code for Assessment and 	
(Consistent use)	Cout assessable	 Maroochyaore PAC Structure Plan Area Code 	 Code for Assessment and Management of Acid Sulfate Soils 	
			 Code for Integrated Water 	
			Management	
			 Code for Landscaping Design 	
			 Code for Outdoor Dining Areas 	
			 Code for Transport, Traffic and Parking 	
			ParkingCode for Waterways and	
			Wetlands	
			Design Code for Community	
			Safety and Security	
			Operational Works Code	
			 Code for the Siting and Design of Advertisements 	
Community meeting hall	Code assessable	Maroochydore PAC Structure	Code for Assessment and	
(Consistent use)	2.540 455050010	- Maroochyaore FAC Structure Plan Area Code	- Code for Assessment and Management of Acid Sulfate Soils	
			Code for Integrated Water	
			Management	
			 Code for Landscaping Design 	
			 Code for Outdoor Dining Areas 	



1. STATE	GOVERNMENT	PRECINCT

- For self assessable development, only the acceptable solutions of applicable codes apply⁶. 1.
- 2. 3.
- Subject to Statement 3 immediately below, development identified in a development assessment table as self assessable that does not comply with the acceptable solutions of the applicable codes is taken to be code assessable (Note: this does not apply to a building assessment provision). Development identified in a development assessment table as self assessable or code assessable that exceeds the height limit for the site specified on **Map 5.5** (Maroochydore PAC Master Planned Area Height of Buildings and Structures) is impact assessable except where the *Sustainable Planning Regulation 2009* specifies a different level of assessment.

Defined Use	Assessment Category 7	Applicable Codes	
			 Code for Landscaping Design
			 Code for Outdoor Dining Areas
			 Code for Transport, Traffic and
			Parking
			 Code for Waterways and
			Wetlands
			 Design Code for Community
			Safety and Security
			 Operational Works Code
			 Code for the Siting and Design of Advertisements
Park	Exempt	None applicable	
(Consistent use)			
All other defined Recreational	Impact assessable	 Maroochydore PAC Structure Plan 	Area Code
Uses		 Maroochy Plan 2000 as applicable 	to the Master Planned Area
OTHER USES			
All defined Other Uses	Impact assessable	 Maroochydore PAC Structure Plan 	Area Code
		 Maroochy Plan 2000 as applicable 	to the Master Planned Area
UNDEFINED USES			
Any use not defined in Section 3	Impact assessable	 Maroochydore PAC Structure Plan 	Area Code
(Interpretation) of Volume 1 of		 Maroochy Plan 2000 as applicable 	to the Master Planned Area
Maroochy Plan			
(Inconsistent use)			

2. DALTON DRIVE WEST PRECINCT

- 1. For self assessable development, only the acceptable solutions of applicable codes apply⁶.
- 2. Subject to Statement 3 immediately below, development identified in a development assessment table as self assessable that does not comply with the acceptable solutions of the applicable codes is taken to be code assessable (Note: this does not apply to a building assessment provision).
- Development identified in a development assessment table as self assessable or code assessable that exceeds the height limit for the site specified on Map 5.5 (Maroochydore PAC Master Planned Area Height of Buildings and Structures) is impact assessable except where the Sustainable Planning Regulation 2009 specifies a different level of assessment.

Defined Use RESIDENTIAL USE CLASS	Assessment Category '	Applicable Codes
Accommodation building (Consistent use)	Code assessable	 Maroochydore PAC Structure Plan Area Code Code for Assessment and Management of Acid Sulfate Soils Code for Integrated Water Management Code for Landscaping Design Code for Transport, Traffic and Parking Code for Waterways and Wetlands Design Code for Community Safety and Security Operational Works Code Code for the Siting and Design of Advertisements
Caretaker's residence (Consistent use)	Code assessable	 Maroochydore PAC Structure Plan Area Code Code for Caretaker's Residence Code for Caretaker's Residence Code for Integrated Water Management Code for Landscaping Design Code for Transport, Traffic and Parking Code for Waterways and Wetlands Design Code for Community Safety and Security Operational Works Code Code for the Siting and Design of Advertisements
Community residence (Consistent use)	Self assessable	 Community Residence Code
Display home where associated with an accommodation building, multiple dwelling units or a retirement village. (Consistent use)	Code assessable	Maroochydore PAC Structure Plan Code
 Home-based business where in premises which:- (a) require no building work or only minor building work to accommodate the use; and (b) does not involve any of the following uses/activities:- any form of vehicle repair/services; panel beating; vehicle detailing; spray painting; engine reconditioning or repair; wood working/manufacture involving the use of power tools; furniture manufacture; metal working; welding; dance studio/classes; or martial arts coaching. 	Self assessable	Code for Home-based Business
Home-based business where not otherwise specified.	Code assessable	 Maroochydore PAC Structure Plan Area Code Code for Assessment and Management of Acid Sulfate Soils Code for Home-based Business Code for Integrated Water Management Code for Landscaping Design Code for Transport, Traffic and

⁶ Under section 236 of the Sustainable Planning Act 2009 self assessable development must comply with applicable codes. ⁷ Applicants should note that building work may still be assessable under the Building Code of Australia and the Building Regulation 2006 (Note: building work that is a 'building assessment provision' is only assessable against the Building Regulation 2006).

1 70 10 11 1		ON DRIVE WEST PRECINCT	
 Subject to Statement 3 im acceptable solutions of the Development identified in Map 5.5 (Maroochydore 	applicable codes is taken to be code a development assessment table a	ntified in a development assessment table as sel de assessable (Note: this does not apply to a bui is self assessable or code assessable that exceed ight of Buildings and Structures) is impact	lding assessment provision). Is the height limit for the site specified on
Defined Use	Assessment Category 7	Applicable Codes	
			 Parking Code for Waterways and Wetlands Design Code for Community Safety and Security Operational Works Code Code for the Siting and Design of Advertisements
Institutional residence (Consistent use)	Code assessable	Maroochydore PAC Structure Plan Area Code	 Code for Assessment and Management of Acid Sulfate Soils Code for Integrated Water Management Code for Landscaping Design Code for Transport, Traffic and Parking Code for Waterways and Wetlands Design Code for Community Safety and Security Operational Works Code Code for the Siting and Design of Advertisements
Motel (Consistent use)	Code assessable	 Maroochydore PAC Structure Plan Area Code Code for the Development and Use of Motels 	 Code for Assessment and Management of Acid Sulfate Soils Code for Integrated Water Management Code for Landscaping Design Code for Transport, Traffic and Parking Code for Waterways and Wetlands Design Code for Community Safety and Security Operational Works Code Code for the Siting and Design of Advertisements
Multiple dwelling units (Consistent use)	Code assessable	Maroochydore PAC Structure Plan Area Code	 Code for Assessment and Management of Acid Sulfate Soils Code for Integrated Water Management Code for Landscaping Design Code for Transport, Traffic and Parking Code for Waterways and Wetlands Design Code for Community Safety and Security Operational Works Code Code for the Siting and Design of Advertisements
Residential care facility (Consistent use)	Code assessable	 Maroochydore PAC Structure Plan Area Code Code for Retirement Villages and Residential Care Facilities 	 Code for Assessment and Management of Acid Sulfate Soils Code for Integrated Water Management Code for Landscaping Design Code for Transport, Traffic and Parking Code for Waterways and Wetlands Design Code for Community Safety and Security Operational Works Code Code for the Siting and Design of Advertisements.
Retirement village (Consistent use)	Code assessable	 Maroochydore PAC Structure Plan Area Code Code for Retirement Villages and Residential Care Facilities 	 Code for Assessment and Management of Acid Sulfate Soils Code for Integrated Water Management Code for Landscaping Design Code for Transport, Traffic and Parking

		ON DRIVE WEST PRECINCT	
 Subject to Statement 3 imme acceptable solutions of the ap Development identified in a of Map 5.5 (Maroochydore P 	plicable codes is taken to be coo development assessment table a	ntified in a development assessment table as sel de assessable (Note: this does not apply to a buil as self assessable or code assessable that excee eight of Buildings and Structures) is impact	lding assessment provision). ds the height limit for the site specified on
Defined Use	Assessment Category ⁷	Applicable Codes	
	Assessment Category		 Code for Waterways and Wetlands Design Code for Community Safety and Security Operational Works Code Code for the Siting and Design of Advertisements
All other defined uses in the Residential Use Class (Inconsistent use)	Impact assessable	 Maroochydore PAC Structure Plan A Maroochy Plan 2000 as applicable to 	
RURAL USE CLASS			
All defined uses in the Rural Use Class	Impact assessable	 Maroochydore PAC Structure Plan A Maroochy Plan 2000 as applicable to 	
(Inconsistent use)			
COMMERCIAL USE CLASS Art and craft centre where in	Self assessable	• March 1 B466	
Art and crait centre where in premises which require no building work or only minor building work to accommodate the use. (Consistent use)	Self assessable	 Maroochydore PAC Structure Plan A S29.1, and S30.1) Code for Transport, Traffic and Park A2.1) 	rea Code (Section 2.5.3: S27.1, S27.2, ing (Element 7: A1.1, A1.2, A1.3 and
Art and craft centre where not otherwise specified. (Consistent use)	Code assessable	Maroochydore PAC Structure Plan Area Code	 Code for Assessment and Management of Acid Sulfate Soils Code for Integrated Water Management Code for Landscaping Design Code for Transport, Traffic and Parking Code for Waste Management for Commercial and Community Uses Code for Waterways and Wetlands Design Code for Community Safety and Security Operational Works Code Code for the Siting and Design of Advertisements
Convenience restaurant where not involving a drive through facility. (Consistent use)	Code assessable	Maroochydore PAC Structure Plan Area Code	 Code for Assessment and Management of Acid Sulfate Soils Code for Integrated Water Management Code for Landscaping Design Code for Outdoor Dining Areas Code for Transport, Traffic and Parking Code for Waste Management for Commercial and Community Uses Code for Waterways and Wetlands Design Code for Community Safety and Security Operational Works Code Code for the Siting and Design of Advertisements
Fast food store where in premises which require no building work or only minor building work to accommodate the use. (Consistent use)	Self assessable	S29.1, and S30.1) Code for Outdoor Dining Areas	Area Code (Section 2.5.3: S27.1, S27.2, rking (Element 7: A1.1, A1.2, A1.3 and
Fast food store where not otherwise specified. (Consistent use)	Code assessable	 Maroochydore PAC Structure Plan Area Code 	 Code for Assessment and Management of Acid Sulfate Soils Code for Integrated Water Management Code for Landscaping Design Code for Outdoor Dining Areas Code for Transport, Traffic and Parking Code for Waste Management for Commercial and Community Uses Code for Waterways and

2. DALTON DRIVE WEST PRECINCT For self assessable development, only the acceptable solutions of applicable codes apply⁶. 1. 2. Subject to Statement 3 immediately below, development identified in a development assessment table as self assessable that does not comply with the acceptable solutions of the applicable codes is taken to be code assessable (Note: this does not apply to a building assessment provision). 3 Development identified in a development assessment table as self assessable or code assessable that exceeds the height limit for the site specified on Map 5.5 (Maroochydore PAC Master Planned Area Height of Buildings and Structures) is impact assessable except where the Sustainable Planning Regulation 2009 specifies a different level of assessment Assessment Category Defined Use Applicable Codes Wetlands Design Code for Community Safety and Security Operational Works Code Code for the Siting and Design of Advertisements Code assessable Funeral parlour Maroochydore PAC Structure Code for Assessment and Management of Acid Sulfate Soils Plan Area Code Code for Integrated Water Management Code for Landscaping Design -Code for Transport, Traffic and Parking Code for Waste Management for Commercial and Community Uses Code for Waterways and Wetlands Design Code for Community Safety and Security **Operational Works Code** Market where conducted by a not-Self assessable Code for Markets (Element 2: A1.1 - A1.9, A2.1 and Element 3) for-profit organisation on Council or public owned or controlled land (except where conducted more than 4 times a year) (Consistent use) Market where not otherwise Code assessable Code for Markets Code for Transport, Traffic and specified Parking Design Code for Community Safety and Security Code for Waste Management for Commercial and Community Uses Operational Works Code Code for the Siting and Design of Advertisements Medical centre where in premises Self assessable Maroochydore PAC Structure Plan Area Code (Section 2.5.3: S27.1, S27.2, which require no building work or S29.1, and S30.1) only minor building work to -Code for Transport, Traffic and Parking (Element 7: A1.1, A1.2, A1.3 and accommodate the use. A2.1) (Consistent use) Medical Centre where Code assessable Maroochydore PAC Structure Code for Assessment and not otherwise specified. Plan Area Code Management of Acid Sulfate Soils (Consistent use) Code for Integrated Water Management Code for Landscaping Design Code for Transport, Traffic and Parking Code for Waste Management for Commercial and Community Uses Code for Waterways and Wetlands Design Code for Community Safety and Security . Operational Works Code Code for the Siting and Design of Advertisements Office where in premises which Self assessable Maroochydore PAC Structure Plan Area Code (Section 2.5.3: S27.1, S27.2, require no building work or only S29.1, and S30.1) minor building work to Code for Transport, Traffic and Parking (Element 7: A1.1, A1.2, A1.3 and accommodate the use. A2.1 (Consistent use) Office where otherwise Code assessable Maroochydore PAC Structure Code for Assessment and not specified. Plan Area Code Management of Acid Sulfate Soils (Consistent use) Code for Integrated Water Management Code for Landscaping Design Code for Transport, Traffic and Parking Code for Waste Management for Commercial and Community Uses Code for Waterways and Wetlands Design Code for Community

2. DALTON DRIVE WEST PRECINCT			
 For self assessable development, only the acceptable solutions of applicable codes apply⁶. Subject to Statement 3 immediately below, development identified in a development assessment table as self assessable that does not comply with the acceptable solutions of the applicable codes is taken to be code assessable (Note: this does not apply to a building assessment provision). Development identified in a development assessment table as self assessable that exceeds the height limit for the site specified on Map 5.5 (Maroochydore PAC Master Planned Area Height of Buildings and Structures) is impact assessable except where the Sustainable Planning Regulation 2009 specifies a different level of assessment. Defined Use Assessment Category⁷ Applicable Codes 			
	- Boconner Caregory	- ppintion Codos	Safety and Security Operational Works Code Code for the Siting and Design of Advertisements
Restaurant where in premises which require no building work or only minor building work to accommodate the use. (Consistent use)	Self assessable	S29.1 and S30.1) Code for Outdoor Dining Areas	Area Code (Section 2.5.3: S27.1, S27.2, king (Element 7: A1.1, A1.2, A1.3 and
Restaurant where not otherwise specified. (Consistent use)	Code assessable	Maroochydore PAC Structure Plan Area Code	 Code for Assessment and Management of Acid Sulfate Soils Code for Integrated Water Management Code for Landscaping Design Code for Outdoor Dining Areas Code for Vaste Management for Commercial and Community Uses Code for Waste Management for Commercial and Community Uses Code for Waterways and Wetlands Design Code for Community Safety and Security Operational Works Code Code for the Siting and Design of Advertisements
 Shop where:- (a) in premises which require no building work or only minor building work to accommodate the use; and (b) each individual tenancy does not exceed a gross floor area of 450m². (Consistent use) 	Self assessable	\$29.1, and \$30.1)	Area Code (Section 2.5.3: S27.1, S27.2, rking (Element 7: A1.1, A1.2, A1.3 and
Shop where:- (a) in premises which require building work (other than minor building work) to accommodate the use; and (c) each individual tenancy does not exceed a gross floor area of 450m ² . (Consistent use)	Code assessable	 Maroochydore PAC Structure Plan Area Code 	 Code for Assessment and Management of Acid Sulfate Soils Code for Integrated Water Management Code for Landscaping Design Code for Transport, Traffic and Parking Code for Waste Management for Commercial and Community Uses Code for Waterways and Wetlands Design Code for Community Safety and Security Operational Works Code Code for the Siting and Design of Advertisements
Shopping complex where each individual tenancy does not exceed a gross floor area of 450m ² . (Consistent use)	Code assessable	 Maroochydore PAC Structure Plan Area Code 	 Advertisements Code for Assessment and Management of Acid Sulfate Soils Code for Integrated Water Management Code for Landscaping Design Code for Outdoor Dining Areas Code for Transport, Traffic and Parking Code for Waste Management for Commercial and Community Uses Code for Waterways and Wetlands Design Code for Community Safety and Security Operational Works Code Code for the Siting and Design of Advertisements
Showroom where:- (a) for a home maker centre on proposed Lot 1 identified on a plan being part of Lot 3 on SP 204749 and not exceeding	Code Assessable	 Maroochydore PAC Structure Plan Area Code 	 Code for Assessment and Management of Acid Sulfate Soils Code for Integrated Water Management Code for Landscaping Design

2. Subject to Statement 3 immediately below, development admitfed in a development assessable to be adding assessable of the benefit limit for the site specified of Map 5.5 Oktober 2007 Map 1.5 Okt		2. DALTO	N DRIVE WEST PRECINCT	
Map 5.5 (Marcockydore PAC Master Planned Area Height of Jubilings and Structures) is impact assessable except where the Sustainable Planning Repetition 2009 specifical addressment. Octimation of the second of	2. Subject to Statement 3 immed	liately below, development iden	tified in a development assessment table as s	
Definite Use Assessment Category Appliebls Codes a pross flow area of 1500ms; or being part of Lot 3 on SP 20F49 and not exceeding a gross flow area of 3.00m; per tenancy. (Consistent use) Self assessable Code for Outdoor During Areas Code for Community Use Code for Outdoor During Areas Code for Community Outgoing Areas Code for Outgoing Areas Code for Community Outgoing Areas Code for Community Outgoing Areas Code for Community Outgoing Areas Code for Names Code fo	Map 5.5 (Maroochydore P.	AC Master Planned Area He	ight of Buildings and Structures) is impa	
a gross floor area of 15,000m; or 15,000m; or a lor other than proposed 15,000m; or a lor other than proposed 16 at l densified on a play 2007? and and executing a 2007? and and executing				
pper formery: Self assessable Se	 15,000m²; or (b) on a lot other than proposed Lot 1 identified on a plan being part of Lot 3 on SP 204749 and not exceeding a 			 Code for Transport, Traffic and Parking Code for Waste Management for Commercial and Community Uses Code for Waterways and Wetlands
premises which require no building work to accommodate the use. (Constitut use) Veterinary clinic where not otherwise specified.	(Consistent use)			Safety and Security Operational Works Code Code for the Siting and Design of Advertisements
otherwise specified. International of the set subscription of the set set of the set o		Self assessable	S29.1, and S30.1) Code for Transport, Traffic and I	
Commercial Use Class • Maroochy Plan 2000 as applicable to the Master Planned Area (Inconsistent use) Impact assessable • Maroochydore PAC Structure Plan Area Code All defined uses in the Industrial Use Class Impact assessable • Maroochydore PAC Structure Plan Area Code CoMUNITY USES • Maroochydore PAC Structure Plan Area Code (Section 2.5.3: S27.1, S27.2, S29.1, and S30.1) • Code for Child Care Centres (Element 1: A2.1, A2.2, Element 2: A1, A2.2, mark A2.3) Duilding work to accommodate the use. • Code for Child Care Centres (Element 1: A2.1, A2.2, Element 2: A1, A2.2, and A2.3) • Code for Transport, Traffic and Parking (Element 7: A1.1, A1.2, A1.3 and A2.1) Child care centre where not otherwise specified. • Code assessable • Maroochydore PAC Structure Plan Area Code (Section 2.5.3: S27.1, S27.2, S29.1, and S30.1) • Code for Child Care Centres (Element 1: A2.1, A2.2, Element 2: A1, A2.2, and A2.3) Child care centre where not otherwise specified. • Code assessable • Maroochydore PAC Structure Plan Area Code (Section 2.5.3: S27.1, S27.2, S29.1, and S30.1) • Code for Child Care Centres (Commercial A0 Parking (Element 7: A1.1, A1.2, A1.3 and A2.3) Consistent use) • Code assessable • Maroochydore PAC Structure Plan Area Code (Section 2.5.3: S27.1, S27.2, S29.1, and S30.1) • Code for Assessment and Management 7: A1.1, A1.2, A1.3 and A2.3) Constitution of the structure plan Area Code (Section 2: Solis • Code for Integrated Water Management f	otherwise specified.		Plan Area Code	 Management of Acid Sulfate Soils Code for Integrated Water Management Code for Landscaping Design Code for Transport, Traffic and Parking Code for Waste Management for Commercial and Community Uses Code for Waterways and Wetlands Design Code for Community Safety and Security Operational Works Code Code for the Siting and Design of Advertisements
All defined uses in the Industrial Use Class (Inconsistent use) Impact assessable Maroochydore PAC Structure Plan Area Code Maroochydore PAC Structure Plan Area Code (Section 2.5.3: S27.1, S27.2, S29.1, and S30.1) Code for Child Care Centres (Element 1: A2.1, A2.2, Element 2: A1, A2.2 and A2.3) Code for Transport, Traffic and Parking (Element 7: A1.1, A1.2, A1.3 and A2.1) Child care centre where not building work to accommodate the use. (Consistent use) Code assessable Maroochydore PAC Structure S29.1, and S30.1) Code for Transport, Traffic and Parking (Element 7: A1.1, A1.2, A1.3 and A2.1) Code for Child Care Centres (Consistent use) Code assessable Maroochydore PAC Structure Plan Area Code Code for Assessment and Management of Acid Sulfate Soils Code for Integrated Water Management Code for Transport, Traffic and Parking Code for Transport, Traffic and Parking Code for Transport, Traffic and Parking Code for Waste Management for Code for Transport, Traffic and Parking Code for Community Uses Code for Code for Community Safety and Security Operational Works Code Code for the Stiing and Design of Advertisements 	All other defined uses in the Commercial Use Class (Inconsistent use)	Impact assessable		
Use Class • Maroochy Plan 2000 as applicable to the Master Planned Area (Inconsistent use) • Maroochy Plan 2000 as applicable to the Master Planned Area COMMUNITY USES • Maroochy Plan 2000 as applicable to the Master Planned Area Commercial and Rasessable • Maroochy Plan 2000 as applicable to the Master Planned Area building work or only minor Self assessable • Maroochydre PAC Structure Plan Area Code (Section 2.5.3: S27.1, S27.2, S29.1, and S30.1) use. • Code for Child Care Centres (Element 1: A2.1, A2.2, Element 2: A1, A2.2 and A2.3) • Code for Transport, Traffic and Parking (Element 7: A1.1, A1.2, A1.3 and A2.1) Child care centre where not otherwise specified. • Code assessable • Maroochydre PAC Structure Plan Area Code • Code for Assessment and Management of Acid Sulfate Soils (Consistent use) • Code assessable • Maroochydore PAC Structure Plan Area Code • Code for Assessment and Management of Acid Sulfate Soils (Consistent use) • Code for Assessment and Management of Acid Sulfate Soils • Code for Integrated Water Management for Code for Child Care Centres (Code for Vaterways and Wetlands • Code for Waterways and Wetlands • Code for Community Safety and Security • Code for Community Safety and Security	INDUSTRIAL USE CLASS	• • •		
Child care centre where in premises which require no building work or only minor building work to accommodate the use. Self assessable Maroochydore PAC Structure Plan Area Code (Section 2.5.3: S27.1, S27.2, S29.1, and S30.1) Code for Child Care Centres (Element 1: A2.1, A2.2, Element 2: A1, A2.2 and A2.3) Code for Transport, Traffic and Parking (Element 7: A1.1, A1.2, A1.3 and A2.1) Child care centre where not otherwise specified. Code assessable Maroochydore PAC Structure Plan Area Code Code for Transport, Traffic and Parking (Element 7: A1.1, A1.2, A1.3 and A2.1) Child care centre where not otherwise specified. Code assessable Maroochydore PAC Structure Plan Area Code (Consistent use) Code assessable Maroochydore PAC Structure Plan Area Code Code for Assessment and Management of Acid Sulfate Soils (Consistent use) Code assessable Maroochydore PAC Structure Plan Area Code Code for Child Care Centres Code for Assessment and Management of Acid Sulfate Soils Soils Code for Child Care Centres Code for Vaste Management for Code for Waste Management for Code for Waste Management for Code for Wasterways and Wetlands Code for Waste More More Code Code for Community Safety and Security </td <td>Use Class (Inconsistent use)</td> <td>Impact assessable</td> <td></td> <td></td>	Use Class (Inconsistent use)	Impact assessable		
premises which require no S29.1, and S30.1) building work or only minor Code for Child Care Centres (Element 1: A2.1, A2.2, Element 2: A1, A2.2 and A2.3) use. Code for Transport, Traffic and Parking (Element 7: A1.1, A1.2, A1.3 and A2.1) Child care centre where not otherwise specified. Code assessable (Consistent use) Maroochydore PAC Structure Plan Area Code (Consistent use) Code for Child Care Centres Code for Child Care Centres Code for Assessment and Management of Acid Sulfate Soils (Consistent use) Code for Transport, Traffic and Parking (Element 7: A1.1, A1.2, A1.3 and A2.1) Coil consistent use) Code assessable (Consistent use) Code assessable (Consistent use) Code assessable (Consistent use) Code for Child Care Centres Code for Child Care Centres Code for Child Care Centres Code for Landscaping Design (Conde for Value Advertisement) Code for Value Advertisement (Code for Value Advertisement) Code for Code for Code for Code for Community Uses (Code for Child Care Centres Code for Community Safety and Security Operational Works Code (Code for the Sting and Design of Code for the Sting and Design of Code for Community Safety and Security Operational Works Code				
otherwise specified.Plan Area CodeManagement of Acid Sulfate Soils(Consistent use)• Code for Child Care Centres Code for Assessment and Management of Acid Sulfate Soils• Code for Integrated Water Management• Code for Child Sulfate Soils• Code for Integrated Water Management of Acid Sulfate Soils• Code for Integrated Water Management• Code for Child Sulfate Soils• Code for Transport, Traffic and Parking• Code for Waste Management for Commercial and Community Uses• Code for Waste Management for Commercial and Community Uses• Code for Community Safety and Security• Operational Works Code Code for the Siting and Design of Advertisements		Self assessable	 S29.1, and S30.1) Code for Child Care Centres (Ele and A2.3) Code for Transport, Traffic and I 	ement 1: A2.1, A2.2, Element 2: A1, A2.2
Local utility Exempt None Applicable	Child care centre where not otherwise specified. (Consistent use)	Code assessable	Plan Area Code Code for Child Care Centres Code for Assessment and Management of Acid Sulfate	 Management of Acid Sulfate Soils Code for Integrated Water Management Code for Landscaping Design Code for Transport, Traffic and Parking Code for Waste Management for Commercial and Community Uses Code for Waterways and Wetlands Design Code for Community Safety and Security Operational Works Code Code for the Siting and Design of
	Local utility (Consistent use)	Exempt	None Applicable	

	2 DALTON	DRIVE WEST PRECINCT	
 Subject to Statement 3 immediacceptable solutions of the ap Development identified in a C Map 5.5 (Maroochydore P) 	ent, only the acceptable solutions of diately below, development identi plicable codes is taken to be code development assessment table as AC Master Planned Area Hei	fied in a development assessment table as se assessable (Note: this does not apply to a bui self assessable or code assessable that excee ght of Buildings and Structures) is impac	ilding assessment provision). eds the height limit for the site specified on
Defined Use	Assessment Category ⁷	Applicable Codes	
Major utility where for underground high voltage sub transmission powerlines and associated transition structures. (Consistent use)	Exempt	None Applicable	
Major utility where for an electricity substation.	Code assessable	Maroochydore PAC Structure Plan Area Code	 Code for Assessment and Management of Acid Sulfate Soils Code for Integrated Water Management Code for Landscaping Design Code for Transport, Traffic and Parking Code for Waterways and Wetlands Design Code for Community Safety and Security Operational Works Code
Telecommunications facility (Medium Impact)	Code assessable	 Maroochydore PAC Structure Plan Area Code Code for Telecommunications Facilities 	 Operational works Code Code for Assessment and Management of Acid Sulfate Soils Code for Integrated Water Management Code for Landscaping Design Code for Transport, Traffic and Parking Code for Waterways and Wetlands Design Code for Community Safety and Security Operational Works Code Code for the Siting and Design of Advertisements
All other defined Community Uses	Impact assessable	 Maroochydore PAC Structure Pla Maroochy Plan 2000 as applicabl 	
SPECIAL USES	•		
Church (Consistent use)	Code assessable	Maroochydore PAC Structure Plan Area Code	 Code for Assessment and Management of Acid Sulfate Soils Code for Integrated Water Management Code for Landscaping Design Code for Transport, Traffic and Parking Code for Waterways and Wetlands Design Code for Community Safety and Security Operational Works Code Code for the Siting and Design of Advertisements
Community meeting hall (Consistent use)	Code assessable	Maroochydore PAC Structure Plan Area Code	 Code for Assessment and Management of Acid Sulfate Soils Code for Integrated Water Management Code for Landscaping Design Code for Transport, Traffic and Parking Code for Waterways and Wetlands Design Code for Community Safety and Security Operational Works Code Code for the Siting and Design of Advertisements
Educational establishment (Consistent use)	Code assessable	 Maroochydore PAC Structure Plan Area Code 	 Code for Assessment and Management of Acid Sulfate Soils Code for Integrated Water Management Code for Landscaping Design

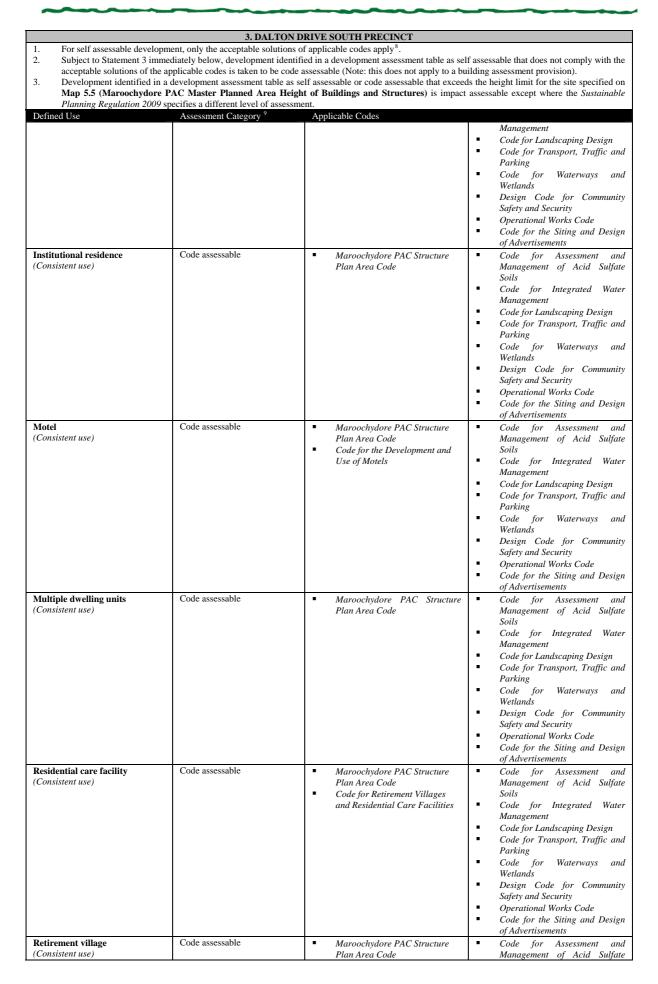
2. DALTON DRIVE WEST PRECINCT			
 For self assessable development, only the acceptable solutions of applicable codes apply⁶. Subject to Statement 3 immediately below, development identified in a development assessment table as self assessable that does not comply with the acceptable solutions of the applicable codes is taken to be code assessable (Note: this does not apply to a building assessment provision). Development identified in a development assessment table as self assessable that exceeds the height limit for the site specified on Map 5.5 (Maroochydore PAC Master Planned Area Height of Buildings and Structures) is impact assessable except where the Sustainable Planning Regulation 2009 specifies a different level of assessment. 			
Defined Use	Assessment Category 7	Applicable Codes	 Code for Transport, Traffic and
			 Code for Transport, Trajte and Parking Code for Waterways and Wetlands Design Code for Community Safety and Security Operational Works Code Code for the Siting and Design of Advertisements
Emergency services	Code assessable	 Maroochydore PAC Structure Plan Area Code 	 Code for Assessment and Management of Acid Sulfate Soils Code for Integrated Water Management Code for Landscaping Design Code for Transport, Traffic and Parking Code for Waterways and Wetlands Design Code for Community Safety and Security Operational Works Code Code for the Siting and Design of Advertisements
All other defined Special Uses	Impact assessable	 Maroochydore PAC Structure Plan Maroochy Plan 2000 as applicable 	
RECREATIONAL USES		marobeny Fan 2000 as appreable	to the Musici Funded fired
Indoor recreation where:- (a) in premises which require no building work or only minor building work to accommodate the use; and (b) involving a use other than cinemas, theatres, licensed clubs and nightclubs. (Consistent use)	Self assessable	 Maroochydore PAC Structure Plan Area Code (Section 2.5.3: \$27.1, \$27.2, \$29.1, and \$30.1) Code for Transport, Traffic and Parking (Element 7: A1.1, A1.2, A1.3 and A2.1) 	
Indoor recreation where involving a use other than cinemas, theatres, licensed clubs and nightclubs. (Consistent use)	Code assessable	 Maroochydore PAC Structure Plan Area Code 	 Code for Assessment and Management of Acid Sulfate Soils Code for Integrated Water Management Code for Landscaping Design Code for Transport, Traffic and Parking Code for Waterways and Wetlands Design Code for Community Safety and Security Operational Works Code Code for the Siting and Design of Advertisements
Park (Consistent use)	Exempt	 None applicable 	
All other defined Recreational Uses	Impact assessable	 Maroochydore PAC Structure Plan Area Code Maroochy Plan 2000 as applicable to the Master Planned Area 	
OTHER USES			
All other defined Other Uses	Impact assessable	 Maroochydore PAC Structure Plan Maroochy Plan 2000 as applicable 	
UNDEFINED USES	·	· · · · · · ·	
Any use not defined in Section 3 (Interpretation) of Volume 1 of Maroochy Plan (Inconsistent use)	Impact assessable	 Maroochydore PAC Structure Plan Maroochy Plan 2000 as applicable 	

3. DALTON DRIVE SOUTH PRECINCT

- 1. For self assessable development, only the acceptable solutions of applicable codes apply⁸.
- Subject to Statement 3 immediately below, development identified in a development assessment table as self assessable that does not comply with the acceptable solutions of the applicable codes is taken to be code assessable (Note: this does not apply to a building assessment provision).
- Development identified in a development assessment table as self assessable or code assessable or code assessable that exceeds the height limit for the site specified on Map 5.5 (Maroochydore PAC Master Planned Area Height of Buildings and Structures) is impact assessable except where the Sustainable Planning Regulation 2009 specifies a different level of assessment.

Defined Use	Assessment Category 9	_Applicable Codes	
RESIDENTIAL USE CLASS	Code assessable	Managahudan DAC Structure	 Code for Assessment and
Accommodation building (Consistent use)		 Maroochydore PAC Structure Plan Area Code 	 Code for Assessment and Management of Acid Sulfate Soils Code for Integrated Water Management Code for Landscaping Design Code for Transport, Traffic and Parking Code for Waterways and Wetlands Design Code for Community Safety and Security Operational Works Code Code for the Siting and Design of Advertisements
Caretaker's residence (Consistent use)	Code assessable	 Maroochydore PAC Structure Plan Area Code Code for Caretaker's Residence 	 Code for Assessment and Management of Acid Sulfate Soils Code for Integrated Water Management Code for Landscaping Design Code for Transport, Traffic and Parking Code for Waterways and Wetlands Design Code for Community Safety and Security Operational Works Code Code for the Siting and Design of Advertisements
Community residence (Consistent use)	Self assessable	Community Residence Code	
Display home where associated with an accommodation building, multiple dwelling units or a retirement village. (Consistent use)	Code assessable	Maroochydore PAC Structure Plan	Code
 Home-based business where in premises which:- (a) require no building work or only minor building work to accommodate the use; and (b) does not involve any of the following uses/activities:- any form of vehicle repair/services; panel beating; vehicle detailing; spray painting; engine reconditioning or repair; wood working/manufacture involving the use of power tools; furniture manufacture; metal working; welding; dance studio/classes; or martial arts coaching. (Consistent use) 	Self assessable	Code for Home-based Business	Cada for Amount and
Home-based business where not otherwise specified.	Code assessable	 Maroochydore PAC Structure Plan Area Code Code for Home-based Business 	 Code for Assessment and Management of Acid Sulfate Soils Code for Integrated Water

⁸ Under section 236 of the Sustainable Planning Act 2009 self assessable development must comply with applicable codes. ⁹ Applicants should note that building work may still be assessable under the Building Code of Australia and the Building Regulation 2006 (Note: building work that is a 'building assessment provision' is only assessable against the Building Regulation 2006).



	3. DALTON D	RIVE SOUTH PRECINCT			
 For self assessable development, only the acceptable solutions of applicable codes apply⁸. Subject to Statement 3 immediately below, development identified in a development assessment table as self assessable that does not comply with the 					
acceptable solutions of the app	acceptable solutions of the applicable codes is taken to be code assessable (Note: this does not apply to a building assessment provision).				
1	3. Development identified in a development assessment table as self assessable or code assessable that exceeds the height limit for the site specified on Map 5.5 (Maroochydore PAC Master Planned Area Height of Buildings and Structures) is impact assessable except where the Sustainable				
	cifies a different level of assessment				
Defined Use	Assessment Category ⁹	Applicable Codes Code for Retirement Villages and Soils			
		Code for Retirement Villages and Soils Residential Care Facilities Code for Integrated Water			
		Management			
		 Code for Landscaping Design 			
		Code for Transport, Traffic and			
		Parking Code for Waterways and			
		Wetlands			
		 Design Code for Community 			
		Safety and Security			
		 Operational Works Code Code for the Siting and Design of 			
		Advertisements			
All other defined uses in the	Impact assessable	Maroochydore PAC Structure Plan Area Code			
Residential Use Class (Inconsistent use)		 Maroochy Plan 2000 as applicable to the Master Planned Area 			
RURAL USE CLASS					
All defined uses in the Rural Use	Impact assessable	Maroochydore PAC Structure Plan Area Code			
Class (Inconsistent use)		 Maroochy Plan 2000 as applicable to the Master Planned Area 			
COMMERCIAL USE CLASS					
Shop where a general store.	Code assessable	Maroochydore PAC Structure Code for Assessment and			
(Consistent use)		Plan Area Code Management of Acid Sulfate			
		Soils Code for Integrated Water			
		- Coae jor integratea water Management			
		 Code for Landscaping Design 			
		Code for Transport, Traffic and			
		Parking			
		 Code for Waste Management in Commercial and Community 			
		Uses			
		 Code for Waterways and 			
		Wetlands			
		 Design Code for Community Safety and Security 			
		Operational Works Code			
		 Code for the Siting and Design of 			
		Advertisements			
All other defined uses in the	Impact assessable	 Maroochydore PAC Structure Plan Area Code 			
Commercial Use Class	-	 Maroochy Plan 2000 as applicable to the Master Planned Area 			
(Inconsistent use) INDUSTRIAL USE CLASS					
All defined uses in the Industrial	Impact assessable	Maroochydore PAC Structure Plan Area Code			
Use Class	r	 Maroochy Plan 2000 as applicable to the Master Planned Area 			
(Inconsistent use)					
COMMUNITY USES Child care centre where in	Self assessable	 Maroochydore PAC Structure Plan Area Code (Section 2.5.3: \$27.1, \$27.2. 			
premises which require no	501 055050010	- Maroochyaore FAC Structure Flan Area Coae (Section 2.5.5: 527.1, 527.2, S29.1 and S30.1)			
building work or only minor		Code for Child Care Centres (Element 1: A2.1, A2.2, Element 2: A1, A2.2			
building work to accommodate the use.		and A2.3)			
use. (Consistent use)		 Code for Transport, Traffic and Parking (Element 7: A1.1, A1.2, A1.3 and A2.1) 			
Child care centre where not	Code assessable	Maroochydore PAC Structure Code for Assessment and			
otherwise specified.		Plan Area Code Management of Acid Sulfate			
(Consistent use)		Code for Child Care Centres Soils			
		Code for Integrated Water Management			
		Code for Landscaping Design			
		Code for Transport, Traffic and			
		Parking			
		 Code for Waste Management in Commercial and Community 			
		Uses			
		 Code for Waterways and 			
		Wetlands			
		 Design Code for Community Safety and Security 			
		Operational Works Code			
		• Code for the Siting and Design of			
T 1 4114-	Freemat	Advertisements			
Local utility	Exempt	 None Applicable 			

3. DALTON DRIVE SOUTH PRECINCT			
 For self assessable development, only the acceptable solutions of applicable codes apply⁸. Subject to Statement 3 immediately below, development identified in a development assessment table as self assessable that does not comply with the acceptable solutions of the applicable codes is taken to be code assessable (Note: this does not apply to a building assessment provision). Development identified in a development assessment table as self assessable that exceeds the height limit for the site specified on 			
	C Master Planned Area Height cifies a different level of assessment.	of Buildings and Structures) is impact	assessable except where the Sustainable
Defined Use	Assessment Category ⁹	Applicable Codes	
(Consistent use) Major utility where for underground high voltage sub transmission powerlines and associated transition structures. (Consistent use)	Exempt	None Applicable	
Major utility where for an electricity substation (Consistent Use)	Code assessable	 Maroochydore PAC Structure Plan Area Code 	 Code for Assessment and Management of Acid Sulfate Soils Code for Integrated Water Management Code for Landscaping Design Code for Transport, Traffic and Parking Code for Waterways and Wetlands Design Code for Community Safety and Security Operational Works Code
Telecommunications facility (Medium Impact)	Code assessable	 Maroochydore PAC Structure Plan Area Code Code for Telecommunications Facilities 	 Code for Assessment and Management of Acid Sulfate Soils Code for Integrated Water Management Code for Landscaping Design Code for Transport, Traffic and Parking Code for Waste Management in Commercial and Community Uses Code for Waterways and Wetlands Design Code for Community Safety and Security Operational Works Code Code for the Siting and Design of Advertisements
All other defined Community	Impact assessable	 Maroochydore PAC Structure Pl 	an Area Code
Uses SPECIAL USES		 Maroochy Plan 2000 as applicab 	ble to the Master Planned Area
Church (Consistent use)	Code assessable	Maroochydore PAC Structure Plan Area Code	 Code for Assessment and Management of Acid Sulfate Soils Code for Integrated Water Management Code for Landscaping Design Code for Transport, Traffic and Parking Code for Waterways and Wetlands Design Code for Community Safety and Security Heritage Conservation Code Operational Works Code Code for the Siting and Design of Advertisements
Community meeting hall (Consistent use)	Code assessable	 Maroochydore PAC Structure Plan Area Code 	 Code for Assessment and Management of Acid Sulfate Soils Code for Integrated Water Management Code for Landscaping Design Code for Transport, Traffic and Parking Code for Waterways and Wetlands Design Code for Community Safety and Security Operational Works Code Code for the Siting and Design of Advertisements
Educational establishment (Consistent use)	Code assessable	 Maroochydore PAC Structure Plan Area Code 	 Code for Assessment and Management of Acid Sulfate Soils Code for Integrated Water Management Code for Landscaping Design

3. DALTON DRIVE SOUTH PRECINCT For self assessable development, only the acceptable solutions of applicable codes apply⁸. 1. Subject to Statement 3 immediately below, development identified in a development assessment table as self assessable that does not comply with the 2. acceptable solutions of the applicable codes is taken to be code assessable (Note: this does not apply to a building assessment provision). 3 Development identified in a development assessment table as self assessable or code assessable that exceeds the height limit for the site specified on Map 5.5 (Maroochydore PAC Master Planned Area Height of Buildings and Structures) is impact assessable except where the Sustainable Planning Regulation 2009 specifies a different level of assessment Defined Use Assessment Category 9 Applicable Codes Code for Transport, Traffic and Parking Code for Waterways and Wetlands Design Code for Community Safety and Security Operational Works Code Code for the Siting and Design of Advertisements Code assessable **Emergency services** Maroochydore PAC Structure Code for Assessment and Plan Area Code Management of Acid Sulfate Soils Code for Integrated Water Management Code for Landscaping Design Code for Transport, Traffic and Parking Code for Waterways and Wetlands Design Code for Community Safety and Security Operational Works Code Code for the Siting and Design of Advertisements All other defined Special Uses Impact assessable . Maroochydore PAC Structure Plan Area Code . Maroochy Plan 2000 as applicable to the Master Planned Area **RECREATIONAL USES** Park Exempt . None applicable (Consistent use) All other defined Recreational Impact assessable Maroochydore PAC Structure Plan Area Code . Uses . Maroochy Plan 2000 as applicable to the Master Planned Area **OTHER USES** All defined Other Uses Impact assessable . Maroochydore PAC Structure Plan Area Code . Maroochy Plan 2000 as applicable to the Master Planned Area UNDEFINED USES Any use not defined in Section 3 Impact assessable Maroochydore PAC Structure Plan Area Code (Interpretation) of Volume 1 of Maroochy Plan 2000 as applicable to the Master Planned Area Maroochy Plan (Inconsistent use)

4. AERODROME ROAD PRECINCT			
 For self assessable development, only the acceptable solutions of applicable codes apply¹⁰. Subject to Statement 3 immediately below, development identified in a development assessment table as self assessable that does not comply with the acceptable solutions of the applicable codes is taken to be code assessable (Note: this does not apply to a building assessment provision). Development identified in a development assessment table as self assessable that exceeds the height limit for the site specified on Map 5.5 (Maroochydore PAC Master Planned Area Height of Buildings and Structures) is impact assessable except where the <i>Sustainable Planning Regulation 2009</i> specifies a different level of assessment. 			
Defined Use	Assessment Category ¹¹	Applicable Codes	
RESIDENTIAL USE CLASS Accommodation building where located above ground storey. (Consistent use)	Code assessable	Maroochydore PAC Structure Plan Area Code	 Code for Assessment and Management of Acid Sulfate Soils Code for Integrated Water Management Code for Landscaping Design Code for Transport, Traffic and Parking Code for Waterways and Wetlands Design Code for Community Safety and Security Operational Works Code Code for the Siting and Design of Advertisements
Caretaker's residence (Consistent use)	Code assessable	 Maroochydore PAC Structure Plan Area Code Code for Caretaker's Residence 	 Code for Assessment and Management of Acid Sulfate Soils Code for Integrated Water Management Code for Landscaping Design Code for Transport, Traffic and Parking Code for Waterways and Wetlands Design Code for Community Safety and Security Operational Works Code Code for the Siting and Design of Advertisements
Community residence (Consistent use)	Self assessable	Community Residence Code	
Display home where associated with an accommodation building, multiple dwelling units or a retirement village. (Consistent use)	Code assessable	Maroochydore PAC Structure Plan	a Code
 Home-based business where in premises which:- (a) require no building work or only minor building work to accommodate the use; and (b) does not involve any of the following uses/activities:- any form of vehicle repair/services; panel beating; vehicle detailing; spray painting; engine reconditioning or repair; wood working /manufacture involving the use of power tools; furniture manufacture; metal working; dance studio/classes; or martial arts coaching. 	Self assessable	Code for Home-based Business	
Home-based business where not otherwise specified.	Code assessable	 Maroochydore PAC Structure Plan Area Code Code for Home-based Business 	 Code for Assessment and Management of Acid Sulfate Soils Code for Integrated Water Management Code for Landscaping Design Code for Transport, Traffic and Parking

¹⁰ Under section 236 of the Sustainable Planning Act 2009 self assessable development must comply with applicable codes.
 ¹¹ Applicants should note that building work may still be assessable under the Building Code of Australia and the Building Regulation 2006 (Note: building work that is a 'building assessment provision' is only assessable against the Building Regulation 2006).

	4. AERODI	ROME ROAD PRECINCT	
 Subject to Statement 3 imme acceptable solutions of the ap Development identified in a of Map 5.5 (Maroochydore P 	ent, only the acceptable solutions o diately below, development identii plicable codes is taken to be code development assessment table as	f applicable codes apply ¹² . fied in a development assessment table as sel assessable (Note: this does not apply to a buil self assessable or code assessable that exceed the of Buildings and Structures) is impact	ding assessment provision). Is the height limit for the site specified on
Defined Use	Assessment Category ¹³	Applicable Codes	
			 Code for Waterways and Wetlands Design Code for Community Safety and Security Operational Works Code Code for the Siting and Design of Advertisements
Motel (Consistent use)	Code assessable	 Maroochydore PAC Structure Plan Area Code Code for the Development and Use of Motels 	 Code for Assessment and Management of Acid Sulfate Soils Code for Integrated Water Management Code for Landscaping Design Code for Transport, Traffic and Parking Code for Waterways and Wetlands Design Code for Community Safety and Security Operational Works Code Code for the Siting and Design of Advertisements
Multiple dwelling units where located above ground storey. (Consistent use)	Code assessable	 Maroochydore PAC Structure Plan Area Code 	 Code for Assessment and Management of Acid Sulfate Soils Code for Integrated Water Management Code for Landscaping Design Code for Transport, Traffic and Parking Code for Waterways and Wetlands Design Code for Community Safety and Security Operational Works Code Code for the Siting and Design of Advertisements
Residential care facility where located above ground storey. (Consistent use)	Code assessable	 Maroochydore PAC Structure Plan Area Code Code for Retirement Villages and Residential Care Facilities 	 Code for Assessment and Management of Acid Sulfate Soils Code for Integrated Water Management Code for Landscaping Design Code for Transport, Traffic and Parking Code for Waterways and Wetlands Design Code for Community Safety and Security Operational Works Code Code for the Siting and Design of Advertisements
Retirement village where located above ground storey. (Consistent use)	Code assessable	 Maroochydore PAC Structure Plan Area Code Code for Retirement Villages and Residential Care Facilities 	 Code for Assessment and Management of Acid Sulfate Soils Code for Integrated Water Management Code for Landscaping Design Code for Transport, Traffic and Parking Code for Waterways and Wetlands Design Code for Community Safety and Security Operational Works Code Code for the Siting and Design of Advertisements
All other defined uses in the Residential Use Class	Impact assessable	 Maroochydore PAC Structure Plan Maroochy Plan 2000 as applicable 	
(Inconsistent use)		 Maroochy Plan 2000 as applicable 	io ine Master Planned Area
RURAL USE CLASS			

¹² Under section 236 of the Sustainable Planning Act 2009 self assessable development must comply with applicable codes.
 ¹³ Applicants should note that building work may still be assessable under the Building Code of Australia and the Building Regulation 2006 (Note: building work that is a 'building assessment provision' is only assessable against the Building Regulation 2006).

4. AERODROME ROAD PRECINCT			
 For self assessable development, only the acceptable solutions of applicable codes apply¹². Subject to Statement 3 immediately below, development identified in a development assessment table as self assessable that does not comply with the acceptable solutions of the applicable codes is taken to be code assessable (Note: this does not apply to a building assessment provision). Development identified in a development assessment table as self assessable that exceeds the height limit for the site specified on Map 5.5 (Maroochydore PAC Master Planned Area Height of Buildings and Structures) is impact assessable except where the Sustainable Planning Regulation 2009 specifies a different level of assessment. 			
Defined Use All defined uses in the Rural Use	Assessment Category ¹³ Impact assessable	Applicable Codes Maroochydore PAC Structure Plan 	Area Coda
Class (Inconsistent use)	impact assessable	 Maroochy all Plan 2000 as applicable 	
COMMERCIAL USE CLASS			
Art and craft centre where in premises which require no building work or only minor building work to accommodate the use. (Consistent use)	Self assessable	S29.1, and S30.1)	a Area Code (Section 2.5.3: S27.1, S27.2, arking (Element 7: A1.1, A1.2, A1.3 and
Art and craft centre where not otherwise specified. (consistent use)	Code assessable	 Maroochydore PAC Structure Plan Area Code 	 Code for Assessment and Management of Acid Sulfate Soils Code for Integrated Water Management Code for Landscaping Design Code for Transport, Traffic and Parking Code for Waste Management for Commercial and Community Uses Code for Waterways and Wetlands Design Code for Community Safety and Security Operational Works Code Code for the Siting and Design of Advertisements
Convenience restaurant where not involving a drive through facility. (Consistent use)	Code assessable	 Maroochydore PAC Structure Plan Area Code 	 Code for Assessment and Management of Acid Sulfate Soils Code for Integrated Water Management Code for Landscaping Design Code for Outdoor Dining Areas Code for Outdoor Dining Areas Code for Transport, Traffic and Parking Code for Waste Management for Commercial and Community Uses Code for Waterways and Wetlands Design Code for Community Safety and Security Operational Works Code Code for the Siting and Design of Advertisements
Fast food store where in premises which require no building work or only minor building work to accommodate the use. (Consistent use)	Self assessable	S29.1, and S30.1) Code for Outdoor Dining Areas	Area Code (Section 2.5.3: S27.1, S27.2, rking (Element 7: A1.1, A1.2, A1.3 and
Fast food store where not otherwise specified. (Consistent use)	Code assessable	Maroochydore PAC Structure Plan Area Code	 Code for Assessment and Management of Acid Sulfate Soils Code for Integrated Water Management Code for Landscaping Design Code for Outdoor Dining Areas Code for Outdoor Dining Areas Code for Waste Management for Commercial and Community Uses Code for Waste Management for Commercial and Community Uses Code for Wasterways and Wetlands Design Code for Community Safety and Security Operational Works Code Code for the Siting and Design of Advertisements
Funeral parlour	Code assessable	 Maroochydore PAC Structure Plan Area Code 	 Code for Assessment and Management of Acid Sulfate Soils Code for Integrated Water Management

4. AERODROME ROAD PRECINCT			
 For self assessable development, only the acceptable solutions of applicable codes apply¹². Subject to Statement 3 immediately below, development identified in a development assessment table as self assessable that does not comply with the acceptable solutions of the applicable codes is taken to be code assessable (Note: this does not apply to a building assessment provision). Development identified in a development assessment table as self assessable that exceeds the height limit for the site specified on Map 5.5 (Maroochydore PAC Master Planned Area Height of Buildings and Structures) is impact assessable except where the Sustainable Planning Regulation 2009 specifies a different level of assessment. 			
Defined Use	Assessment Category ¹³	Applicable Codes	
		 Code for Landscaping Design Code for Transport, Traffic and Parking Code for Waste Management for Commercial and Community Uses Code for Waterways and Wetlands Design Code for Community Safety and Security Operational Works Code Code for the Siting and Design of Advertisements 	
Market where conducted by a not- for-profit organisation on Council or public owned or controlled land (except where conducted more than 4 times a year). (Consistent use)	Self assessable	• Code for Markets (Element 2: A1.1 - A1.9, A2.1 and Element 3)	
Market where not otherwise specified.	Code assessable	 Code for Markets Code for Transport, Traffic and Parking Design Code for Community Safety and Security Code for Waste Management for Commercial and Community Uses Operational Works Code Code for the Siting and Design of Advertisements 	
Medical centre where in premises which require no building work or only minor building work to accommodate the use. (Consistent use)	Self assessable	 Maroochydore PAC Structure Plan Area Code (Section 2.5.3: S27.1, S27.2, S29.1, and S30.1) Code for Transport, Traffic and Parking (Element 7: A1.1, A1.2, A1.3 and A2.1) 	
Medical Centre where not otherwise specified. (Consistent use)	Code assessable	 Maroochydore PAC Structure Plan Area Code Code for Assessment and Management of Acid Sulfate Soils Code for Integrated Water Management Code for Landscaping Design Code for Transport, Traffic and Parking Code for Waste Management for Commercial and Community Uses Code for Wasterways and Wetlands Design Code for Community Safety and Security Operational Works Code Code for the Siting and Design of Advertisements 	
Office where in premises which require no building work or only minor building work to accommodate the use. (Consistent use)	Self assessable	 Maroochydore PAC Structure Plan Area Code (Section 2.5.3: S27.1, S27.2, S29.1, and S30.1) Code for Transport, Traffic and Parking (Element 7: A1.1, A1.2, A1.3 and A2.1) 	
Office where not otherwise specified. (Consistent use)	Code assessable	 Maroochydore PAC Structure Plan Area Code Code for Assessment and Management of Acid Sulfate Soils Code for Integrated Water Management Code for Landscaping Design Code for Transport, Traffic and Parking Code for Waste Management for Commercial and Community Uses Code for Waterways and Wetlands Design Code for Community Safety and Security Operational Works Code Code for the Siting and Design of Advertisements 	
Restaurant where in premises which require no building work or only minor building work to	Self assessable	 Maroochydore PAC Structure Plan Area Code (Section 2.5.3: S27.1, S27.2, S29.1, and S30.1) Code for Outdoor Dining Areas 	

4. AERODROME ROAD PRECINCT			
 For self assessable development, only the acceptable solutions of applicable codes apply¹². Subject to Statement 3 immediately below, development identified in a development assessment table as self assessable that does not comply with the acceptable solutions of the applicable codes is taken to be code assessable (Note: this does not apply to a building assessment provision). Development identified in a development assessment table as self assessable that exceeds the height limit for the site specified on Map 5.5 (Maroochydore PAC Master Planned Area Height of Buildings and Structures) is impact assessable except where the Sustainable Planning Regulation 2009 specifies a different level of assessment. Defined Use 			
accommodate the use (Consistent use)	pissossilent Category		Parking (Element 7: A1.1, A1.2, A1.3 and
Restaurant where not otherwise specified. (Consistent use)	Code assessable	Maroochydore PAC Structure Plan Area Code	 Code for Assessment and Management of Acid Sulfate Soils Code for Integrated Water Management Code for Landscaping Design Code for Outdoor Dining Areas Code for Transport, Traffic and Parking Code for Waste Management for Commercial and Community Uses Code for Wasterways and Wetlands Design Code for Community Safety and Security Operational Works Code Code for the Siting and Design of Advertisements
 Shop where:- (a) in premises which require no building work or only minor building work to accommodate the use; and (b) each individual tenancy does not exceed a gross floor area of 450m². (Consistent use) 	Self assessable	S29.1, and S30.1)	Area Code (Section 2.5.3: S27.1, S27.2, king (Element 7: A1.1, A1.2, A1.3 and
 Shop where:- (a) in premises which require building work (other than minor building work) to accommodate the use; and (b) each individual tenancy does not exceed a gross floor area of 450m². (Consistent use) 	Code assessable	 Maroochydore PAC Structure Plan Area Code 	 Code for Assessment and Management of Acid Sulfate Soils Code for Integrated Water Management Code for Landscaping Design Code for Waste Management for Commercial and Community Uses Code for Waste Management for Commercial and Community Uses Code for Wasterways and Wetlands Design Code for Community Safety and Security Operational Works Code Code for the Siting and Design of Advertisements
Shopping complex where each individual tenancy does not exceed a gross floor area of 450m ² . (Consistent use)	Code assessable	 Maroochydore PAC Structure Plan Area Code 	 Code for Assessment and Management of Acid Sulfate Soils Code for Integrated Water Management Code for Landscaping Design Code for Outdoor Dining Areas Code for Transport, Traffic and Parking Code for Waste Management for Commercial and Community Uses Code for Waterways and Wetlands Design Code for Community Safety and Security Operational Works Code Code for the Siting and Design of Advertisements
Showroom where each individual tenancy does not exceed a gross floor area of 3000m ² . (Consistent use)	Code assessable	 Maroochydore PAC Structure Plan Area Code 	 Code for Assessment and Management of Acid Sulfate Soils Code for Integrated Water Management Code for Landscaping Design Code for Transport, Traffic and Parking Code for Waste Management for Commercial and Community Uses Code for Waterways and Wetlands Design Code for Community

4. AERODROME ROAD PRECINCT			
 Subject to Statement 3 immer acceptable solutions of the ap Development identified in a c Map 5.5 (Maroochydore P 	ent, only the acceptable solutions of diately below, development identifi- plicable codes is taken to be code as levelopment assessment table as se	applicable codes apply ¹² . ed in a development assessment table as self assessable that does not comply with the ssessable (Note: this does not apply to a building assessment provision). elf assessable or code assessable that exceeds the height limit for the site specified on nt of Buildings and Structures) is impact assessable except where the <i>Sustainable</i>	
	publication Calegory	Safety and Security Operational Works Code Code for the Siting and Design of Advertisements	
Veterinary clinic where in premises which require no building work or only minor building work to accommodate the use. (Consistent use)	Self assessable	 Maroochydore PAC Structure Plan Area Code (Section 2.5.3: S27.1, S27.2, S29.1, and S30.1) Code for Transport, Traffic and Parking (Element 7: A1.1, A1.2, A1.3 and A2.1) 	
Veterinary clinic where not otherwise specified. (Consistent use)	Code assessable	 Maroochydore PAC Structure Plan Area Code Code for Assessment and Management of Acid Sulfate Soils Code for Integrated Water Management Code for Landscaping Design Code for Transport, Traffic and Parking Code for Waste Management for Commercial and Community Uses Code for Waterways and Wetlands Design Code for Community Safety and Security Operational Works Code Code for the Siting and Design of Advertisements 	
All other defined uses in the Commercial Use Class (Inconsistent use if:- (a) Shop or Shopping complex where any individual tenancy exceeds a gross floor area of 450m ² ; or (b) Showroom where not part of a mixed use building or where any individual tenancy exceeds a gross floor area of 3000m ²).	Impact assessable	 Maroochydore PAC Structure Plan Area Code Maroochy Plan 2000 as applicable to the Master Planned Area 	
INDUSTRIAL USE CLASS			
All defined uses in the Industrial Use Class (Inconsistent use)	Impact assessable	 Maroochydore PAC Structure Plan Area Code Maroochy Plan 2000 as applicable to the Master Planned Area 	
COMMUNITY USES Child care centre where in premises which require no building work or only minor building work to accommodate the use. (Consistent use)	Self assessable	 Maroochydore PAC Structure Plan Area Code (Section 2.5.3: S27.1, S27.2, S29.1, and S30.1) Code for Child Care Centres (Element 1: A2.1, A2.2, Element 2: A1, A2.2 and A2.3) Code for Transport, Traffic and Parking (Element 7: A1.1, A1.2, A1.3 and A2.1) 	
Child care centre where not otherwise specified. (Consistent use)	Code assessable	 Maroochydore PAC Structure Plan Area Code Code for Child Care Centres Code for Assessment and Management of Acid Sulfate Soils Code for Transport, Traffic and Parking Code for Waste Management for Commercial and Community Uses Code for Waste Management for Commercial and Community Uses Code for Waterways and Wetlands Design Code for Community Safety and Security Operational Works Code Code for the Siting and Design of Advertisements 	
Local utility	Exempt	None Applicable	
(Consistent use) Major utility where for underground high voltage sub transmission powerlines and associated transition structures.(Consistent Use)	Exempt	None Applicable	
Major utility where for an	Code assessable	Maroochydore PAC Structure Code for Assessment and	

4. AERODROME ROAD PRECINCT			
 For self assessable development, only the acceptable solutions of applicable codes apply¹². Subject to Statement 3 immediately below, development identified in a development assessment table as self assessable that does not comply with the acceptable solutions of the applicable codes is taken to be code assessable (Note: this does not apply to a building assessment provision). Development identified in a development assessment table as self assessable or code assessable that exceeds the height limit for the site specified on Map 5.5 (Maroochydore PAC Master Planned Area Height of Buildings and Structures) is impact assessable except where the <i>Sustainable Planning Regulation 2009</i> specifies a different level of assessment. 			
Defined Use <i>electricity substation.</i>	Assessment Category ¹³	Applicable Codes Plan Area Code	Management of Acid Sulfate
(Consistent use)			 Nating content of Acta Surface Soils Code for Integrated Water Management Code for Landscaping Design Code for Transport, Traffic and Parking Code for Waste Management for Commercial and Community Uses Code for Waterways and Wetlands Design Code for Community Safety and Security Operational Works Code
Telecommunications facility (Medium Impact) facility	Code assessable	 Maroochydore PAC Structure Plan Area Code Code for Telecommunications Facilities 	 Code for Assessment and Management of Acid Sulfate Soils Code for Integrated Water Management Code for Integrated Water Management Code for Landscaping Design Code for Transport, Traffic and Parking Code for Waste Management for Commercial and Community Uses Code for Waterways and Wetlands Design Code for Community Safety and Security Operational Works Code Code for the Siting and Design of Advertisements
All other defined Community Uses	Impact assessable	 Maroochydore PAC Structure Plan Maroochy Plan 2000 as applicable 	
SPECIAL USES Church (Consistent use)	Code assessable	Maroochydore PAC Structure Plan Area Code	 Code for Assessment and Management of Acid Sulfate Soils Code for Integrated Water Management Code for Landscaping Design Code for Transport, Traffic and Parking Code for Waterways and Wetlands Design Code for Community Safety and Security Operational Works Code Code for the Siting and Design of Advertisements
Community meeting hall (Consistent use) Educational establishment	Code assessable Code assessable	 Maroochydore PAC Structure Plan Area Code Maroochydore PAC Structure 	 Code for Assessment and Management of Acid Sulfate Soils Code for Integrated Water Management Code for Landscaping Design Code for Transport, Traffic and Parking Code for Waterways and Wetlands Design Code for Community Safety and Security Heritage Conservation Code Operational Works Code Code for the Siting and Design of Advertisements Code for Assessment and
(Consistent use)		Plan Area Code	 Code for Assessment and Management of Acid Sulfate Soils Code for Integrated Water Management Code for Landscaping Design

	4. AERODROME ROAD PRECINCT		
 For self assessable development, only the acceptable solutions of applicable codes apply¹². Subject to Statement 3 immediately below, development identified in a development assessment table as self assessable that does not comply with the acceptable solutions of the applicable codes is taken to be code assessable (Note: this does not apply to a building assessment provision). Development identified in a development assessment table as self assessable or code assessable that exceeds the height limit for the site specified on Map 5.5 (Maroochydore PAC Master Planned Area Height of Buildings and Structures) is impact assessable except where the Sustainable Planning Regulation 2009 specifies a different level of assessment. 			
Defined Use	Assessment Category ¹³	Applicable Codes	
			 Code for Transport, Traffic and Parking Code for Waterways and Wetlands Design Code for Community Safety and Security Operational Works Code Code for the Siting and Design of Advertisements
Emergency services	Code assessable	Maroochydore PAC Structure Plan Area Code	 Code for Assessment and Management of Acid Sulfate Soils Code for Integrated Water Management Code for Landscaping Design Code for Transport, Traffic and Parking Code for Waterways and Wetlands Design Code for Community Safety and Security Operational Works Code Code for the Siting and Design of Advertisements
All other defined Special Uses	Impact assessable	 Maroochydore PAC Structure Plan Maroochy Plan 2000 as applicable 	
Maroochy Plan 2000 as applicable to the Master Planned Area RECREATIONAL USES			
Indoor recreation where:- (a) in premises which require no building work or only minor building work or only minor building work to accommodate the use; and (b) involving a use other than cinemas, theatres, licensed clubs and nightclubs. (Consistent use)	Self assessable	S29.1, and S30.1)	Area Code (Section 2.5.3: S27.1, S27.2, arking (Element 7: A1.1, A1.2, A1.3 and
Indoor recreation where involving a use other than cinemas, theatres, licensed clubs and nightclubs. (Consistent use)	Code assessable	 Maroochydore PAC Structure Plan Area Code 	 Code for Assessment and Management of Acid Sulfate Soils Code for Integrated Water Management Code for Landscaping Design Code for Transport, Traffic and Parking Code for Waterways and Wetlands Design Code for Community Safety and Security Operational Works Code Code for the Siting and Design of Advertisements
Park (Consistent use)	Exempt	 None applicable 	
All other defined Recreational Uses	Impact assessable	 Maroochydore PAC Structure Plan Maroochy Plan 2000 as applicable 	
OTHER USES	1		
All defined Other Uses	Impact assessable	 Maroochydore PAC Structure Plan Maroochy Plan 2000 as applicable 	
UNDEFINED USES Any use not defined in Section 3 (Interpretation) of Volume 1 of Maroochy Plan (Inconsistent use)	Impact assessable	 Maroochydore PAC Structure Plan Maroochy Plan 2000 as applicable 	
1			

5. GOVERNMENT PRECINCT			
 For self assessable development, only the acceptable solutions of applicable codes apply¹⁴. Subject to Statement 3 immediately below, development identified in a development assessment table as self assessable that does not comply with the acceptable solutions of the applicable codes is taken to be code assessable (Note: this does not apply to a building assessment provision). Development identified in a development assessment table as self assessable that exceeds the height limit for the site specified on Map 5.5 (Maroochydore PAC Master Planned Area Height of Buildings and Structures) is impact assessable except where the Sustainable Planning Regulation 2009 specifies a different level of assessment. 			
Defined Use	Assessment Category ¹⁵	Applicable Codes	
RESIDENTIAL USE CLASS Accommodation building where located above ground storey. (Consistent use)	Code assessable	 Maroochydore PAC Structure Plan Area Code 	 Code for Assessment and Management of Acid Sulfate Soils Code for Integrated Water Management Code for Landscaping Design Code for Transport, Traffic and Parking Code for Waterways and Wetlands Design Code for Community Safety and Security Operational Works Code Code for the Siting and Design of
Caretaker's residence (Consistent use)	Code assessable	 Maroochydore PAC Structure Plan Area Code Code for Caretaker's Residence 	 Code for Assessment and Management of Acid Sulfate Soils Code for Integrated Water Management Code for Integrated Water Management Code for Landscaping Design Code for Transport, Traffic and Parking Code for Waterways and Wetlands Design Code for Community Safety and Security Operational Works Code Code for the Siting and Design of Advertisements
Display home where associated with an accommodation building, multiple dwelling units or a retirement village. (Consistent use)	Code assessable	Maroochydore PAC Structure Plan (Code
 Home-based business where in premises which:- (a) require no building work or only minor building work to accommodate the use; and (b) does not involve any of the following uses/activities:- any form of vehicle repair/services; panel beating; vehicle detailing; spray painting; engine reconditioning or repair; wood working/manufacture involving the use of power tools; furniture manufacture; metal working; welding; dance studio/classes; or martial arts coaching. 	Self assessable	Code for Home-based Business	
Home-based business where not otherwise specified.	Code assessable	 Maroochydore PAC Structure Plan Area Code Code for Home-based Business 	 Code for Assessment and Management of Acid Sulfate Soils Code for Integrated Water

¹⁴ Under section 236 of the Sustainable Planning Act 2009 self assessable development must comply with applicable codes.
 ¹⁵ Applicants should note that building work may still be assessable under the Building Code of Australia and the Building Regulation 2006 (Note: building work that is a 'building assessment provision' is only assessed against the Building Regulation 2006).

	5. GOVEI	RNMENT PRECINCT	
 Subject to Statement 3 immer acceptable solutions of the ap Development identified in a 0 Map 5.5 (Maroochydore P 	ent, only the acceptable solutions of diately below, development identifi- plicable codes is taken to be code a development assessment table as se	f applicable codes apply ¹² . ed in a development assessment table as sel assessable (Note: this does not apply to a bu If assessable or code assessable that exceed t of Buildings and Structures) is impact	ilding assessment provision). Is the height limit for the site specified on
Institutional Residence where	Code assessable	 Maroochydore PAC Structure 	Management Code for Landscaping Design Code for Transport, Traffic and Parking Code for Waterways and Wetlands Design Code for Community Safety and Security Operational Works Code Code for the Siting and Design of Advertisements Code for Assessment and
located above ground storey. (Consistent use)		Plan Area Code	 Management of Acid Sulfate Soils Code for Integrated Water Management Code for Landscaping Design Code for Transport, Traffic and Parking Code for Waterways and Wetlands Design Code for Community Safety and Security Operational Works Code Code for the Siting and Design of Advertisements
Motel (Consistent use)	Code assessable	 Maroochydore PAC Structure Plan Area Code Code for the Development and Use of Motels 	 Code for Assessment and Management of Acid Sulfate Soils Code for Integrated Water Management Code for Landscaping Design Code for Transport, Traffic and Parking Code for Waterways and Wetlands Design Code for Community Safety and Security Operational Works Code Code for the Siting and Design of Advertisements
Multiple dwelling units where located above ground storey. (Consistent use)	Code assessable	 Maroochydore PAC Structure Plan Area Code 	 Code for Assessment and Management of Acid Sulfate Soils Code for Integrated Water Management Code for Landscaping Design Code for Transport, Traffic and Parking Code for Waterways and Wetlands Design Code for Community Safety and Security Operational Works Code Code for the Siting and Design of Advertisements
Residential care facility where located above ground storey. (Consistent use)	Code assessable	 Maroochydore PAC Structure Plan Area Code Code for Retirement Villages and Residential Care Facilities 	 Code for Assessment and Management of Acid Sulfate Soils Code for Integrated Water Management Code for Landscaping Design Code for Transport, Traffic and Parking Code for Waterways and Wetlands Design Code for Community Safety and Security Operational Works Code Code for the Siting and Design of Advertisements
Retirement village where located above ground storey.	Code assessable	 Maroochydore PAC Structure Plan Area Code 	 Code for Assessment and Management of Acid Sulfate

	5 COVE	RNMENT PRECINCT	
2. Subject to Statement 3 immed	ent, only the acceptable solutions of diately below, development identified	applicable codes apply ¹² . ed in a development assessment table as sel	
3. Development identified in a d	development assessment table as se	ssessable (Note: this does not apply to a bu If assessable or code assessable that exceed t of Buildings and Structures) is impact	s the height limit for the site specified on
	ecifies a different level of assessme		assessable except where the Sustainable
Defined Use	Assessment Category 13	Applicable Codes	
(Consistent use)		 Code for Retirement Villages and Residential Care Facilities 	 Soils Code for Integrated Water Management Code for Landscaping Design Code for Transport, Traffic and Parking Code for Waterways and Wetlands Design Code for Community Safety and Security Operational Works Code Code for the Siting and Design of Advertisements
All other defined uses in the Residential Use Class (Inconsistent use)	Impact assessable	 Maroochydore PAC Structure Plan Maroochy Plan 2000 as applicable 	
RURAL USE CLASS	1		
All defined uses in the Rural Use Class (Inconsistent use)	Impact assessable	 Maroochydore PAC Structure Plan Maroochy Plan 2000 as applicable 	
COMMERCIAL USE CLASS			
Art and craft centre where in premises which require no building work or only minor building work to accommodate the use.	Self assessable	\$29.1, and \$30.1)	Area Code (Section 2.5.3: S27.1, S27.2, rking (Element 7: A1.1, A1.2, A1.3 and
(Consistent use) Art and craft centre where not otherwise specified. (Consistent use)	Code assessable	Maroochydore PAC Structure Plan Area Code	 Code for Assessment and Management of Acid Sulfate Soils Code for Integrated Water Management Code for Landscaping Design Code for Transport, Traffic and Parking Code for Waste Management for Commercial and Community Uses Code for Waterways and Wetlands Design Code for Community Safety and Security Operational Works Code Code for the Siting and Design of Advertisements
Convenience restaurant where not involving a drive through facility. (Consistent use) Fast food store where in premises which require no building work or	Code assessable Self assessable	 Maroochydore PAC Structure Plan Area Code Maroochydore PAC Structure Plan S29.1 and S30.1) 	 Code for Assessment and Management of Acid Sulfate Soils Code for Integrated Water Management Code for Landscaping Design Code for Outdoor Dining Areas Code for Transport, Traffic and Parking Code for Waste Management for Commercial and Community Uses Code for Waterways and Wetlands Design Code for Community Safety and Security Operational Works Code Code for the Siting and Design of Advertisements Area Code (Section 2.5.3: S27.1, S27.2,
only minor building work to accommodate the use. (Consistent use)		 Code for Outdoor Dining Areas Code for Transport, Traffic and Pa A2.1) 	rking (Element 7: A1.1, A1.2, A1.3 and
Fast food store where not otherwise specified. (Consistent use)	Code assessable	 Maroochydore PAC Structure Plan Area Code 	 Code for Assessment and Management of Acid Sulfate Soils Code for Integrated Water

	5. GOVEI	RNMENT PRECINCT	
 Subject to Statement 3 immered acceptable solutions of the approximate acceptable acceptable	plicable codes is taken to be code a development assessment table as se AC Master Planned Area Heigh ecifies a different level of assessme	ed in a development assessment table as sel assessable (Note: this does not apply to a bu- df assessable or code assessable that exceed t of Buildings and Structures) is impact ent.	ilding assessment provision). Is the height limit for the site specified on
Defined Use	Assessment Category ¹³	Applicable Codes	Management
			 Code for Landscaping Design Code for Outdoor Dining Areas Code for Transport, Traffic and Parking Code for Waste Management for Commercial and Community Uses Code for Waterways and Wetlands Design Code for Community Safety and Security Operational Works Code Code for the Siting and Design of Advertisements
Funeral parlour	Code assessable	 Maroochydore PAC Structure Plan Area Code 	 Code for Assessment and Management of Acid Sulfate Soils Code for Integrated Water Management Code for Landscaping Design Code for Transport, Traffic and Parking Code for Waste Management for Commercial and Community Uses Code for Waterways and Wetlands Design Code for Community Safety and Security Operational Works Code Code for the Siting and Design of Advertisements
Hotel (Consistent use)	Code assessable	Maroochydore PAC Structure Plan Area Code	 Code for Assessment and Management of Acid Sulfate Soils Code for Integrated Water Management Code for Transport, Traffic and Parking Code for Waste Management for Commercial and Community Uses Code for Waterways and Wetlands Design Code for Community Safety and Security Operational Works Code Code for the Siting and Design of Advertisements
Market where conducted by a not- for-profit organisation on Council or public owned or controlled land (except where conducted more than 4 times a year). (Consistent use)	Self assessable	Code for Markets (Element 2: A1.1	1 - A1.9, A2.1 and Element 3)
Market where not otherwise specified.	Code assessable	Code for Markets	 Code for Transport, Traffic and Parking Design Code for Community Safety and Security Code for Waste Management for Commercial and Community Uses Operational Works Code Code for the Siting and Design of Advertisements
Medical centre where in premises which require no building work or only minor building work to accommodate the use.	Self assessable	S29.1 and S30.1)	n Area Code (Section 2.5.3: S27.1, S27.2, arking (Element 7: A1.1, A1.2, A1.3 and
Medical Centre where not	Code assessable	Maroochydore PAC Structure	Code for Assessment and
otherwise specified.	<u> </u>	Plan Area Code	Management of Acid Sulfate

	5. GOVER	RNMENT PRECINCT	
 Subject to Statement 3 immed acceptable solutions of the ap Development identified in a of Map 5.5 (Maroochydore P. Planning Regulation 2009 sp 	ent, only the acceptable solutions of liately below, development identified plicable codes is taken to be code a levelopment assessment table as se AC Master Planned Area Height ecifies a different level of assessme	² applicable codes apply ¹² . ed in a development assessment table as sel: ssessable (Note: this does not apply to a bui If assessable or code assessable that exceed t of Buildings and Structures) is impact nt.	ilding assessment provision). Is the height limit for the site specified on
Office where in premises which	Assessment Category ¹³	Applicable Codes	Soils Code for Integrated Water Management Code for Landscaping Design Code for Transport, Traffic and Parking Code for Waste Management for Commercial and Community Uses Code for Waterways and Wetlands Design Code for Community Safety and Security Operational Works Code Code for the Siting and Design of Advertisements Area Code (Section 2.5.3: \$27.1, \$27.2,
require no building work or only minor building work to accommodate the use. (Consistent use)		\$29.1 and \$30.1)	rking (Element 7: A1.1, A1.2, A1.3 and
(Consistent use) Office where not otherwise specified. (Consistent use)	Code assessable	Maroochydore PAC Structure Plan Area Code	 Code for Assessment and Management of Acid Sulfate Soils Code for Integrated Water Management Code for Landscaping Design Code for Transport, Traffic and Parking Code for Waste Management for Commercial and Community Uses Code for Waterways and Wetlands Design Code for Community Safety and Security Operational Works Code Code for the Siting and Design of Advertisements
Restaurant where in premises which require no building work or only minor building work to accommodate the use. (Consistent use)	Self assessable	S29.1 and S30.1) Code for Outdoor Dining Areas	Area Code (Section 2.5.3: S27.1, S27.2, rking (Element 7: A1.1, A1.2, A1.3 and
Restaurant where not otherwise specified. (Consistent use) Shop where:-	Code assessable	Maroochydore PAC Structure Plan Area Code	 Code for Assessment and Management of Acid Sulfate Soils Code for Integrated Water Management Code for Landscaping Design Code for Transport, Traffic and Parking Code for Outdoor Dining Areas Code for Outdoor Dining Areas Code for Waste Management for Commercial and Community Uses Code for Waterways and Wetlands Design Code for Community Safety and Security Operational Works Code Code for the Siting and Design of Advertisements Area Code (Section 2.5.3: S27.1, S27.2,
 Shop where:- (a) in premises which require no building work or only minor building work to accommodate the use; and (b) each individual tenancy does not exceed a gross floor area of 450m². (Consistent use) 	Sell assessable	\$29.1 and \$30.1)	Area Code (Section 2.5.3: \$27.1, \$27.2, rking (Element 7: A1.1, A1.2, A1.3, and
Shop where:-	Code assessable	 Maroochydore PAC Structure 	 Code for Assessment and

		RNMENT PRECINCT	
 Subject to Statement 3 immed acceptable solutions of the ap Development identified in a of Map 5.5 (Maroochydore P. 	plicable codes is taken to be code a development assessment table as se	ed in a development assessment table as sel assessable (Note: this does not apply to a bu If assessable or code assessable that exceed t of Buildings and Structures) is impact	ilding assessment provision). Is the height limit for the site specified on
Defined Use	Assessment Category ¹³	Applicable Codes	
 (a) in premises which require building work (other than minor building work) to accommodate the use; and (b) each individual tenancy does not exceed a gross floor area of 450m². (Consistent use) 	A BRUSSILEAR CULLEGA Y	Plan Area Code	 Management of Acid Sulfate Soils Code for Integrated Water Management Code for Landscaping Design Code for Transport, Traffic and Parking Code for Waste Management for Commercial and Community Uses Code for Waterways and Wetlands Design Code for Community Safety and Security Operational Works Code Code for the Siting and Design of Advertisements
Shopping complex where each individual tenancy does not exceed a gross floor area of 450m ² . (Consistent use)	Code assessable	Maroochydore PAC Structure Plan Area Code	 Or Advertisements Code for Assessment and Management of Acid Sulfate Soils Code for Integrated Water Management Code for Landscaping Design Code for Outdoor Dining Areas Code for Transport, Traffic and Parking Code for Waste Management for Commercial and Community Uses Code for Waterways and Wetlands Design Code for Community Safety and Security Operational Works Code Code for the Siting and Design of Advertisements
Veterinary clinic where in premises which require no building work or only minor building work to accommodate the use. (Consistent use)	Self assessable	S29.1 and S30.1)	n Area Code (Section 2.5.3: S27.1, S27.2, Irking (Element 7: A1.1, A1.2, A1.3 and
Veterinary clinic (Consistent use)	Code assessable	Maroochydore PAC Structure Plan Area Code	 Code for Assessment and Management of Acid Sulfate Soils Code for Integrated Water Management Code for Landscaping Design Code for Transport, Traffic and Parking Code for Waste Management for Commercial and Community Uses Code for Waterways and Wetlands Design Code for Community Safety and Security Operational Works Code Code for the Siting and Design of Advertisements
All other defined uses in the Commercial Use Class (Inconsistent use) INDUSTRIAL USE CLASS	Impact assessable	 Maroochydore PAC Structure Plan Maroochy Plan 2000 as applicable 	
All defined uses in the Industrial Use Class (inconsistent use)	Impact assessable	 Maroochydore PAC Structure Plan Maroochy Plan 2000 as applicable 	
COMMUNITY USES	0.10 11		
Child care centre where in premises which require no building work or only minor building work to accommodate the use.	Self assessable	S29.1and S30.1) Code for Child Care Centres (Elen and A2.3)	a Area Code (Section 2.5.3: S27.1, S27.2, nent 1: A2.1, A2.2, Element 2: A1, A2.2 arking (Element 7: A1.1, A1.2, A1.3 and

	5. GOVE	RNMENT PRECINCT	
 Subject to Statement 3 immed acceptable solutions of the ap Development identified in a d 	ent, only the acceptable solutions o diately below, development identifi plicable codes is taken to be code a development assessment table as se	f applicable codes apply ¹² . ed in a development assessment table as se assessable (Note: this does not apply to a bu assessable or code assessable that exceed	hilding assessment provision). ds the height limit for the site specified on
	AC Master Planned Area Heigh ecifies a different level of assessme		assessable except where the Sustainable
Defined Use	Assessment Category 13	Applicable Codes	
(Consistent use) Child care centre where not otherwise specified. (Consistent use)	Code assessable	 A2.1) Maroochydore PAC Structure Plan Area Code Code for Child Care Centres 	 Code for Assessment and Management of Acid Sulfate Soils Code for Integrated Water Management Code for Landscaping Design Code for Transport, Traffic and Parking Code for Waste Management for Commercial and Community Uses Code for Waterways and Wetlands Design Code for Community Safety and Security Operational Works Code Code for the Siting and Design of Advertisements
Local utility	Exempt	 None Applicable 	of navenusenents
(Consistent use) Major utility where for underground high voltage sub transmission powerlines and associated transition structures. (Consistent use)	Exempt	None Applicable	
Major utility where for an electricity substation.(Consistent Use)	Code assessable	 Maroochydore PAC Structure Plan Area Code 	 Code for Assessment and Management of Acid Sulfate Soils Code for Integrated Water Management Code for Landscaping Design Code for Transport, Traffic and Parking Code for Waste Management for Commercial and Community Uses Code for Waterways and Wetlands Design Code for Community Safety and Security Operational Works Code
Telecommunications facility (Medium Impact)	Code assessable	 Maroochydore PAC Structure Plan Area Code Code for Telecommunications Facilities 	 Code for Assessment and Management of Acid Sulfate Soils Code for Integrated Water Management Code for Landscaping Design Code for Transport, Traffic and Parking Code for Waste Management for Commercial and Community Uses Code for Waterways and Wetlands Design Code for Community Safety and Security Operational Works Code Code for the Siting and Design of Advertisements
All other defined Community Uses	Impact assessable	 Maroochydore PAC Structure Plan Maroochy Plan 2000 as applicable 	
SPECIAL USES	<u> </u>	 Maroochy Plan 2000 as applicable 	e io ine master Planned Area
Church (Consistent use)	Code assessable	 Maroochydore PAC Structure Plan Area Code 	 Code for Assessment and Management of Acid Sulfate Soils Code for Integrated Water Management Code for Landscaping Design Code for Transport, Traffic and Parking Code for Waste Management for Commercial and Community

	5 60	VERNMENT PRECINCT	
 Subject to Statement 3 immer acceptable solutions of the ap Development identified in a or Map 5.5 (Maroochydore P Planning Regulation 2009 sp 	ent, only the acceptable solutio diately below, development ide pplicable codes is taken to be c development assessment table AC Master Planned Area H ecifies a different level of asse	ns of applicable codes apply ¹² . entified in a development assessment table as se ode assessable (Note: this does not apply to a bi as self assessable or code assessable that excee eight of Buildings and Structures) is impac ssment.	uilding assessment provision).
Defined Use	Assessment Category 13	Applicable Codes	**
			Uses Code for Waterways and Wetlands Design Code for Community Safety and Security Operational Works Code Code for the Siting and Design of Advertisements
Community meeting hall (Consistent use)	Code assessable	Maroochydore PAC Structure Plan Area Code	 Code for Assessment and Management of Acid Sulfate Soils Code for Integrated Water Management Code for Landscaping Design Code for Transport, Traffic and Parking Code for Waste Management for Commercial and Community Uses Code for Waterways and Wetlands Design Code for Community Safety and Security Operational Works Code Code for the Siting and Design of Advertisements
Educational establishment (Consistent use)	Code assessable	Maroochydore PAC Structure Plan Area Code	 Code for Assessment and Management of Acid Sulfate Soils Code for Integrated Water Management Code for Landscaping Design Code for Transport, Traffic and Parking Code for Waste Management for Commercial and Community Uses Code for Waterways and Wetlands Design Code for Community Safety and Security Operational Works Code Code for the Siting and Design of Advertisements
Emergency services	Code assessable	Maroochydore PAC Structure Plan Area Code	 Code for Assessment and Management of Acid Sulfate Soils Code for Integrated Water Management Code for Landscaping Design Code for Transport, Traffic and Parking Code for Waste Management for Commercial and Community Uses Code for Waterways and Wetlands Design Code for Community Safety and Security Operational Works Code Code for the Siting and Design of Advertisements
All other defined Special Uses	Impact assessable	Maroochydore PAC Structure Pla	n Area Code
RECREATIONAL USES		 Maroochy Plan 2000 as applicabl 	e to the Master Planned Area
 Indoor recreation where:- (a) in premises which require no building work or only minor building work to accommodate the use; and (b) involving a use other than cinemas, theatres, licensed clubs and nightclubs. 	Self assessable	S29.1 and S30.1)	un Area Code (Section 2.5.3: S27.1, S27.2, Parking (Element 7: A1.1, A1.2, A1.3 and

5. GOVERNMENT PRECINCT For self assessable development, only the acceptable solutions of applicable codes apply¹ 1 2. Subject to Statement 3 immediately below, development identified in a development assessment table as self assessable that does not comply with the acceptable solutions of the applicable codes is taken to be code assessable (Note: this does not apply to a building assessment provision). Development identified in a development assessment table as self assessable or code assessable that exceeds the height limit for the site specified on Map 5.5 (Maroochydore PAC Master Planned Area Height of Buildings and Structures) is impact assessable except where the *Sustainable* 3 Planning Regulation 2009 specifies a different level of assessment Assessment Category 13 Defined Use Applicable Codes (Consistent use) Code assessable Indoor recreation Maroochydore PAC Structure Code for Assessment and (Consistent use) Plan Area Code Management of Acid Sulfate Soils Code for Integrated Water Management Code for Landscaping Design Code for Transport, Traffic and Parking Code for Waste Management for Commercial and Community Uses Code for Waterways and Wetlands Design Code for Community Safety and Security Operational Works Code Code for the Siting and Design of Advertisements Park Exempt Non applicable . (Consistent use) All other defined Recreational Impact assessable . Maroochydore PAC Structure Plan Area Code Uses Maroochy Plan 2000 as applicable to the Master Planned Area **OTHER USES** All defined Other Uses Impact assessable Maroochydore PAC Structure Plan Area Code . . Maroochy Plan 2000 as applicable to the Master Planned Area **UNDEFINED USES** Any use not defined in Section 3 Impact assessable Maroochydore PAC Structure Plan Area Code . (Interpretation) of Volume 1 of . Maroochy Plan 2000 as applicable to the Master Planned Area **Maroochy Plan** (Inconsistent use)

 Subject to Statement 3 immed acceptable solutions of the app Development identified in a d Map 5.5 (Maroochydore PA 	nt, only the acceptable solutions of iately below, development identifie blicable codes is taken to be code as evelopment assessment table as sel C Master Planned Area Height	d in a development assessment table as self sessable (Note: this does not apply to a buil f assessable or code assessable that exceed of Buildings and Structures) is impact	ding assessment provision). s the height limit for the site specified on
Defined Use	Assessment Category ¹⁵	t. Applicable Codes	
RESIDENTIAL USE CLASS Accommodation building where located above ground storey. (Consistent use)	Code assessable	 Maroochydore PAC Structure Plan Area Code 	 Code for Assessment and Management of Acid Sulfate Soils Code for Integrated Water Management Code for Landscaping Design Code for Transport, Traffic and Parking Code for Waterways and Wetlands Design Code for Community Safety and Security Operational Works Code Code for the Siting and Design of Advertisements
Caretaker's residence (Consistent use)	Code assessable	 Maroochydore PAC Structure Plan Area Code Code for Caretaker's Residence 	 Code for Assessment and Management of Acid Sulfate Soils Code for Integrated Water Management Code for Landscaping Design Code for Transport, Traffic and Parking Code for Waterways and Wetlands Design Code for Community Safety and Security Operational Works Code Code for the Siting and Design of Advertisements
Display home where associated with an accommodation building, multiple dwelling units or a retirement village. (Consistent use)	Code assessable	Maroochydore PAC Structure Plan	
 Home-based business where in premises which:- (a) require no building work or only minor building work to accommodate the use; and (b) does not involve any of the following uses/activities:- any form of vehicle repair/services; panel beating; vehicle detailing; spray painting; engine reconditioning or repair; wood working/manufacture involving the use of power tools; furniture manufacture; metal working; welding; dance studio/classes; or martial arts coaching. (Consistent use) 	Self assessable Code assessable	Code for Home-based Business Code for Home-based Business	 Code for Assessment and
Home-based business where not otherwise specified.		 Maroochydore PAC Structure Plan Area Code Code for Home-based Business 	 Code for Assessment and Management of Acid Sulfate Soils Code for Integrated Water Management Code for Landscaping Design

¹⁴ Under section 236 of the Sustainable Planning Act 2009 self assessable development must comply with applicable codes.
 ¹⁵ Applicants should note that building work may still be assessable under the Building Code of Australia and the Building Regulation 2006 (Note: building work that is a 'building assessment provision' is only assessable against the Building Regulation 2006).

1. For self assessable development	nt, only the acceptable solutions	AN STREET PRECINCT of applicable codes apply ¹⁴ .	
2. Subject to Statement 3 immed	ately below, development ident	ified in a development assessment table as se	
3. Development identified in a d	evelopment assessment table as	e assessable (Note: this does not apply to a bu self assessable or code assessable that exceed	eds the height limit for the site specified of
	C Master Planned Area Hei cifies a different level of assess	ght of Buildings and Structures) is impact ment	t assessable except where the Sustainabl
Defined Use	Assessment Category ¹⁵	Applicable Codes	
			 Code for Transport, Traffic and Parking Code for Waterways and Wetlands Design Code for Community Safety and Security Operational Works Code Code for the Siting and Design of Advertisements
Institutional residence where ocated above the ground storey. (Consistent use)	Code assessable	Maroochydore PAC Structure Plan Area Code	 b) Advertisements Code for Assessment and Management of Acid Sulfate Soils Code for Integrated Water Management Code for Landscaping Design Code for Transport, Traffic and Parking Code for Waterways and Wetlands Design Code for Community Safety and Security Operational Works Code Code for the Siting and Design of Advertisements
Motel (Consistent use)	Code assessable	 Maroochydore PAC Structure Plan Area Code Code for the Development and Use of Motels 	 Code for Assessment and Management of Acid Sulfate Soils Code for Integrated Water Management Code for Landscaping Design Code for Transport, Traffic and Parking Code for Waterways and Wetlands Design Code for Community Safety and Security Operational Works Code Code for the Siting and Design of Advertisements
Multiple dwelling units where located above ground storey. (Consistent use)	Code assessable	Maroochydore PAC Structure Plan Area Code	 b) Advertisements Code for Assessment and Management of Acid Sulfate Soils Code for Integrated Water Management Code for Landscaping Design Code for Transport, Traffic and Parking Code for Waterways and Wetlands Design Code for Community Safety and Security Operational Works Code Code for the Siting and Design of Advertisements
Residential care facility where located above ground storey. (Consistent use)	Code assessable	 Maroochydore PAC Structure Plan Area Code Code for Retirement Villages and Residential Care Facilities 	 Code for Assessment and Management of Acid Sulfate Soils Code for Integrated Water Management Code for Landscaping Design Code for Transport, Traffic and Parking Code for Waterways and Wetlands Design Code for Community Safety and Security Operational Works Code Code for the Siting and Design of Advertisements
Retirement village where located above ground storey. (Consistent use)	Code assessable	 Maroochydore PAC Structure Plan Area Code Code for Retirement Villages 	Code for Assessment and Management of Acid Sulfate Soils

	6 OCEA	N STREET PRECINCT	
 Subject to Statement 3 immed acceptable solutions of the app Development identified in a d Map 5.5 (Maroochydore PA 	nt, only the acceptable solutions of iately below, development identif blicable codes is taken to be code a evelopment assessment table as s	f applicable codes apply ¹⁴ . ied in a development assessment table as sel assessable (Note: this does not apply to a bui elf assessable or code assessable that exceed nt of Buildings and Structures) is impact	lding assessment provision). Is the height limit for the site specified on
Defined Use	Assessment Category 15	Applicable Codes	
			 Management Code for Landscaping Design Code for Transport, Traffic and Parking Code for Waterways and Wetlands Design Code for Community Safety and Security Operational Works Code Code for the Siting and Design of Advertisements
All other defined uses in the Residential Use Class (Inconsistent use)	Impact assessable	 Maroochydore PAC Structure Plan Maroochy Plan 2000 as applicable 	
RURAL USE CLASS	-		
All defined uses in the Rural Use Class (Inconsistent use)	Impact assessable	 Maroochydore PAC Structure Plan Maroochy Plan 2000 as applicable 	
COMMERCIAL USE CLASS		1	
Art and craft centre where in premises which require no building work or only minor building work to accommodate the use. (Consistent use)	Self assessable	\$29.1 and \$30.1)	n Area Code (Section 2.5.3: S27.1, S27.2, urking (Element 7: A1.1, A1.2, A1.3 and
Art and craft centre where not otherwise specified. (Consistent use)	Code assessable	Maroochydore PAC Structure Plan Area Code	 Code for Assessment and Management of Acid Sulfate Soils Code for Integrated Water Management Code for Landscaping Design Code for Transport, Traffic and Parking Code for Waste Management for Commercial and Community Uses Code for Waterways and Wetlands Design Code for Community Safety and Security Operational Works Code Code for the Siting and Design of Advertisements
Convenience restaurant where not involving a drive through facility. (Consistent use)	Code assessable	Maroochydore PAC Structure Plan Area Code Maroochydore PAC Structure Plan	 Code for Assessment and Management of Acid Sulfate Soils Code for Integrated Water Management Code for Cutdoor Dining Areas Code for Outdoor Dining Areas Code for Transport, Traffic and Parking Code for Waste Management for Commercial and Community Uses Code for Waterways and Wetlands Design Code for Community Safety and Security Operational Works Code Code for the Siting and Design of Advertisements
Fast food store where in premises which require no building work or only minor building work to accommodate the use. (Consistent use)	Self assessable	S29.1 and S30.1) Code for Outdoor Dining Areas	n Area Code (Section 2.5.3: S27.1, S27.2, urking (Element 7: A1.1, A1.2, A1.3 and

2. Subject to Statement 3 immedia	5 1		
5	5 1	d in a development assessment table as self	f assessable that does not comply with the
		sessable (Note: this does not apply to a built f assessable or code assessable that exceed	lding assessment provision).
Map 5.5 (Maroochydore PAC	C Master Planned Area Height	of Buildings and Structures) is impact	
Planning Regulation 2009 spect	ifies a different level of assessmen Assessment Category ¹⁵	t. Applicable Codes	
Fast food store where not otherwise specified. (Consistent use)	Code assessable	Maroochydore PAC Structure Plan Area Code	 Code for Assessment and Management of Acid Sulfate Soils Code for Integrated Water Management Code for Landscaping Design Code for Outdoor Dining Areas Code for Outdoor Dining Areas Code for Waste Management for Commercial and Community Uses Code for Waterways and Wetlands Design Code for Community Safety and Security Operational Works Code Code for the Siting and Design of Advertisements
Hotel (Consistent use)	Code assessable	 Maroochydore PAC Structure Plan Area Code 	 Code for Assessment and Management of Acid Sulfate Soils Code for Integrated Water Management Code for Landscaping Design Code for Transport, Traffic and Parking Code for Waste Management for Commercial and Community Uses Code for Waterways and Wetlands Design Code for Community Safety and Security Operational Works Code Code for the Siting and Design of Advertisements
Market where conducted by a not- for-profit organisation on Council or public owned or controlled land (except where conducted more than 4 times a year). (Consistent use)	Self assessable	Code for Markets (Element 2: A1.1	- A1.9, A2.1 and Element 3)
Market where not otherwise specified.	Code assessable	 Code for Markets Code for Transport, Traffic and Pa Design Code for Community Safety Code for Waste Management for C Operational Works Code Code for the Siting and Design of A 	y and Security commercial and Community Uses
Medical centre where in premises which require no building work or only minor building work to accommodate the use. (Consistent use)	Self assessable	S29.1 and S30.1)	n Area Code (Section 2.5.3: S27.1, S27.2, urking (Element 7: A1.1, A1.2, A1.3 and
Medical Centre where not otherwise specified. (Consistent use) Office where in premises which	Code assessable Self assessable	Maroochydore PAC Structure Plan Area Code Maroochydore PAC Structure Plan	 Code for Assessment and Management of Acid Sulfate Soils Code for Integrated Water Management Code for Landscaping Design Code for Transport, Traffic and Parking Code for Waste Management for Commercial and Community Uses Code for Waterways and Wetlands Design Code for Community Safety and Security Operational Works Code Code for the Siting and Design of Advertisements Nerae Code (Section 2.5.3: S27.1, S27.2,

1 For self assasship development	6. OCE.	AN STREET PRECINCT	
 Subject to Statement 3 immediacceptable solutions of the app Development identified in a di Map 5.5 (Maroochydore PA) 	ately below, development ident dicable codes is taken to be code evelopment assessment table as C Master Planned Area Heig cifies a different level of assessm	ified in a development assessment table as see assessable (Note: this does not apply to a buself assessable or code assessable that exceed ght of Buildings and Structures) is impacted.	uilding assessment provision). eds the height limit for the site specified on
Defined Use	_Assessment Category 15	Applicable Codes	_
require no building work or only minor building work to accommodate the use. (Consistent use)		S29.1and S30.1) Code for Transport, Traffic and I A2.1)	Parking (Element 7: A1.1, A1.2, A1.3 and
Office where not otherwise specified. (Consistent use)	Code assessable	Maroochydore PAC Structure Plan Area Code	 Code for Assessment and Management of Acid Sulfate Soils Code for Integrated Water Management Code for Landscaping Design Code for Transport, Traffic and Parking Code for Waste Management for Commercial and Community Uses Code for Waterways and Wetlands Design Code for Community Safety and Security Operational Works Code Code for the Siting and Design of Advertisements
Restaurant where in premises	Self assessable	 Maroochydore PAC Structure Pla 	an Area Code (Section 2.5.3: S27.1, S27.2,
which require no building work or only minor building work to accommodate the use. (Consistent use)		 S29.1 and S30.1) Code for Outdoor Dining Areas Code for Transport, Traffic and I A2.1) 	Parking (Element 7: A1.1, A1.2, A1.3 and
Restaurant where not otherwise specified. (Consistent use) Shop where:-	Code assessable	Maroochydore PAC Structure Plan Area Code	 Code for Assessment and Management of Acid Sulfate Soils Code for Integrated Water Management Code for Landscaping Design Code for Transport, Traffic and Parking Code for Waste Management for Commercial and Community Uses Code for Waterways and Wetlands Design Code for Community Safety and Security Operational Works Code Code for the Siting and Design of Advertisements
 (a) in premises which require no building work or only minor building work to accommodate the use; and (b) each individual tenancy does not exceed a gross floor area of 450m². (Consistent use) 		S29.1 and S30.1)	Parking (Element 7: A1.1, A1.2, A1.3 and
 Shop where:- (a) in premises which require building work (other than minor building work) to accommodate the use; and (b) each individual tenancy does not exceed a gross floor area of 450m². (Consistent use) 	Code assessable	Maroochydore PAC Structure Plan Area Code	 Code for Assessment and Management of Acid Sulfate Soils Code for Integrated Water Management Code for Landscaping Design Code for Transport, Traffic and Parking Code for Waste Management for Commercial and Community Uses Code for Waterways and Wetlands Design Code for Community Safety and Security Operational Works Code Code for the Siting and Design
Shopping complex where each	Code assessable	Maroochydore PAC Structure	of Advertisements Code for Assessment and

2. Subject to Statement 3 immediacceptable solutions of the app	nt, only the acceptable solutions of ately below, development identifie licable codes is taken to be code as	STREET PRECINCT applicable codes apply ¹⁴ . d in a development assessment table as sel sessable (Note: this does not apply to a bui f assessable or code assessable that exceed	lding assessment provision).
Map 5.5 (Maroochydore PA		of Buildings and Structures) is impact	
Defined Use	Assessment Category ¹⁵	Applicable Codes	
individual tenancy does not exceed a gross floor area of 450m ² . (Consistent use)	nooconien Cuegory	Plan Area Code	 Management of Acid Sulfate Soils Code for Integrated Water Management Code for Landscaping Design Code for Outdoor Dining Areas Code for Transport, Traffic and Parking Code for Waste Management for Commercial and Community Uses Code for Waterways and Wetlands Design Code for Community Safety and Security Operational Works Code Code for the Siting and Design of Advertisements
Veterinary clinic where in premises which require no building work or only minor building work to accommodate the use. (consistent use)	Self assessable	\$29.1 and \$30.1)	n Area Code (Section 2.5.3: S27.1, S27.2, urking (Element 7: A1.1, A1.2, A1.3 and
Veterinary clinic where not otherwise specified. (consistent use)	Code assessable	 Maroochydore PAC Structure Plan Area Code 	 Code for Assessment and Management of Acid Sulfate Soils Code for Integrated Water Management Code for Landscaping Design Code for Transport, Traffic and Parking Code for Waste Management for Commercial and Community Uses Code for Waterways and Wetlands Design Code for Community Safety and Security Operational Works Code Code for the Siting and Design of Advertisements
All other defined uses in the Commercial Use Class (Inconsistent use)	Impact assessable	 Maroochydore PAC Structure Plan Maroochy Plan 2000 as applicable 	
INDUSTRIAL USE CLASS			
All other defined uses in the Industrial Use Class (Inconsistent use)	Impact assessable	 Maroochydore PAC Structure Plan Maroochy Plan 2000 as applicable 	
COMMUNITY USES	Calf angages his	- Marcal I D400	
Child care centre where in premises which require no building work or only minor building work to accommodate the use. (Consistent use)	Self assessable	 S29.1 and S30.1) Code for Child Care Centres (Elenand A2.3) 	n Area Code (Section 2.5.3: S27.1, S27.2, nent 1: A2.1, A2.2, Element 2: A1, A2.2 urking (Element 7: A1.1, A1.2, A1.3 and
Child care centre where not otherwise specified. (Consistent use)	Code assessable	 Maroochydore PAC Structure Plan Area Code Code for Child Care Centres Code for Assessment and Management of Acid Sulfate Soils 	 Code for Integrated Water Management Code for Landscaping Design Code for Transport, Traffic and Parking Code for Waste Management for Commercial and Community Uses Code for Waterways and Wetlands Design Code for Community Safety and Security Operational Works Code Code for the Siting and Design of Advertisements
Local utility (Consistent use)	Exempt	 None Applicable 	

1. For self assessable development	6. OCEA	AN STREET PRECINCT	
 Subject to Statement 3 immediacceptable solutions of the app Development identified in a de Map 5.5 (Maroochydore PA 	ately below, development identi- licable codes is taken to be code evelopment assessment table as	ified in a development assessment table as sel assessable (Note: this does not apply to a bui self assessable or code assessable that exceed ght of Buildings and Structures) is impact	lding assessment provision). Is the height limit for the site specified or
Defined Use	Assessment Category ¹⁵	Applicable Codes	
Major utility where for underground high voltage sub transmission powerlines and associated transition structures. (Consistent use)	Exempt	None Applicable	
Major utility where for an electricity substation.(Consistent Use)	Code assessable	 Maroochydore PAC Structure Plan Area Code 	 Code for Assessment and Management of Acid Sulfate Soils Code for Integrated Water Management Code for Landscaping Design Code for Transport, Traffic and Parking Code for Waterways and Wetlands Design Code for Community Safety and Security Operational Works Code
Telecommunications facility (Medium Impact)	Code assessable	 Maroochydore PAC Structure Plan Area Code Code for Telecommunications Facilities 	 Code for Assessment and Management of Acid Sulfate Soils Code for Integrated Water Management Code for Landscaping Design Code for Transport, Traffic and Parking Code for Waterways and Wetlands Design Code for Community Safety and Security Operational Works Code Code for the Siting and Design of Advertisements
All other defined Community Uses SPECIAL USES	Impact assessable	 Maroochydore PAC Structure Plan Maroochy Plan 2000 as applicable 	
(Consistent use)	Code assessable	Maroochydore PAC Structure Plan Area Code	 Code for Assessment and Management of Acid Sulfate Soils Code for Integrated Water Management Code for Landscaping Design Code for Transport, Traffic and Parking Code for Waterways and Wetlands Design Code for Community Safety and Security Operational Works Code Code for the Siting and Design
Community meeting hall (Consistent use)	Code assessable	Maroochydore PAC Structure Plan Area Code	of Advertisements Code for Assessment and Management of Acid Sulfate Soils Code for Integrated Water Management Code for Landscaping Design Code for Transport, Traffic and Parking Code for Waterways and Wetlands Design Code for Community Safety and Security Operational Works Code Code for the Siting and Design of Advertisements
Educational establishment (Consistent use)	Code assessable	Maroochydore PAC Structure Plan Area Code	 Code for Assessment and Management of Acid Sulfate Soils Code for Integrated Water Management

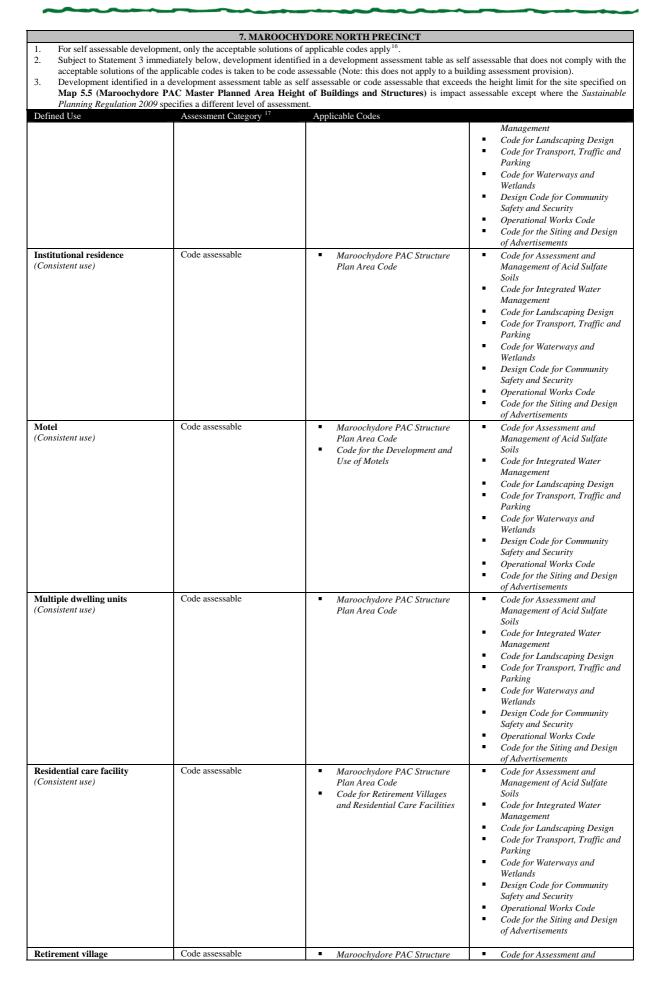
	6. OCEA	N STREET PRECINCT	
 Subject to Statement 3 immedia acceptable solutions of the app Development identified in a do Map 5.5 (Maroochydore PA 	nt, only the acceptable solutions of ately below, development identifi licable codes is taken to be code a evelopment assessment table as so	f applicable codes apply ¹⁴ . ied in a development assessment table as sel assessable (Note: this does not apply to a bui elf assessable or code assessable that exceed at of Buildings and Structures) is impact	lding assessment provision). ds the height limit for the site specified on
Emergency services	Code assessable	Maroochydore PAC Structure Plan Area Code	 Code for Transport, Traffic and Parking Code for Waterways and Wetlands Design Code for Community Safety and Security Operational Works Code Code for the Siting and Design of Advertisements Code for Assessment and Management of Acid Sulfate Soils Code for Integrated Water Management Code for Landscaping Design Code for Transport, Traffic and Parking Code for Waterways and Wetlands Design Code for Community Safety and Security Operational Works Code Code for the Siting and Design of Advertisements
All other defined Special Uses	Impact assessable	 Maroochydore PAC Structure Pla Maroochy Plan 2000 as applicabl 	n Area Code
RECREATIONAL USES			
 Indoor recreation where:- (a) in premises which require no building work or only minor building work to accommodate the use; and (b) involving a use other than cinemas, theatres, licensed clubs and nightclubs. (Consistent use) 	Self assessable	S29.1 and S30.1)	n Area Code (Section 2.5.3: S27.1, S27.2, arking (Element 7: A1.1, A1.2, A1.3 and
Indoor recreation (Consistent use)	Code assessable	Maroochydore PAC Structure Plan Area Code	 Code for Assessment and Management of Acid Sulfate Soils Code for Integrated Water Management Code for Landscaping Design Code for Transport, Traffic and Parking Code for Waterways and Wetlands Design Code for Community Safety and Security Operational Works Code Code for the Siting and Design of Advertisements
Park (Consistent use)	Exempt	None applicable	· · ·
All other defined Recreational Uses	Impact assessable	 Maroochydore PAC Structure Pla Maroochy Plan 2000 as applicabl 	
OTHER USES	× · · ·		
All defined Other Uses	Impact assessable	 Maroochydore PAC Structure Pla Maroochy Plan 2000 as applicabl 	
UNDEFINED USES			
Any use not defined in Section 3 (Interpretation) of Volume 1 of Maroochy Plan (Inconsistent use)	Impact assessable	 Maroochydore PAC Structure Pla Maroochy Plan 2000 as applicabl 	

7. MAROOCHYDORE NORTH PRECINCT

- 1. For self assessable development, only the acceptable solutions of applicable codes apply¹⁶.
- 2. Subject to Statement 3 immediately below, development identified in a development assessment table as self assessable that does not comply with the acceptable solutions of the applicable codes is taken to be code assessable (Note: this does not apply to a building assessment provision).
- Development identified in a development assessment table as self assessable or code assessable that exceeds the height limit for the site specified on Map 5.5 (Maroochydore PAC Master Planned Area Height of Buildings and Structures) is impact assessable except where the Sustainable Planning Regulation 2009 specifies a different level of assessment.

Defined Use RESIDENTIAL USE CLASS	Assessment Category 17	_Applicable Codes	
Accommodation building (Consistent use)	Code assessable	Maroochydore PAC Structure Plan Area Code	 Code for Assessment and Management of Acid Sulfate Soils Code for Integrated Water Management Code for Landscaping Design Code for Transport, Traffic and Parking Code for Waterways and Wetlands Design Code for Community Safety and Security Operational Works Code Code for the Siting and Design of Advertisements
Caretaker's residence (Consistent use)	Code assessable	 Maroochydore PAC Structure Plan Area Code Code for Caretaker's Residence 	 Code for Assessment and Management of Acid Sulfate Soils Code for Integrated Water Management Code for Landscaping Design Code for Transport, Traffic and Parking Code for Waterways and Wetlands Design Code for Community Safety and Security Operational Works Code Code for the Siting and Design of Advertisements
Community Residence (Consistent use)	Self Assessable	Community Residence Code	
Display home where associated with an accommodation building, multiple dwelling units or a retirement village. (Consistent use)	Code assessable	Maroochydore PAC Structure Plan	Code
 Home-based business where in premises which:- (a) require no building work or only minor building work to accommodate the use; and (b) does not involve any of the following uses/activities:- any form of vehicle repair/services; panel beating; vehicle detailing; spray painting; engine reconditioning or repair; wood working/manufacture involving the use of power tools; furniture manufacture; metal working; welding; dance studio/classes; or martial arts coaching. 	Self assessable	Code for Home-based Business	
Home-based business where not otherwise specified.	Code assessable	 Maroochydore PAC Structure Plan Area Code Code for Home-based Business 	 Code for Assessment and Management of Acid Sulfate Soils Code for Integrated Water

¹⁶ Under section 236 of the Sustainable Planning Act 2009 self assessable development must comply with applicable codes.
 ¹⁷ Applicants should note that building work may still be assessable under the Building Code of Australia and the Building Regulation 2006 (Note: building work that is a 'building assessment provision' is only assessable against the Building Regulation 2006)



7. MAROOCHYDORE NORTH PRECINCT

For self assessable development, only the acceptable solutions of applicable codes apply¹⁶.

1.

- Subject to Statement 3 immediately below, development identified in a development assessment table as self assessable that does not comply with the acceptable solutions of the applicable codes is taken to be code assessable (Note: this does not apply to a building assessment provision).
- Development identified in a development assessment table as self assessable or code assessable that exceeds the height limit for the site specified on Map 5.5 (Maroochydore PAC Master Planned Area Height of Buildings and Structures) is impact assessable except where the Sustainable Planning Regulation 2009 specifies a different level of assessment.

Defined Use	_Assessment Category ¹⁷	Applicable Codes	
		Plan Area Code Code for Retirement Villages and Residential Care Facilities	 Management of Acid Sulfate Soils Code for Integrated Water Management Code for Landscaping Design Code for Transport, Traffic and Parking Code for Waterways and Wetlands Design Code for Community Safety and Security Operational Works Code Code for the Siting and Design of Advertisements
All other defined uses in the Residential Use Class (Inconsistent use)	Impact assessable	 Maroochydore PAC Structure Plan A Maroochy Plan 2000 as applicable to 	
RURAL USE CLASS			
All defined uses in the Rural Use Class (Inconsistent use)	Impact assessable	 Maroochydore PAC Structure Plan A Maroochy Plan 2000 as applicable to 	
COMMERCIAL USE CLASS Art and craft centre where in premises which require no building work or only minor building work to accommodate the use.	Self assessable	S29.1 and S30.1)	Area Code (Section 2.5.3: S27.1, S27.2, sing (Element 7: A1.1, A1.2, A1.3 and
(Consistent use) Art and craft centre where not otherwise specified. (Consistent use)	Code assessable	Maroochydore PAC Structure Plan Area Code	 Code for Assessment and Management of Acid Sulfate Soils Code for Integrated Water Management Code for Landscaping Design Code for Transport, Traffic and Parking Code for Waste Management for Commercial and Community Uses Code for Wasterways and Wetlands Design Code for Community Safety and Security Operational Works Code Code for the Siting and Design of Advertisements
Convenience restaurant where not involving a drive through facility. (Consistent use)	Code assessable	Maroochydore PAC Structure Plan Area Code	 Code for Assessment and Management of Acid Sulfate Soils Code for Integrated Water Management Code for Landscaping Design Code for Outdoor Dining Areas Code for Transport, Traffic and Parking Code for Waste Management for Commercial and Community Uses Code for Waterways and Wetlands Design Code for Community Safety and Security Operational Works Code Code for the Siting and Design of Advertisements
Fast food store where in premises which require no building work or only minor building work to accommodate the use. (Consistent use)	Self assessable	S29.1 and S30.1) Code for Outdoor Dining Areas	Advertisements Area Code (Section 2.5.3: S27.1, S27.2, sing (Element 7: A1.1, A1.2, A1.3 and
Fast food store where not otherwise specified. (Consistent use)	Code assessable	 Maroochydore PAC Structure Plan Area Code 	 Code for Assessment and Management of Acid Sulfate Soils Code for Integrated Water

7. MAROOCHYDORE NORTH PRECINCT

- 1. For self assessable development, only the acceptable solutions of applicable codes apply¹⁶.
- Subject to Statement 3 immediately below, development identified in a development assessment table as self assessable that does not comply with the acceptable solutions of the applicable codes is taken to be code assessable (Note: this does not apply to a building assessment provision).
- Development identified in a development assessment table as self assessable or code assessable that exceeds the height limit for the site specified on Map 5.5 (Maroochydore PAC Master Planned Area Height of Buildings and Structures) is impact assessable except where the Sustainable Planning Regulation 2009 specifies a different level of assessment.

Defined Use	_Assessment Category ¹⁷	Applicable Codes
		Management Code for Landscaping Design Code for Outdoor Dining Areas Code for Transport, Traffic and Parking Code for Waste Management for Commercial and Community Uses Code for Waterways and Wetlands Design Code for Community Safety and Security Operational Works Code Code for the Siting and Design of Advertisements
Funeral parlour	Code assessable	 Maroochydore PAC Structure Plan Area Code Code for Assessment and Management of Acid Sulfate Soils Code for Integrated Water Management Code for Landscaping Design Code for Transport, Traffic and Parking Code for Waste Management for Commercial and Community Uses Code for Waterways and Wetlands Design Code for Community Safety and Security Operational Works Code Code for the Siting and Design of Advertisements
Market where conducted by a not- for-profit organisation on Council or public owned or controlled land (except where conducted more than 4 times a year). (Consistent use)	Self assessable	Code for Markets (Element 2: A1.1 - A1.9, A2.1 and Element 3)
Market where not otherwise specified.	Code assessable	 Code for Markets Code for Transport, Traffic and Parking Design Code for Community Safety and Security Code for Waste Management for Commercial and Community Uses Operational Works Code Code for the Siting and Design of Advertisements
Medical centre where in a premises which require no building work or only minor building work to accommodate the use. (Consistent use)	Self assessable	 Maroochydore PAC Structure Plan Area Code (Section 2.5.3: S27.1, S27.2, S29.1 and S30.1) Code for Transport, Traffic and Parking (Element 7: A1.1, A1.2, A1.3 and A2.1)
Medical Centre where not otherwise specified. (Consistent use)	Code assessable	 Maroochydore PAC Structure Plan Area Code Code for Assessment and Management of Acid Sulfate Soils Code for Integrated Water Management Code for Landscaping Design Code for Transport, Traffic and Parking Code for Waste Management for Commercial and Community Uses Code for Waterways and Wetlands Design Code for Community Safety and Security Operational Works Code Code for the Siting and Design of Advertisements
Office where in premises which require no building work or only minor building work to accommodate the use.	Self assessable	 Maroochydore PAC Structure Plan Area Code (Section 2.5.3: S27.1, S27.2, S29.1 and S30.1) Code for Transport, Traffic and Parking (Element 7: A1.1, A1.2, A1.3 and A2.1)

7. MAROOCHYDORE NORTH PRECINCT

- 1. For self assessable development, only the acceptable solutions of applicable codes apply¹⁶.
- Subject to Statement 3 immediately below, development identified in a development assessment table as self assessable that does not comply with the acceptable solutions of the applicable codes is taken to be code assessable (Note: this does not apply to a building assessment provision).
- Development identified in a development assessment table as self assessable or code assessable that exceeds the height limit for the site specified on Map 5.5 (Maroochydore PAC Master Planned Area Height of Buildings and Structures) is impact assessable except where the Sustainable Planning Regulation 2009 specifies a different level of assessment.

Defined Use	_Assessment Category ¹⁷	Applicable Codes
(Consistent use) Office where not otherwise specified. (Consistent use)	Code assessable	 Maroochydore PAC Structure Plan Area Code Code for Assessment and Management of Acid Sulfate Soils Code for Integrated Water Management Code for Landscaping Design Code for Transport, Traffic and Parking Code for Waste Management for Code for Wasterways and Wetlands Design Code for Community Safety and Security Operational Works Code Code for the Siting and Design
Restaurant where in premises which require no building work or only minor building work to accommodate the use. (Consistent use)	Self assessable	Advertisements Maroochydore PAC Structure Plan Area Code (Section 2.5.3: S27.1, S27.2 S29.1 and S30.1) Code for Outdoor Dining Areas Code for Transport, Traffic and Parking (Element 7: A1.1, A1.2, A1.3 and A2.1)
Restaurant where not otherwise specified. (Consistent use)	Code assessable	 Maroochydore PAC Structure Plan Area Code Code for Assessment and Management of Acid Sulfate Soils Code for Integrated Water Management Code for Landscaping Design Code for Outdoor Dining Area: Code for Transport, Traffic and Parking Code for Waste Management for Commercial and Community Uses Code for Waterways and Wetlands Design Code for Community Safety and Security Operational Works Code Code for the Siting and Design
 Shop where:- (a) in premises which require no building work or only minor building work to accommodate the use; and (b) each individual tenancy does not exceed a gross floor area of 450m². (Consistent use) 	Self assessable	 Advertisements Maroochydore PAC Structure Plan Area Code (Section 2.5.3: S27.1, S27.2 S29.1 and S30.1) Code for Transport, Traffic and Parking (Element 7: A1.1, A1.2, A1.3 and A2.1)
 (a) in premises which require building work (other than minor building work) to accommodate the use; and (b) each individual tenancy does not exceed a gross floor area of 450m². (Consistent use) 	Code assessable	 Maroochydore PAC Structure Plan Area Code Code for Assessment and Management of Acid Sulfate Soils Code for Integrated Water Management Code for Integrated Water Management Code for Transport, Traffic and Parking Code for Waste Management for Commercial and Community Uses Code for Waterways and Wetlands Design Code for Community Safety and Security Operational Works Code Code for the Siting and Design Advertisements
Shopping complex where each individual tenancy does not exceed a gross floor area of $450m^2$. (Consistent use)	Code assessable	 Maroochydore PAC Structure Plan Area Code Code for Assessment and Management of Acid Sulfate Soils Code for Integrated Water

7. MAROOCHYDORE NORTH PRECINCT

- 1. For self assessable development, only the acceptable solutions of applicable codes apply¹⁶.
- 2. Subject to Statement 3 immediately below, development identified in a development assessment table as self assessable that does not comply with the acceptable solutions of the applicable codes is taken to be code assessable (Note: this does not apply to a building assessment provision).
- Development identified in a development assessment table as self assessable or code assessable that exceeds the height limit for the site specified on Map 5.5 (Maroochydore PAC Master Planned Area Height of Buildings and Structures) is impact assessable except where the Sustainable Planning Regulation 2009 specifies a different level of assessment.

Planning Regulation 2009 spe Defined Use	ecifies a different level of assess Assessment Category ¹⁷	Applicable Codes
Veterinary clinic where in premises which require no building work or only minor	Self assessable	Management Code for Landscaping Design Code for Outdoor Dining Areas Code for Transport, Traffic and Parking Code for Waste Management for Commercial and Community Uses Code for Waste Management for Commercial and Community Uses Code for Waterways and Wetlands Design Code for Community Safety and Security Operational Works Code Code for the Siting and Design of Advertisements Maroochydore PAC Structure Plan Area Code (Section 2.5.3: S27.1, S27.2, S29.1 and S30.1) Code for Transport, Traffic and Parking (Element 7: A1.1, A1.2, A1.3 and
building work to accommodate the use.		A2.1)
(Consistent use) Veterinary Clinic where not otherwise specified. (Consistent use)	Code assessable	 Maroochydore PAC Structure Plan Area Code Code for Assessment and Management of Acid Sulfate Soils Code for Integrated Water Management Code for Integrated Water Management Code for Transport, Traffic and Parking Code for Waste Management for Commercial and Community Uses Code for Waterways and Wetlands Design Code for Community Safety and Security Operational Works Code Code for the Siting and Design of Advertisements
All other defined uses in the Commercial Use Class (Inconsistent use if Shop or Shopping complex where any individual tenancy exceeds a gross floor area of 450m ² , Garden	Impact assessable	 Maroochydore PAC Structure Plan Area Code Maroochy Plan 2000 as applicable to the Master Planned Area
Centre, Showroom) INDUSTRIAL USE CLASS		
All defined uses in the Industrial Use Class (Inconsistent use)	Impact assessable	 Maroochydore PAC Structure Plan Area Code Maroochy Plan 2000 as applicable to the Master Planned Area
COMMUNITY USES Child care centre where in premises which require no building work or only minor building work to accommodate the use. (Consistent use)	Self assessable	 Maroochydore PAC Structure Plan Area Code (Section 2.5.3: S27.1, S27.2, S29.1 and S30.1) Code for Child Care Centres (Element 1: A2.1, A2.2, Element 2: A1, A2.2 and A2.3) Code for Transport, Traffic and Parking (Element 7: A1.1, A1.2, A1.3 and A2.1)
Child care centre where not otherwise specified. (Consistent use)	Code assessable	 Maroochydore PAC Structure Plan Area Code Code for Child Care Centres Code for Assessment and Management of Acid Sulfate Soils Code for Transport, Traffic and Parking Code for Waste Management for Commercial and Community Uses Code for Waterways and Wetlands Design Code for Community Safety and Security

84

7. MAROOCHYDORE NORTH PRECINCT

- 1. For self assessable development, only the acceptable solutions of applicable codes apply¹⁶.
- Subject to Statement 3 immediately below, development identified in a development assessment table as self assessable that does not comply with the acceptable solutions of the applicable codes is taken to be code assessable (Note: this does not apply to a building assessment provision).
- Development identified in a development assessment table as self assessable or code assessable that exceeds the height limit for the site specified on Map 5.5 (Maroochydore PAC Master Planned Area Height of Buildings and Structures) is impact assessable except where the Sustainable Planning Regulation 2009 specifies a different level of assessment.

Defined Use	cifies a different level of assess Assessment Category ¹⁷	Applicable Codes	
			 Operational Works Code Code for the Siting and Design of Advertisements
Local utility (Consistent use)	Exempt	None Applicable	
Major utility where for underground high voltage sub transmission powerlines and associated transition structures. (Consistent use)	Exempt	None Applicable	
Major utility where for an electricity substation.(Consistent Use)	Code assessable	Maroochydore PAC Structure Plan Area Code	 Code for Assessment and Management of Acid Sulfate Soils Code for Integrated Water Management Code for Landscaping Design Code for Transport, Traffic and Parking Code for Waterways and Wetlands Design Code for Community Safety and Security Operational Works Code
Telecommunications facility (Medium Impact)	Code assessable	 Maroochydore PAC Structure Plan Area Code Code for Telecommunications Facilities 	 Code for Assessment and Management of Acid Sulfate Soils Code for Integrated Water Management Code for Landscaping Design Code for Transport, Traffic and Parking Code for Waterways and Wetlands Design Code for Community Safety and Security Operational Works Code Code for the Siting and Design of Advertisements
All other defined Community Uses	Impact assessable	 Maroochydore PAC Structure Plan Maroochy Plan 2000 as applicable 	n Area Code
(Inconsistent use) SPECIAL USES			
Church (Consistent use) Community meeting hall (Consistent use)	Code assessable Code assessable	Maroochydore PAC Structure Plan Area Code Maroochydore PAC Structure Plan Area Code Maroochydore PAC Structure Plan Area Code	 Code for Assessment and Management of Acid Sulfate Soils Code for Integrated Water Management Code for Landscaping Design Code for Transport, Traffic and Parking Code for Waterways and Wetlands Design Code for Community Safety and Security Operational Works Code Code for the Siting and Design of Advertisements Code for Assessment and Management of Acid Sulfate Soils Code for Integrated Water Management Code for Landscaping Design Code for Transport, Traffic and Parking
Educational establishment (<i>Consistent use</i>)	Code assessable	Maroochydore PAC Structure Plan Area Code	 Code for Waterways and Wetlands Design Code for Community Safety and Security Operational Works Code Code for the Siting and Design of Advertisements Code for Assessment and Management of Acid Sulfate Soils

Emergency services All other defined Special Uses RECREATIONAL USES Indoor recreation where:- (a) in premises which require no building work to accommodate the use; and (b) other than cinemas, theatres, licensed clubs and nightclubs.	Code assessable Impact assessable Self assessable	Maroochy Plan 20 Maroochydore PA S29.1and S30.1)	IC Structure Plan 2 000 as applicable t 1C Structure Plan	 Code for Integrated Water Management Code for Landscaping Design Code for Transport, Traffic and Parking Code for Waterways and Wetlands Design Code for Community Safety and Security Operational Works Code Code for the Siting and Design of Advertisements Code for Assessment and Management of Acid Sulfate Soils Code for Integrated Water Management Code for Integrated Water Management Code for Integrated Water Management Code for Transport, Traffic and Parking Code for Waterways and Wetlands Design Code for Community Safety and Security Operational Works Code Code for the Siting and Design of Advertisements
(Consistent use) Indoor recreation involving a use other than cinemas, theatres, licensed clubs and nightclubs. (Consistent use)	Code assessable	Maroochydore I Plan Area Code	PAC Structure	 Code for Assessment and Management of Acid Sulfate Soils Code for Integrated Water Management Code for Landscaping Design Code for Transport, Traffic and Parking Code for Waterways and Wetlands Design Code for Community Safety and Security Operational Works Code Code for the Siting and Design of Advertisements
Park (Consistent use)	Exempt	None applicable		
All other defined Recreational Uses	Impact assessable		1C Structure Plan A 200 as applicable t	Area Code to the Master Planned Area
OTHER USES		maroochy 1 iun 20		
All defined Other Uses	Impact assessable		1C Structure Plan 2 000 as applicable t	Area Code to the Master Planned Area
UNDEFINED USES Any use not defined in Section 3 (Interpretation) of Volume 1 of Maroochy Plan (Inconsistent use)	Impact assessable		1C Structure Plan 2 000 as applicable t	Area Code to the Master Planned Area

8. MAROOCHY BOULEVARD PRECINCT				
 For self assessable development, only the acceptable solutions of applicable codes apply¹⁸. Subject to Statement 3 immediately below, development identified in a development assessment table as self assessable that does not comply with the acceptable solutions of the applicable codes is taken to be code assessable (Note: this does not apply to a building assessment provision). Development identified in a development assessment table as self assessable that exceeds the height limit for the site specified on Map 5.5 (Maroochydore PAC Master Planned Area Height of Buildings and Structures) is impact assessable except where the <i>Sustainable Planning Regulation 2009</i> specifies a different level of assessment. 				
Defined Use	Assessment Category 19	_Applicable Codes		
RESIDENTIAL USE CLASS Accommodation building where located above ground storey. (Consistent use)	Code assessable	 Maroochydore PAC Structure Plan Area Code 	 Code for Assessment and Management of Acid Sulfate Soils Code for Integrated Water Management Code for Landscaping Design Code for Transport, Traffic and Parking Code for Waterways and Wetlands Design Code for Community Safety and Security Operational Works Code Code for the Siting and Design of Advertisements 	
Caretaker's residence (Consistent use)	Code assessable	 Maroochydore PAC Structure Plan Area Code Code for Caretaker's Residence 	 Code for Assessment and Management of Acid Sulfate Soils Code for Integrated Water Management Code for Landscaping Design Code for Transport, Traffic and Parking Code for Waterways and Wetlands Design Code for Community Safety and Security Operational Works Code Code for the Siting and Design of Advertisements 	
 Home-based business where in premises which:- (a) require no building work or only minor building work to accommodate the use; and (b) does not involve any of the following uses/activities:- any form of vehicle repair/services; panel beating; vehicle detailing; spray painting; engine reconditioning or repair; wood working/manufacture involving the use of power tools; furniture manufacture; metal working; welding; dance studio/classes; or martial arts coaching. 	Self assessable	Code for Home-based Business		
Home-based business where not otherwise specified.	Code assessable	 Maroochydore PAC Structure Plan Area Code Code for Home-based Business 	 Code for Assessment and Management of Acid Sulfate Soils Code for Integrated Water Management Code for Landscaping Design Code for Transport, Traffic and Parking Code for Waterways and 	

¹⁸ Under section 236 of the Sustainable Planning Act 2009 self assessable development must comply with applicable codes.
 ¹⁹ Applicants should note that building work may still be assessable under the Building Code of Australia and the Building Regulation 2006 (Note: building work that is a 'building assessment provision' is only assessable against the Building Regulation 2006).

1. For self assessable development	nt, only the acceptable solutions	of applicable codes apply ¹⁸ .	
 Subject to Statement 3 immediacceptable solutions of the app Development identified in a d Map 5.5 (Maroochydore PA) 	ately below, development ident licable codes is taken to be code evelopment assessment table as C Master Planned Area Hei	ified in a development assessment table as self e assessable (Note: this does not apply to a buil self assessable or code assessable that exceeds ght of Buildings and Structures) is impact	ding assessment provision). s the height limit for the site specified or
Defined Use	cifies a different level of assess Assessment Category ¹⁹	Applicable Codes	
			Wetlands Design Code for Community Safety and Security Operational Works Code Code for the Siting and Design of Advertisements
Institutional residence where located above ground storey. (Consistent use)	Code assessable	Maroochydore PAC Structure Plan Area Code	 Code for Assessment and Management of Acid Sulfate Soils Code for Integrated Water Management Code for Landscaping Design Code for Transport, Traffic and Parking Code for Waterways and Wetlands Design Code for Community Safety and Security Operational Works Code Code for the Siting and Design of Advertisements
Motel (Consistent use)	Code assessable	 Maroochydore PAC Structure Plan Area Code Code for the Development and Use of Motels 	 Code for Assessment and Management of Acid Sulfate Soils Code for Integrated Water Management Code for Landscaping Design Code for Transport, Traffic and Parking Code for Waterways and Wetlands Design Code for Community Safety and Security Operational Works Code Code for the Siting and Design of Advertisements
Multiple dwelling units where located above ground storey. (Consistent use)	Code assessable	Maroochydore PAC Structure Plan Area Code	 Or Auvernsements Code for Assessment and Management of Acid Sulfate Soils Code for Integrated Water Management Code for Landscaping Design Code for Transport, Traffic and Parking Code for Waterways and Wetlands Design Code for Community Safety and Security Operational Works Code Code for the Siting and Design of Advertisements
Residential care facility where located above ground storey. (Consistent use)	Code assessable	 Maroochydore PAC Structure Plan Area Code Code for Retirement Villages and Residential Care Facilities 	 Code for Assessment and Management of Acid Sulfate Soils Code for Integrated Water Management Code for Landscaping Design Code for Transport, Traffic and Parking Code for Waterways and Wetlands Design Code for Community Safety and Security Operational Works Code Code for the Siting and Design of Advertisements
Retirement village where located above ground storey. (Consistent use)	Code assessable	 Maroochydore PAC Structure Plan Area Code Code for Retirement Villages and Residential Care Facilities 	 Code for Assessment and Management of Acid Sulfate Soils Code for Integrated Water Management Code for Landscaping Design Code for Transport, Traffic and

	8 MABOOCH	V DOLL EVA DD DDECINIOT	
1. For self assessable developm	ent, only the acceptable solutions of	Y BOULEVARD PRECINCT	
		ied in a development assessment table as sel	f assessable that does not comply with the
5	<i>y</i> , 1	assessable (Note: this does not apply to a bu	1.5
-		elf assessable or code assessable that exceed	ē .
	AC Master Planned Area Heigh ecifies a different level of assessm	nt of Buildings and Structures) is impact	assessable except where the Sustainable
Defined Use	Assessment Category ¹⁹	Applicable Codes	
			Parking
			 Code for Waterways and
			Wetlands Design Code for Community
			Safety and Security
			 Operational Works Code
			 Code for the Siting and Design of Advertisements
			oj Auvertisemenis
All other defined uses in the	Impact assessable	 Maroochydore PAC Structure Plan 	n Area Code
Residential Use Class		 Maroochy Plan 2000 as applicable 	e to the Master Planned Area
(Inconsistent use) RURAL USE CLASS			
All defined uses in the Rural Use	Impact assessable	Maroochydore PAC Structure Plan	n Area Code
Class	1	 Maroochy Plan 2000 as applicable 	
(Consistent use)			
COMMERCIAL USE CLASS Art and craft centre where in	Self assessable	Maroochydore PAC Structure Plan	n Area Code (Section 2.5.3: S27.1, S27.2,
premises which require no		S29.1 and S30.1)	Threa Coue (Section 2.3.5. 527.1, 527.2,
building work or only minor			arking (Element 7: A1.1, A1.2, A1.3 and
building work to accommodate the use.		A2.1)	
(Consistent use)			
Art and craft centre where not	Code assessable	 Maroochydore PAC Structure 	• Code for Assessment and
otherwise specified. (Consistent use)		Plan Area Code	Management of Acid Sulfate Soils
(Consistent use)			 Code for Integrated Water
			Management
			Code for Landscaping Design
			 Code for Transport, Traffic and Parking
			 Code for Waste Management for
			Commercial and Community
			Uses Code for Waterways and
			- Code for waterways and Wetlands
			Design Code for Community
			Safety and Security
			 Operational Works Code Code for the Siting and Design
			of Advertisements
			-
Convenience restaurant where	Code assessable	 Maroochydore PAC Structure 	 Code for Assessment and Management of A aid Sulfate
not involving a drive through facility.		Plan Area Code	Management of Acid Sulfate Soils
(Consistent Use)			Code for Integrated Water
			Management
			 Code for Landscaping Design Code for Outdoor Dining Areas
			 Code for Outdoor Dining Areas Code for Transport, Traffic and
			Parking
			Code for Waste Management for
			Commercial and Community
			Uses Code for Waterways and
			Wetlands
			Design Code for Community
			Safety and Security Operational Works Code
			 Operational works Code Code for the Siting and Design
			of Advertisements
Fast food store where is not i	Salf accessable	Manualala D40.0 N	Anna Calle (Gaultan 2.5.2, 527.1, 527.2
Fast food store where in premises which require no building work or	Self assessable	 Maroochydore PAC Structure Plan S29.1 and S30.1) 	n Area Code (Section 2.5.3: S27.1, S27.2,
only minor building work to		 Code for Outdoor Dining Areas 	
accommodate the use.		Code for Transport, Traffic and Page	arking (Element 7: A1.1, A1.2, A1.3 and
(Consistent use)	Code assessable	A2.1)	- Colo Co. 4
Fast food store where not otherwise specified.	Coue assessable	 Maroochydore PAC Structure Plan Area Code 	 Code for Assessment and Management of Acid Sulfate
(Consistent use)			Soils
			Code for Integrated Water
			Management Code for Landscaping Design
l	1	1	Coue for Lunuscuping Design

8. MAROOCHY BOULEVARD PRECINCT For self assessable development, only the acceptable solutions of applicable codes apply¹⁸. 1. Subject to Statement 3 immediately below, development identified in a development assessment table as self assessable that does not comply with the 2. acceptable solutions of the applicable codes is taken to be code assessable (Note: this does not apply to a building assessment provision). 3. Development identified in a development assessment table as self assessable or code assessable that exceeds the height limit for the site specified on Map 5.5 (Maroochydore PAC Master Planned Area Height of Buildings and Structures) is impact assessable except where the Sustainable Planning Regulation 2009 specifies a different level of assessment Applicable Code Defined Us nt Cate Code for Outdoor Dining Areas Code for Transport, Traffic and Parking Code for Waste Management for Commercial and Community Uses Code for Waterways and Wetlands Design Code for Community Safety and Security **Operational Works Code** Code for the Siting and Design of Advertisements Code assessable **Funeral parlour** Maroochydore PAC Structure Code for Assessment and Plan Area Code Management of Acid Sulfate Soils Code for Integrated Water Management Code for Landscaping Design Code for Transport, Traffic and Parking Code for Waste Management for Commercial and Community Uses Code for Waterways and Wetlands Design Code for Community Safety and Security Operational Works Code Code for the Siting and Design of Advertisements Market where conducted by a not-Self assessable Code for Markets (Element 2: A1.1 – A1.9, A2.1 and Element 3) for-profit organisation on Council or public owned or controlled land (except where conducted more than 4 times a year). (Consistent use) Market where not otherwise Code assessable . Code for Markets specified. Code for Transport, Traffic and Parking Design Code for Community Safety and Security . Code for Waste Management for Commercial and Community Uses Operational Works Code Medical centre where in a Self assessable Maroochydore PAC Structure Plan Area Code (Section 2.5.3: S27.1, S27.2, . premises which require no S29.1 and S30.1) building work or only minor Code for Transport, Traffic and Parking (Element 7: A1.1, A1.2, A1.3 and building work to accommodate the A2.1) use. (Consistent use) Medical centre where Code assessable Maroochydore PAC Structure Code for Assessment and not otherwise specified. Plan Area Code Management of Acid Sulfate (Consistent use) Soils Code for Integrated Water Management Code for Landscaping Design Code for Transport, Traffic and Parking Code for Waste Management for Commercial and Community Uses Code for Waterways and Wetlands Design Code for Community Safety and Security **Operational Works Code** Code for the Siting and Design of Advertisements Office where in premises which require no building work or only Self assessable Maroochydore PAC Structure Plan Area Code (Section 2.5.3: S27.1, S27.2, S29.1 and S30.1) minor building work Code for Transport, Traffic and Parking (Element 7: A1.1, A1.2, A1.3 and to accommodate the use. A2.1) (Consistent use) Code assessable Maroochydore PAC Structure Office where not otherwise . Code for Assessment and

	8 MADOOCHV	7 DOLL EVADD DDECINCT	
	ent, only the acceptable solutions of		
		ed in a development assessment table as sel assessable (Note: this does not apply to a bu	
3. Development identified in a c	development assessment table as se	If assessable or code assessable that exceed	Is the height limit for the site specified on
	ecifies a different level of assessme	t of Buildings and Structures) is impact ent.	assessable except where the Sustainable
Defined Use	Assessment Category 19	Applicable Codes Plan Area Code	
specified. (Consistent use)		Fian Area Coae	Management of Acid Sulfate Soils Code for Integrated Water Management Code for Landscaping Design
			 Code for Transport, Traffic and Parking Code for Waste Management for Commercial and Community Uses
			 Code for Waterways and Wetlands Design Code for Community Safety and Security Operational Works Code Code for the Siting and Design
Restaurant where in premises which require no building work or only minor building work to accommodate the use.	Self assessable	S29.1 and S30.1) Code for Outdoor Dining Areas Code for Transport, Traffic and Pa	of Advertisements A Area Code (Section 2.5.3: S27.1, S27.2, Irking (Element 7: A1.1, A1.2, A1.3 and
(Consistent use) Restaurant where not otherwise specified. (Consistent use) Shop where:- (a) in premises which require no building work or only minor building work to accommodate the use; and (b) each individual tenancy does	Code assessable Self assessable	S29.1 and S30.1)	 Code for Assessment and Management of Acid Sulfate Soils Code for Integrated Water Management Code for Cutdoor Dining Areas Code for Outdoor Dining Areas Code for Transport, Traffic and Parking Code for Waste Management for Commercial and Community Uses Code for Waterways and Wetlands Design Code for Community Safety and Security Operational Works Code Code for the Siting and Design of Advertisements Area Code (Section 2.5.3: S27.1, S27.2, arking (Element 7: A1.1, A1.2, A1.3 and
(b) each marvada renancy aces not exceed a gross floor area of 450m ² . (Consistent use) Shop where:-	Code assessable	Managaladan DAC Structure	Code for Assessment and
 (a) in premises which require building work (other than minor building work) to accommodate the use; and (b) each individual tenancy does not exceed a gross floor area of 450m². (Consistent use) 		Maroochydore PAC Structure Plan Area Code	 Management of Acid Sulfate Soils Code for Integrated Water Management Code for Landscaping Design Code for Transport, Traffic and Parking Code for Waste Management for Commercial and Community Uses Code for Waterways and Wetlands Design Code for Community Safety and Security Operational Works Code Code for the Siting and Design of Advertisements
Shopping complex where each individual tenancy does not exceed a gross floor area of 450m ² . (Consistent use)	Code assessable	 Maroochydore PAC Structure Plan Area Code 	 Code for Assessment and Management of Acid Sulfate Soils Code for Integrated Water Management

	8 MAROOCHY	BOULEVARD PRECINCT	
1. For self assessable developme	ent, only the acceptable solutions of		
2. Subject to Statement 3 immed	liately below, development identifi	ed in a development assessment table as sel	
	-	assessable (Note: this does not apply to a bu If assessable or code assessable that exceed	
1	-	t of Buildings and Structures) is impact	0 1
Planning Regulation 2009 sp	ecifies a different level of assessme	ent.	····
Defined Use	Assessment Category 19	Applicable Codes	
			 Code for Landscaping Design Code for Outdoor Dining Areas
			Code for Transport, Traffic and
			Parking Code for Waste Management for
			<i>Commercial and Community</i>
			Uses
			 Code for Waterways and Wetlands
			 Design Code for Community
			Safety and Security
			 Operational Works Code Code for the Siting and Design
			of Advertisements
Showroom where each individual tenancy does not exceed a gross	Code assessable	 Maroochydore PAC Structure Plan Area Code 	 Code for Assessment and Management of Acid Sulfate
floor area of 3000m ² . (Consistent use)			Soils Code for Integrated Water
(Management
			Code for Landscaping Design
			 Code for Transport, Traffic and Parking
			Code for Waste Management for
			Commercial and Community Uses
			Code for Waterways and
			WetlandsDesign Code for Community
			Safety and Security
			Operational Works Code
			 Code for the Siting and Design of Advertisements
Veterinary clinic where in premises which require no	Self assessable	 Maroochydore PAC Structure Plan S29.1 and S30.1) 	a Area Code (Section 2.5.3: S27.1, S27.2,
building work or only minor			wrking (Element 7: A1.1, A1.2, A1.3 and
building work to accommodate the use.		A2.1)	
(Consistent use)			
Veterinary clinic where not otherwise specified.	Code assessable	 Maroochydore PAC Structure Plan Area Code 	 Code for Assessment and Management of Acid Sulfate
(Consistent use)		Fian Area Coae	Soils
			Code for Integrated Water
			Management Code for Landscaping Design
			 Code for Transport, Traffic and
			Parking Code for Waste Management for
			Commercial and Community
			Uses
			 Code for Waterways and Wetlands
			 Design Code for Community
			Safety and Security • Operational Works Code
			 Code for the Siting and Design
All others J-Carolina 1	Immost one h 1-	- 1/ 1/ 5/22	of Advertisements
All other defined uses in the Commercial Use Class	Impact assessable	 Maroochydore PAC Structure Plan Maroochy Plan 2000 as applicable 	
(Inconsistent use if:-			
(a) Shop or Shopping complex where any individual			
tenancy exceeds a gross			
floor area of 450m ² ; or (b) Showroom where any			
individual tenancy exceeds			
a gross floor area of 3000m²).			
INDUSTRIAL USE CLASS		I	
All other defined uses in the Industrial Use Class	Impact assessable	 Maroochydore PAC Structure Plan Maroochy Plan 2000 as applicable 	
(Inconsistent use)		 Maroochy Plan 2000 as applicable 	
COMMUNITY USES Child care centre where in	Self assessable	Maroochydore PAC Structure Play	Area Code (Section 2.5.2, 527.1, 527.2
premises which require no	5011 assessaUIC	- maroocnyaore rAC structure Plan	a Area Code (Section 2.5.3: S27.1, S27.2,

	0. N. I. D. O. O. C. M.		
	ent, only the acceptable solutions o	7 BOULEVARD PRECINCT f applicable codes apply ¹⁸ . ed in a development assessment table as sel	If assessable that does not comply with the
		assessable (Note: this does not apply to a bu	
-		If assessable or code assessable that exceed t of Buildings and Structures) is impact	ē î
	ecifies a different level of assessme		assessable except where the <i>Sustainable</i>
Defined Use	Assessment Category 19	Applicable Codes	
building work or only minor building work to accommodate the		S29.1 and S30.1) Code for Child Care Centres (Elen	nent 1: A2.1, A2.2, Element 2: A1, A2.2
use.		and A2.3)	
(Consistent use)		A2.1)	arking (Element 7: A1.1, A1.2, A1.3 and
Child care centre where not otherwise specified. (Consistent use)	Code assessable	 Maroochydore PAC Structure Plan Area Code Code for Child Care Centres Code for Assessment and Management of Acid Sulfate Soils 	 Code for Integrated Water Management Code for Landscaping Design Code for Transport, Traffic and Parking Code for Waste Management for Commercial and Community Uses Code for Waterways and Wetlands Design Code for Community Safety and Security Operational Works Code Code for the Siting and Design of Advertisements
Local utility	Exempt	 None Applicable 	oj nuvenisemenis
(Consistent use) Major utility where for	Exempt	 None Applicable 	
underground high voltage sub transmission powerlines and associated transition structures. (Consistent use)			
Major utility where for an electricity substation.	Code assessable	 Maroochydore PAC Structure Plan Area Code 	Code for Assessment and
(Consistent Use)			Management of Acid Sulfate Soils Code for Integrated Water Management Code for Landscaping Design Code for Transport, Traffic and Parking Code for Waterways and Wetlands Design Code for Community Safety and Security Operational Works Code
Telecommunications facility (Medium Impact)	Code assessable	 Maroochydore PAC Structure Plan Area Code Code for Telecommunications Facilities 	 Code for Assessment and Management of Acid Sulfate Soils Code for Integrated Water Management Code for Landscaping Design Code for Transport, Traffic and Parking Code for Waterways and Wetlands Design Code for Community Safety and Security Operational Works Code Code for the Siting and Design of Advertisements
All other defined Community Uses	Impact assessable	 Maroochydore PAC Structure Plan Maroochy Plan 2000 as applicable 	
SPECIAL USES	Code assess-the	- 11 5122	
Church (Consistent use)	Code assessable	Maroochydore PAC Structure Plan Area Code	 Code for Assessment and Management of Acid Sulfate Soils Code for Integrated Water Management Code for Landscaping Design Code for Transport, Traffic and Parking Code for Waterways and Wetlands Design Code for Community Safety and Security Operational Works Code
Community meeting hall	Code assessable	 Maroochydore PAC Structure 	 Code for Assessment and

-

	8 MAROOCHV	POLILEVADD DECINCT		
8. MAROOCHY BOULEVARD PRECINCT 5. For self assessable development, only the acceptable solutions of applicable codes apply ¹⁸ . Subject to Statement 3 immediately below, development identified in a development assessment table as self assessable that does not comply with the acceptable solutions of the applicable codes is taken to be code assessable (Note: this does not apply to a building assessment provision). Development identified in a development assessment table as self assessable that exceeds the height limit for the site specified on Map 5.5 (Maroochydore PAC Master Planned Area Height of Buildings and Structures) is impact assessable except where the <i>Sustainable Planning Regulation 2009</i> specifies a different level of assessment.				
Defined Use (Consistent use)	Assessment Category ¹⁹	Applicable Codes Plan Area Code	 Management of Acid Sulfate Soils Code for Integrated Water Management Code for Landscaping Design Code for Transport, Traffic and Parking Code for Waterways and Wetlands Design Code for Community Safety and Security Operational Works Code Code for the Siting and Design 	
Educational establishment (Consistent use)	Code assessable	 Maroochydore PAC Structure Plan Area Code 	of Advertisements Code for Assessment and Management of Acid Sulfate Soils Code for Integrated Water Management Code for Landscaping Design Code for Transport, Traffic and Parking Code for Waterways and Wetlands Design Code for Community Safety and Security Operational Works Code Code for the Siting and Design of Advertisements	
Emergency services	Code assessable	Maroochydore PAC Structure Plan Area Code	 Code for Assessment and Management of Acid Sulfate Soils Code for Integrated Water Management Code for Landscaping Design Code for Transport, Traffic and Parking Code for Waterways and Wetlands Design Code for Community Safety and Security Operational Works Code Code for the Siting and Design of Advertisements 	
All other defined Special Uses	Impact assessable	 Maroochydore PAC Structure Plan Maroochy Plan 2000 as applicable 	Area Code	
RECREATIONAL USES		· · · · · · ·		
Indoor recreation where:- (a) in premises which require no building work or only minor building work to accommodate the use; and (b) involving a use other than cinemas, theatres, licensed clubs and nightclubs. (Consistent use)	Self assessable	S29.1 and S30.1)	Area Code (Section 2.5.3: S27.1, S27.2, rking (Element 7: A1.1, A1.2, A1.3 and	
Indoor recreation where involving a use other than cinemas, theatres, licensed clubs and nightclubs. (Consistent use)	Code assessable	Maroochydore PAC Structure Plan Area Code	 Code for Assessment and Management of Acid Sulfate Soils Code for Integrated Water Management Code for Landscaping Design Code for Transport, Traffic and Parking Code for Waterways and Wetlands Design Code for Community Safety and Security Operational Works Code Code for the Siting and Design of Advertisements 	

8. MAROOCHY BOULEVARD PRECINCT

- 1. 2. For self assessable development, only the acceptable solutions of applicable codes apply¹⁸. Subject to Statement 3 immediately below, development identified in a development assessment table as self assessable that does not comply with the
- acceptable solutions of the applicable codes is taken to be code assessable (Note: this does not apply to a building assessment provision). 3.
- Development identified in a development assessment table as self assessable or code assessable that exceeds the height limit for the site specified on **Map 5.5 (Maroochydore PAC Master Planned Area Height of Buildings and Structures)** is impact assessable except where the *Sustainable Planning Regulation 2009* specifies a different level of assessment.

Defined Use	Assessment Category 19	Applicable Codes		
Park (Consistent use)	Exempt	None applicable		
All other defined Recreational Uses	Impact assessable	 Maroochydore PAC Structure Plan Area Code Maroochy Plan 2000 as applicable to the Master Planned Area 		
OTHER USES				
All defined Other Uses	Impact assessable	 Maroochydore PAC Structure Plan Area Code 		
		 Maroochy Plan 2000 as applicable to the Master Planned Area 		
UNDEFINED USES				
Any use not defined in Section 3	Impact assessable	 Maroochydore PAC Structure Plan Area Code 		
(Interpretation) of Volume 1 of	-	 Maroochy Plan 2000 as applicable to the Master Planned Area 		
Maroochy Plan				
(Inconsistent use)				

Subject to Statement 3 immed	nt, only the acceptable solutions of a iately below, development identifie	PARADE PRECINCT applicable codes apply ²⁰ . d in a development assessment table as sell sessable (Note: this does not apply to a buil	
3. Development identified in a d Map 5.5 (Maroochydore PA	evelopment assessment table as sel	f assessable or code assessable that exceed of Buildings and Structures) is impact	s the height limit for the site specified on
Defined Use RESIDENTIAL USE CLASS	Assessment Category ²¹	_Applicable Codes	
Accommodation building where located above ground store and on land east of Maud Street Canal. (Consistent use)	Code assessable	Maroochydore PAC Structure Plan Area Code	 Code for Assessment and Management of Acid Sulfate Soils Code for Integrated Water Management Code for Landscaping Design Code for Transport, Traffic and Parking Code for Waterways and Wetlands Design Code for Community Safety and Security Operational Works Code Code for the Siting and Design of Advertisements
Caretaker's residence (Consistent use)	Code assessable	 Maroochydore PAC Structure Plan Area Code Code for Caretaker's Residence 	 Code for Assessment and Management of Acid Sulfate Soils Code for Integrated Water Management Code for Landscaping Design Code for Transport, Traffic and Parking Code for Waterways and Wetlands Design Code for Community Safety and Security Operational Works Code Code for the Siting and Design of Advertisements
Display home where associated with an accommodation building, multiple dwelling units or a retirement village. (Consistent use)	Code assessable	Maroochydore PAC Structure Plan	
 Home-based business where in premises which:- (a) require no building work or only minor building work to accommodate the use; and (b) does not involve any of the following uses/activities:- any form of vehicle repair/services; panel beating; vehicle detailing; spray painting; engine reconditioning or repair; wood working/manufacture involving the use of power tools; furniture manufacture; metal working; welding; dance studio/classes; or martial arts coaching. 	Self assessable	Code for Home-based Business	
Home-based business where not otherwise specified.	Code assessable	 Maroochydore PAC Structure Plan Area Code Code for Home-based Business 	 Code for Assessment and Management of Acid Sulfate Soils Code for Integrated Water

²⁰ Under section 236 of the Sustainable Planning Act 2009 self assessable development must comply with applicable codes.
 ²¹ Applicants should note that building work may still be assessable under the Building Code of Australia and the Building Regulation 2006 (Note: building work that is a 'building assessment provision' is only assessable against the Building Regulation 2006).

9. PLAZA PARADE PRECINCT For self assessable development, only the acceptable solutions of applicable codes apply²⁰. Subject to Statement 3 immediately below, development identified in a development assessment table as self assessable that does not comply with the acceptable solutions of the applicable codes is taken to be code assessable (Note: this does not apply to a building assessment provision). Development identified in a development assessment table as self assessable that exceeds the height limit for the site specified on Map 5.5 (Maroochydore PAC Master Planned Area Height of Buildings and Structures) is impact assessable except where the Sustainable Planning Regulation 2009 specifies a different level of assessment. d Use Assessment Category²¹ Applicable Codes Management Code for Landscaping Design Code for Transport, Traffic and Parking Code for Waterways and Wet of Waterways and Wet of Structures

1.

2.

3.

Defined Use

Institutional residence where located above ground storey and on land east of Maud Canal. (Consistent use)	Code assessable	 Maroochydore PAC Structure Plan Area Code 	 For an analysis of the second secon
Motel	Code assessable	 Maroochydore PAC Structure 	 Code for Hansport, Hagte and Parking Code for Waterways and Wetlands Design Code for Community Safety and Security Operational Works Code Code for the Siting and Design of Advertisements Code for Assessment and
(Consistent use)		 Plan Area Code Code for the Development and Use of Motels 	 Management of Acid Sulfate Soils Code for Integrated Water Management Code for Landscaping Design Code for Transport, Traffic and Parking Code for Waterways and Wetlands Design Code for Community Safety and Security Operational Works Code Code for the Siting and Design of Advertisements
Multiple dwelling units where located above ground storey and on land east of Maud Canal. (Consistent use)	Code assessable	 Maroochydore PAC Structure Plan Area Code 	 Code for Assessment and Management of Acid Sulfate Soils Code for Integrated Water Management Code for Landscaping Design Code for Transport, Traffic and Parking Code for Waterways and Wetlands Design Code for Community Safety and Security Operational Works Code Code for the Siting and Design of Advertisements
Residential care facility where located above ground storey and on land east of Maud Canal. (Consistent use)	Code assessable	Code for Retirement Villages and Residential Care Facilities	 Code for Assessment and Management of Acid Sulfate Soils Code for Integrated Water Management Code for Landscaping Design Code for Transport, Traffic and Parking Code for Waterways and Wetlands Design Code for Community Safety and Security Operational Works Code Code for the Siting and Design of Advertisements
Retirement village where located above ground storey and on land	Code assessable	 Maroochydore PAC Structure Plan Area Code 	 Code for Assessment and Management of Acid Sulfate

9. PLAZA PARADE PRECINCT

- 1. For self assessable development, only the acceptable solutions of applicable codes apply²⁰.
- 2. Subject to Statement 3 immediately below, development identified in a development assessment table as self assessable that does not comply with the acceptable solutions of the applicable codes is taken to be code assessable (Note: this does not apply to a building assessment provision).
- Development identified in a development assessment table as self assessable or code assessable that exceeds the height limit for the site specified on Map 5.5 (Maroochydore PAC Master Planned Area Height of Buildings and Structures) is impact assessable except where the Sustainable Planning Regulation 2009 specifies a different level of assessment.

Defined Use	Assessment Category 21	Applicable Codes	
east of Maud Canal. (consistent use)		 Code for Retirement Villages and Residential Care Facilities 	Soils Code for Integrated Water Management Code for Landscaping Design Code for Transport, Traffic and Parking Code for Waterways and Wetlands Design Code for Community Safety and Security Operational Works Code Code for the Siting and Design of Advertisements
All other defined uses in the Residential Use Class (Inconsistent use)	Impact assessable	 Maroochydore PAC Structure Plan Maroochy Plan 2000 as applicable 	
RURAL USE CLASS			
All defined uses in the Rural Use Class (Inconsistent use)	Impact assessable	 Maroochydore PAC Structure Plan Maroochy Plan 2000 as applicable 	
COMMERCIAL USE CLASS			
Art and craft centre where in premises which require no building work or only minor building work to accommodate the use. (Consistent use)	Self assessable	S29.1 and S30.1)	n Area Code (Section 2.5.3: S27.1, S27.2, Irking (Element 7: A1.1, A1.2, A1.3 and
Art and craft centre where not otherwise specified. (Consistent use)	Code assessable	Maroochydore PAC Structure Plan Area Code	 Code for Assessment and Management of Acid Sulfate Soils Code for Integrated Water Management Code for Landscaping Design Code for Transport, Traffic and Parking Code for Waste Management for Commercial and Community Uses Code for Waste Management for Commercial and Community Uses Code for Waterways and Wetlands Design Code for Community Safety and Security Operational Works Code Code for the Siting and Design of Advertisements
Convenience restaurant where not involving a drive through facility. (Consistent use)	Code assessable	 Maroochydore PAC Structure Plan Area Code 	 Code for Assessment and Management of Acid Sulfate Soils Code for Integrated Water Management Code for Landscaping Design Code for Outdoor Dining Areas Code for Transport, Traffic and Parking Code for Waste Management for Commercial and Community Uses Code for Waterways and Wetlands Design Code for Community Safety and Security Operational Works Code Code for the Siting and Design of Advertisements
Fast food store where in premises which require no building work or only minor building work to accommodate the use. (Consistent use)	Self assessable	S29.1 and S30.1) Code for Outdoor Dining Areas	a Area Code (Section 2.5.3: S27.1, S27.2, urking (Element 7: A1.1, A1.2, A1.3 and
Fast food store where not otherwise specified. (Consistent use)	Code assessable	Maroochydore PAC Structure Plan Area Code	 Code for Assessment and Management of Acid Sulfate Soils Code for Integrated Water Management

9. PLAZA PARADE PRECINCT

- 1. For self assessable development, only the acceptable solutions of applicable codes apply²⁰.
- 2. Subject to Statement 3 immediately below, development identified in a development assessment table as self assessable that does not comply with the acceptable solutions of the applicable codes is taken to be code assessable (Note: this does not apply to a building assessment provision).
- Development identified in a development assessment table as self assessable or code assessable that exceeds the height limit for the site specified on Map 5.5 (Maroochydore PAC Master Planned Area Height of Buildings and Structures) is impact assessable except where the Sustainable Planning Regulation 2009 specifies a different level of assessment.

Defined Use	_Assessment Category ²¹	Applicable Codes	
			 Code for Landscaping Design Code for Outdoor Dining Areas Code for Transport, Traffic and Parking Code for Waste Management for Commercial and Community Uses Code for Waterways and Wetlands Design Code for Community Safety and Security Operational Works Code Code for the Siting and Design of Advertisements
Funeral parlour	Code assessable	Maroochydore PAC Structure Plan Area Code	 Code for Assessment and Management of Acid Sulfate Soils Code for Integrated Water Management Code for Landscaping Design Code for Transport, Traffic and Parking Code for Waste Management for Commercial and Community Uses Code for Waterways and Wetlands Design Code for Community Safety and Security Operational Works Code Code for the Siting and Design of Advertisements
Hotel (Consistent use)	Code assessable	 Maroochydore PAC Structure Plan Area Code 	 Code for Assessment and Management of Acid Sulfate Soils Code for Integrated Water Management Code for Landscaping Design Code for Transport, Traffic and Parking Code for Waste Management for Commercial and Community Uses Code for Waterways and Wetlands Design Code for Community Safety and Security Operational Works Code Code for the Siting and Design of Advertisements
Market where conducted by a not- for-profit organisation on Council or public owned or controlled land (except where conducted more than 4 times a year). (Consistent use)	Self assessable	Code for Markets (Element 2: A)	1.1 - A1.9, A2.1 and Element 3)
Market where not otherwise specified	Code assessable	 Code for Markets Code for Transport, Traffic and Parking Design Code for Community Safety and Security Code for Waste Management for Commercial and Community Uses Operational Works Code Code for the Siting and Design of Advertisements 	
Medical centre where in premises which require no building work or only minor building work to accommodate the use. (Consistent use)	Self assessable	 Code for the sting and Design of Advertisements Maroochydore PAC Structure Plan Area Code (Section 2.5.3: S27.1, S27.2, S29.1 and S30.1) Code for Transport, Traffic and Parking (Element 7: A1.1, A1.2, A1.3 and A2.1) 	
Medical Centre where not otherwise specified. (Consistent use)	Code assessable	 Maroochydore PAC Structure Plan Area Code 	 Code for Assessment and Management of Acid Sulfate Soils Code for Integrated Water Management Code for Landscaping Design

9. PLAZA PARADE PRECINCT

- 1. For self assessable development, only the acceptable solutions of applicable codes apply²⁰.
- Subject to Statement 3 immediately below, development identified in a development assessment table as self assessable that does not comply with the acceptable solutions of the applicable codes is taken to be code assessable (Note: this does not apply to a building assessment provision).
- Development identified in a development assessment table as self assessable or code assessable that exceeds the height limit for the site specified on Map 5.5 (Maroochydore PAC Master Planned Area Height of Buildings and Structures) is impact assessable except where the Sustainable Planning Regulation 2009 specifies a different level of assessment.

_Defined Use	_Assessment Category ²¹	Applicable Codes	
			 Code for Transport, Traffic and Parking Code for Waste Management for Commercial and Community Uses Code for Waterways and Wetlands Design Code for Community Safety and Security Operational Works Code Code for the Siting and Design of Advertisements
Office where in premises which require no building work or only minor building work to accommodate the use. (Consistent use)	Self assessable	S29.1 and S30.1)	llan Area Code (Section 2.5.3: S27.1, S27.2, Parking (Element 7: A1.1, A1.2, A1.3 and
Office where not otherwise specified. (Consistent use)	Code assessable	Maroochydore PAC Structure Plan Area Code	 Code for Assessment and Management of Acid Sulfate Soils Code for Integrated Water Management Code for Landscaping Design Code for Transport, Traffic and Parking Code for Waste Management for Commercial and Community Uses Code for Waterways and Wetlands Design Code for Community Safety and Security Operational Works Code Code for the Siting and Design of Advertisements
Restaurant where in premises which require no building work or only minor building work to accommodate the use. (Consistent use)	Self assessable	S29.1 and S30.1) Code for Outdoor Dining Areas	Plan Area Code (Section 2.5.3: S27.1, S27.2,
Restaurant where not otherwise specified. (Consistent use)	Code assessable	Maroochydore PAC Structure Plan Area Code	 Code for Assessment and Management of Acid Sulfate Soils Code for Integrated Water Management Code for Landscaping Design Code for Outdoor Dining Areas Code for Transport, Traffic and Parking Code for Waste Management for Commercial and Community Uses Code for Waterways and Wetlands Design Code for Community Safety and Security Operational Works Code Code for the Siting and Design of Advertisements
 Shop where:- (a) in premises which require no building work or only minor building work to accommodate the use; and (b) each individual tenancy does not exceed a gross floor area of 450m². (Consistent use) 	Self assessable	S29.1 and S30.1)	lan Area Code (Section 2.5.3: S27.1, S27.2, Parking (Element 7: A1.1, A1.2, A1.3 and
(a) in premises which require building work (other than minor building work) to accommodate the use; and	Code assessable	Maroochydore PAC Structure Plan Area Code	 Code for Assessment and Management of Acid Sulfate Soils Code for Integrated Water Management

9. PLAZA PARADE PRECINCT 1. For self assessable development, only the acceptable solutions of applicable codes apply ²⁰ .					
2. Subject to Statement 3 immediately below, development identified in a development assessment table as self assessable that does not comply with the acceptable solutions of the applicable codes is taken to be code assessable (Note: this does not apply to a building assessment provision).					
3. Development identified in a c					
	AC Master Planned Area Heigh ecifies a different level of assessmer	at of Buildings and Structures) is impact at.	assessable except where the Sustainable		
Defined Use	Assessment Category 21	Applicable Codes			
(b) each individual tenancy does not exceed a gross floor area of 450m ² .			 Code for Landscaping Design Code for Transport, Traffic and Parking 		
(Consistent use)			 Code for Waste Management for Commercial and Community Uses Code for Waterways and Wetlands Design Code for Community Safety and Security Operational Works Code Code for the Siting and Design of Advertisements 		
Shopping complex where each individual tenancy does not exceed a gross floor area of 450m ² . (Consistent use)	Code assessable	Maroochydore PAC Structure Plan Area Code	 Code for Assessment and Management of Acid Sulfate Soils Code for Integrated Water Management Code for Outdoor Dining Areas Code for Outdoor Dining Areas Code for Transport, Traffic and Parking Code for Waste Management for Commercial and Community Uses Code for Waterways and Wetlands Design Code for Community Safety and Security Operational Works Code Code for the Siting and Design of Advertisements 		
Veterinary clinic where in premises which require no building work or only minor building work to accommodate the use. (Consistent use)	Self assessable	S29.1 and S30.1)	Area Code (Section 2.5.3: S27.1, S27.2, rking (Element 7: A1.1, A1.2, A1.3 and		
Veterinary clinic where not otherwise specified. (Consistent use)	Code assessable	 Maroochydore PAC Structure Plan Area Code 	 Code for Assessment and Management of Acid Sulfate Soils Code for Integrated Water Management Code for Landscaping Design Code for Transport, Traffic and Parking Code for Waste Management for Commercial and Community Uses Code for Waterways and Wetlands Design Code for Community Safety and Security Operational Works Code Code for the Siting and Design of Advertisements 		
All other defined uses in the Commercial Use Class (Inconsistent use)	Impact assessable	 Maroochydore PAC Structure Plan Maroochy Plan 2000 as applicable 			
INDUSTRIAL USE CLASS All other defined uses in the	Impact assessable	Maroochudora PAC Structure Di	Araa Coda		
Industrial Use Class	mpact assessable	 Maroochydore PAC Structure Plan Maroochy Plan 2000 as applicable 			
(Inconsistent use) COMMUNITY USES					
Child care centre where in	Self assessable	 Maroochydore PAC Structure Plan 	Area Code (Section 2.5.3: S27.1, S27.2,		
premises which require no building work or only minor building work to accommodate the use. (Inconsistant use)		 S29.1 and S30.1) Code for Child Care Centres (Element 1: A2.1, A2.2, Element 2: A1, A2.2 and A2.3) Code for Transport, Traffic and Parking (Element 7: A1.1, A1.2, A1.3 and 			
(Inconsistent use) Child care centre where not	Code assessable	A2.1) Maroochydore PAC Structure	Code for Integrated Water		
otherwise specified. (Consistent use)		Plan Area Code Code for Child Care Centres Code for Assessment and	Management Code for Landscaping Design		

1 72 16 11 1		A PARADE PRECINCT	
 Subject to Statement 3 immediacceptable solutions of the ap. Development identified in a comparison Map 5.5 (Maroochydore P. 	plicable codes is taken to be code a levelopment assessment table as s	ied in a development assessment table as sel assessable (Note: this does not apply to a buil elf assessable or code assessable that excee ht of Buildings and Structures) is impact	ding assessment provision). ds the height limit for the site specified on
Defined Use	Assessment Category ²¹	Applicable Codes	
		Management of Acid Sulfate Soils	 Code for Transport, Traffic and Parking Code for Waste Management for Commercial and Community Uses Code for Waterways and Wetlands Design Code for Community Safety and Security Operational Works Code Code for the Siting and Design of Advertisements
Local utility (Consistent use)	Exempt	 None Applicable 	
Major utility where for underground high voltage sub transmission powerlines and associated transition structures. (Consistent use)	Exempt	 None Applicable 	
Major utility where for an electricity substation.(Consistent Use)	Code assessable	Maroochydore PAC Structure Plan Area Code	 Code for Assessment and Management of Acid Sulfate Soils Code for Integrated Water Management Code for Landscaping Design Code for Transport, Traffic and Parking Code for Waterways and Wetlands Design Code for Community Safety and Security Operational Works Code
Telecommunications facility (Medium Impact)	Code assessable	 Maroochydore PAC Structure Plan Area Code Code for Telecommunications Facilities 	 Code for Assessment and Management of Acid Sulfate Soils Code for Integrated Water Management Code for Landscaping Design Code for Transport, Traffic and Parking Code for Waterways and Wetlands Design Code for Community Safety and Security Operational Works Code Code for the Siting and Design of Advertisements
All other defined Community Uses	Impact assessable	 Maroochydore PAC Structure Plan Maroochy Plan 2000 as applicable 	
SPECIAL USES	·		
Church (Consistent use)	Code assessable	Maroochydore PAC Structure Plan Area Code	 Code for Assessment and Management of Acid Sulfate Soils Code for Integrated Water Management Code for Landscaping Design Code for Transport, Traffic and Parking Code for Waterways and Wetlands Design Code for Community Safety and Security Operational Works Code Code for the Siting and Design of Advertisements
Community meeting hall (Consistent use)	Code assessable	Maroochydore PAC Structure Plan Area Code	 Code for Assessment and Management of Acid Sulfate Soils Code for Integrated Water Management Code for Landscaping Design Code for Transport. Traffic and

9. PLAZA PARADE PRECINCT For self assessable development, only the acceptable solutions of applicable codes apply20. 1. Subject to Statement 3 immediately below, development identified in a development assessment table as self assessable that does not comply with the 2. acceptable solutions of the applicable codes is taken to be code assessable (Note: this does not apply to a building assessment provision). 3. Development identified in a development assessment table as self assessable or code assessable that exceeds the height limit for the site specified on Map 5.5 (Maroochydore PAC Master Planned Area Height of Buildings and Structures) is impact assessable except where the Sustainable Planning Regulation 2009 specifies a different level of assessment Applicable Codes Defined Us ment Cate Parking Code for Waterways and Wetlands Design Code for Community Safety and Security Operational Works Code Code for the Siting and Design of Advertisements Educational establishment Code assessable Maroochydore PAC Structure Code for Assessment and (Consistent use) Plan Area Code Management of Acid Sulfate Soils . Code for Integrated Water Management Code for Landscaping Design Code for Transport, Traffic and Parking Code for Waterways and Wetlands Design Code for Community Safety and Security Operational Works Code Code for the Siting and Design of Advertisements Code assessable Maroochydore PAC Structure **Emergency** services Code for Assessment and Plan Area Code Management of Acid Sulfate Soils Code for Integrated Water Management Code for Landscaping Design Code for Transport, Traffic and Parking Code for Waterways and Wetlands Design Code for Community Safety and Security Operational Works Code Code for the Siting and All other defined Special Uses Impact assessable Maroochydore PAC Structure Plan Area Code . Maroochy Plan 2000 as applicable to the Master Planned Area **RECREATIONAL USES** Indoor recreation where:-Self assessable Maroochydore PAC Structure Plan Area Code (Section 2.5.3: S27.1, S27.2, in premises which require no (a) S29.1 and S30.1) building work or only minor Code for Transport, Traffic and Parking (Element 7: A1.1, A1.2, A1.3 and building work A2.1) accommodate the use; and (b) involving a use other than cinemas, theatres, licensed clubs and nightclubs. (Consistent use) Indoor recreation where not Code assessable Maroochydore PAC Structure Code for Assessment and otherwise specified. Plan Area Code Management of Acid Sulfate (Consistent use) Soils Code for Integrated Water Management Code for Landscaping Design Code for Transport, Traffic and Parking Code for Waterways and Wetlands Design Code for Community

.

.

.

None applicable

Exempt

Impact assessable

Impact assessable

Park

(Consistent use) All other Recreational Uses

OTHER USES All defined Other Uses

UNDEFINED USES

Maroochy Plan 2000 as applicable to the Master Planned Area

Maroochy Plan 2000 as applicable to the Master Planned Area

Maroochydore PAC Structure Plan Area Code

Maroochvdore PAC Structure Plan Area Code

Safety and Security Operational Works Code Code for the Siting and Design of

Advertisements

		9. PLAZ	ZA PARADE PRECINCT		
1.	I. For self assessable development, only the acceptable solutions of applicable codes $apply^{20}$.				
2.	2. Subject to Statement 3 immediately below, development identified in a development assessment table as self assessable that does not comply with the acceptable solutions of the applicable codes is taken to be code assessable (Note: this does not apply to a building assessment provision).				
3.					
Defi	Defined Use Assessment Category ²¹ Applicable Codes				
Any	Any use not defined in Section 3 Impact assessable Maroochydore PAC Structure Plan Area Code		 Maroochydore PAC Structure Plan Area Code 		
(Inte	(Interpretation) of Volume 1 of • Maroochy Plan 2000 as applicable to the Master Planned Area		 Maroochy Plan 2000 as applicable to the Master Planned Area 		
Mar	Maroochy Plan				
(Ince	(Inconsistent use)				

10. SUNSHINE PLAZA PRECINCT (MASTER PLAN UNIT)				
 For self assessable development, only the acceptable solutions of applicable codes apply²². Subject to Statement 3 immediately below, development identified in a development assessment table as self assessable that does not comply with the acceptable solutions of the applicable codes is taken to be code assessable (Note: this does not apply to a building assessment provision). Development identified in a development assessment table as self assessable that exceeds the height limit for the site specified on Map 5.5 (Maroochydore PAC Master Planned Area Height of Buildings and Structures) is impact assessable except where the <i>Sustainable Planning Regulation 2009</i> specifies a different level of assessment. Defined Use Assessment Category ²³ Applicable Codes 				
RESIDENTIAL USE CLASS	Assessment Category	Applicable Codes		
Accommodation building where located above ground storey. (Consistent use)	Code assessable	 Maroochydore PAC Structure Plan Area Code 	 Code for Assessment and Management of Acid Sulfate Soils Code for Integrated Water Management Code for Landscaping Design Code for Transport, Traffic and Parking Code for Waterways and Wetlands Design Code for Community Safety and Security Operational Works Code Code for the Siting and Design of Advertisements 	
Caretaker's residence (Consistent use)	Code assessable	 Maroochydore PAC Structure Plan Area Code Code for Caretaker's Residence 	 Code for Assessment and Management of Acid Sulfate Soils Code for Integrated Water Management Code for Landscaping Design Code for Transport, Traffic and Parking Code for Waterways and Wetlands Design Code for Community Safety and Security Operational Works Code Code for the Siting and Design of Advertisements 	
Display home where associated with an accommodation building, multiple dwelling units or a retirement village. (Consistent use)	Code assessable	Maroochydore PAC Structure Plan C	ode	
 Home-based business where in premises which:- (a) require no building work or only minor building work to accommodate the use; and (b) does not involve any of the following uses/activities:- any form of vehicle repair/services; panel beating; vehicle detailing; spray painting; engine reconditioning or repair; wood working/manufacture involving the use of power tools; furniture manufacture; metal working; welding; dance studio/classes; or martial arts coaching. (Consistent use) 	Self assessable Code assessable	Code for Home-based Business Code for Home-based Business Maroochydore PAC Structure Plan Area Code	Code for Assessment and Management of Acid Sulfate Soils	
otherwise specified.		Area Code • Code for Home-based Business	 Management of Acid Sulfate Soils Code for Integrated Water Management Code for Landscaping Design Code for Transport, Traffic and Parking Code for Waterways and Wetlands 	

²² Under section 236 of the Sustainable Planning Act 2009 self assessable development must comply with applicable codes.
 ²³ Applicants should note that building work may still be assessable under the Building Code of Australia and the Building Regulation 2006 (Note: building work that is a 'building assessment provision' is only assessable against the Building Regulation 2006).

10. SUNSHINE PLAZA PRECINCT (MASTER PLAN UNIT)			
 Subject to Statement 3 immer acceptable solutions of the ar Development identified in a Map 5.5 (Maroochydore P Planning Regulation 2009 sp 	ent, only the acceptable solutions diately below, development identi plicable codes is taken to be code development assessment table as a AC Master Planned Area Heig ecifies a different level of assessn	of applicable codes apply ²² . fied in a development assessment table as self assessable (Note: this does not apply to a bui self assessable or code assessable that exceed ht of Buildings and Structures) is impact nent.	lding assessment provision). s the height limit for the site specified on
Defined Use	Assessment Category ²³	_Applicable Codes	
			 Design Code for Community Safety and Security Operational Works Code Code for the Siting and Design of Advertisements
Institutional residence where located above ground storey (Consistent use)	Code assessable	 Maroochydore PAC Structure Plan Area Code 	 Code for Assessment and Management of Acid Sulfate Soils Code for Integrated Water Management Code for Landscaping Design Code for Transport, Traffic and Parking Code for Waterways and Wetlands Design Code for Community Safety and Security Operational Works Code Code for the Siting and Design of Advertisements
Motel (Consistent use)	Code assessable	 Maroochydore PAC Structure Plan Area Code Code for the Development and Use of Motels 	 Code for Assessment and Management of Acid Sulfate Soils Code for Integrated Water Management Code for Landscaping Design Code for Transport, Traffic and Parking Code for Waterways and Wetlands Design Code for Community Safety and Security Operational Works Code Code for the Siting and Design of Advertisements
Multiple dwelling units where located above ground storey. (Consistent use)	Code assessable	Maroochydore PAC Structure Plan Area Code	 Code for Assessment and Management of Acid Sulfate Soils Code for Integrated Water Management Code for Landscaping Design Code for Transport, Traffic and Parking Code for Waterways and Wetlands Design Code for Community Safety and Security Operational Works Code Code for the Siting and Design of Advertisements
Residential care facility where located above ground storey. (Consistent use)	Code assessable	 Maroochydore PAC Structure Plan Area Code Code for Retirement Villages and Residential Care Facilities 	 Code for Assessment and Management of Acid Sulfate Soils Code for Integrated Water Management Code for Landscaping Design Code for Transport, Traffic and Parking Code for Waterways and Wetlands Design Code for Community Safety and Security Operational Works Code Code for the Siting and Design of Advertisements
Retirement village where located above ground storey. (Consistent use)	Code assessable	 Maroochydore PAC Structure Plan Area Code Code for Retirement Villages and Residential Care Facilities 	 Code for Assessment and Management of Acid Sulfate Soils Code for Integrated Water Management Code for Landscaping Design Code for Transport, Traffic and Parking Code for Waterways and Wetlands Design Code for Community Safety and Security

10. SUNSHINE PLAZA PRECINCT (MASTER PLAN UNIT)				
 For self assessable development, only the acceptable solutions of applicable codes apply²². Subject to Statement 3 immediately below, development identified in a development assessment table as self assessable that does not comply with the acceptable solutions of the applicable codes is taken to be code assessable (Note: this does not apply to a building assessment provision). Development identified in a development assessment table as self assessable (Note: this does not apply to a building assessment provision). Development identified in a development assessment table as self assessable or code assessable that exceeds the height limit for the site specified on Map 5.5 (Maroochydore PAC Master Planned Area Height of Buildings and Structures) is impact assessable except where the <i>Sustainable Planning Regulation 2009</i> specifies a different level of assessment. 				
Defined Use	Assessment Category ²³	Applicable Codes		
			 Operational Works Code Code for the Siting and Design of Advertisements 	
All other defined uses in the Residential Use Class (Inconsistent use)	Impact assessable	 Maroochydore PAC Structure Plan Ard Maroochy Plan 2000 as applicable to t 		
RURAL USE CLASS				
All defined uses in the Rural Use Class (Inconsistent use)	Impact assessable	 Maroochydore PAC Structure Plan Ard Maroochy Plan 2000 as applicable to t 		
COMMERCIAL USE CLASS				
Art and craft centre where in premises which require no building work or only minor building work to accommodate the use. (Consistent use)	Self assessable	 Maroochydore PAC Structure Plan Ard S29.1 and S30.1) Code for Transport, Traffic and Parkin A2.1) 		
Art and craft centre where not otherwise specified. (Consistent use)	Code assessable	 Maroochydore PAC Structure Plan Area Code 	 Code for Assessment and Management of Acid Sulfate Soils Code for Integrated Water Management Code for Landscaping Design Code for Transport, Traffic and Parking Code for Waste Management for Commercial and Community Uses Code for Waterways and Wetlands Design Code for Community Safety and Security Operational Works Code Code for the Siting and Design of Advertisements 	
Convenience restaurant where not involving a drive through facility. (Consistent use)	Code assessable	 Maroochydore PAC Structure Plan Area Code 	 Code for Assessment and Management of Acid Sulfate Soils Code for Integrated Water Management Code for Landscaping Design Code for Outdoor Dining Areas Code for Transport, Traffic and Parking Code for Waste Management for Commercial and Community Uses Code for Waterways and Wetlands Design Code for Community Safety and Security Operational Works Code Code for the Siting and Design of Advertisements 	
Fast food store where in a premises which require no building work or only minor building work to accommodate the use. (Consistent use)	Self assessable	 Maroochydore PAC Structure Plan Ard S29.1 and S30.1) Code for Outdoor Dining Areas Code for Transport, Traffic and Parkin A2.1) 		
Fast food store where not otherwise specified. (Consistent use)	Code assessable	 Maroochydore PAC Structure Plan Area Code 	 Code for Assessment and Management of Acid Sulfate Soils Code for Integrated Water Management Code for Landscaping Design Code for Outdoor Dining Areas Code for Transport, Traffic and Parking Code for Waste Management for Commercial and Community Uses Code for Waterways and Wetlands Design Code for Community Safety and Security Operational Works Code Code for the Siting and Design of Advertisements 	

10. SUNSHINE PLAZA PRECINCT (MASTER PLAN UNIT) 1. For self assessable development, only the acceptable solutions of applicable codes apply ²² .				
 For sen assessable development, only the acceptable solutions of applicable codes apply . Subject to Statement 3 immediately below, development identified in a development table as self assessable that does not comply with the acceptable solutions of the applicable codes is taken to be code assessable (Note: this does not apply to a building assessment provision). Development identified in a development assessment table as self assessable or code assessable that exceeds the height limit for the site specified on Map 5.5 (Maroochydore PAC Master Planned Area Height of Buildings and Structures) is impact assessable except where the Sustainable Planning Regulation 2009 specifies a different level of assessment. 				
Defined Use	Assessment Category 23	Applicable Codes	_	
Funeral parlour	Code assessable	Maroochydore PAC Structure Plan Area Code	 Code for Assessment and Management of Acid Sulfate Soils Code for Integrated Water Management Code for Landscaping Design Code for Vaste Management for Commercial and Community Uses Code for Waste Management for Conmercial and Community Uses Code for Waterways and Wetlands Design Code for Community Safety and Security Operational Works Code Code for the Siting and Design of Advertisements 	
Hotel (Consistent use)	Code assessable	Maroochydore PAC Structure Plan Area Code	 Code for Assessment and Management of Acid Sulfate Soils Code for Integrated Water Management Code for Landscaping Design Code for Transport, Traffic and Parking Code for Waste Management for Commercial and Community Uses Code for Waterways and Wetlands Design Code for Community Safety and Security Operational Works Code Code for the Siting and Design of Advertisements 	
Market where conducted by a not- for-profit organisation on Council or public owned or controlled land (except where conducted more than 4 times a year). (Consistent use)	Self assessable	Code for Markets (Element 2: Al.1 - A	AI.9, A2.1 and Element 3)	
Market where not otherwise specified.	Code assessable	 Code for Markets Code for Transport, Traffic and Parki Design Code for Community Safety an Code for Waste Management for Com Operational Works Code Code for the Siting and Design of Adv 	d Security mercial and Community Uses	
Medical centre where in premises which require no building work or only minor building work to accommodate the use. (Consistent use)	Self assessable	 Maroochydore PAC Structure Plan Ar S29.1 and S30.1) Code for Transport, Traffic and Parki A2.1) 	rea Code (Section 2.5.3: S27.1, S27.2,	
Medical Centre where not otherwise specified. (Consistent use)	Code assessable	 Maroochydore PAC Structure Plan Area Code 	 Code for Assessment and Management of Acid Sulfate Soils Code for Integrated Water Management Code for Landscaping Design Code for Transport, Traffic and Parking Code for Waste Management for Commercial and Community Uses Code for Wasterways and Wetlands Design Code for Community Safety and Security Operational Works Code Code for the Siting and Design of Advertisements 	
Office where in premises which require no building work or only minor building work to accommodate the use. (Consistent use)	Self assessable	 Maroochydore PAC Structure Plan Ar S29.1 and S30.1) Code for Transport, Traffic and Parki A2.1) 		
Office where not otherwise specified. (Consistent use)	Code assessable	 Maroochydore PAC Structure Plan Area Code 	 Code for Assessment and Management of Acid Sulfate Soils Code for Integrated Water 	

		PRECINCT (MASTER PLAN UNIT)	
 Subject to Statement 3 immed acceptable solutions of the app Development identified in a dev 	licable codes is taken to be code as velopment assessment table as self aster Planned Area Height of B	applicable codes apply ²² . ed in a development assessment table as self ssessable (Note: this does not apply to a buildin assessable or code assessable that exceeds the aildings and Structures) is impact assessable	ng assessment provision). e height limit for the site specified on Map
Defined Use	Assessment Category 23	Applicable Codes	
			 Management Code for Landscaping Design Code for Transport, Traffic and Parking Code for Waste Management for Commercial and Community Uses Code for Waterways and Wetlands Design Code for Community Safety and Security Operational Works Code Code for the Siting and Design of Advertisements
Restaurant where in premises	Self assessable	Maroochydore PAC Structure Plan Art	
 which:- (a) require no building work or only minor building work to accommodate the use; or (b) being on Lot 60 RP 862779, Lot 61 CP 816941, Lot 63 RP 866871 & Lot 8 RP 181890 and in accordance with the Order in Council dated 20 February 1992. (Consistent use) 		 S29.1 and S30.1) Code for Outdoor Dining Areas Code for Transport, Traffic and Parkin A2.1) 	ng (Element 7: A1.1, A1.2, A1.3 and
Restaurant where not otherwise specified. (Consistent use)	Code assessable	 Maroochydore PAC Structure Plan Area Code 	 Code for Assessment and Management of Acid Sulfate Soils Code for Integrated Water Management Code for Landscaping Design Code for Outdoor Dining Areas Code for Outdoor Dining Areas Code for Waste Management for Commercial and Community Uses Code for Waterways and Wetlands Design Code for Community Safety and Security Operational Works Code Code for the Siting and Design of Advertisements
 Shop where:- (a) in premises which require no building work or only minor building work to accommodate the use; and (b) each individual tenancy does not exceed a gross floor area of 2500m². (Consistent use) 	Self assessable	 Maroochydore PAC Structure Plan Art S29.1 and S30.1) Code for Transport, Traffic and Parkin A2.1) 	
 Shop where:- (a) in premises which require building work (other than minor building work) to accommodate the use; and (b) each individual tenancy does not exceed a gross floor area of 2500m². (Consistent use) 	Code assessable	Maroochydore PAC Structure Plan Area Code	 Code for Assessment and Management of Acid Sulfate Soils Code for Integrated Water Management Code for Landscaping Design Code for Transport, Traffic and Parking Code for Waste Management for Commercial and Community Uses Code for Waterways and Wetlands Design Code for Community Safety and Security Operational Works Code Code for the Siting and Design of Advertisements
Shopping complex where:- (a) in premises which require no building work or only minor building work to accommodate the use; and (b) each individual tenancy does not exceed a gross floor area of 2500m ² ; or	Self assessable	 Maroochydore PAC Structure Plan Art S29.1 and S30.1) Code for Transport, Traffic and Parkin A2.1) 	ea Code (Section 2.5.3: S27.1, S27.2,

10. SUNSHINE PLAZA PRECINCT (MASTER PLAN UNIT)				
 Subject to Statement 3 immediacceptable solutions of the app Development identified in a dev 	t, only the acceptable solutions of iately below, development identifi- ticable codes is taken to be code as velopment assessment table as self		ng assessment provision). height limit for the site specified on Map	
Regulation 2009 specifies a dif				
Defined Use (c) being on Lot 60 RP 862779, Lot 61 CP 816941, Lot 63 RP 866871 & Lot 8 RP 181890 and in accordance with the Order in Council dated 20 February 1992. (Consistent use)	Assessment Category ²³	Applicable Codes		
Shopping complex where in premises which require building work (other than minor building work) to accommodate the use.	Impact assessable	Maroochydore PAC Structure Plan Area Code	 Code for Assessment and Management of Acid Sulfate Soils Code for Integrated Water Management Code for Landscaping Design Code for Outdoor Dining Areas Code for Transport, Traffic and Parking Code for Waste Management for Commercial and Community Uses Code for Waterways and Wetlands Design Code for Community Safety and Security Operational Works Code Code for the Siting and Design of Advertisements 	
Veterinary clinic where in premises which require no building work or only minor building work to accommodate the use. (Consistent use)	Self assessable	 Maroochydore PAC Structure Plan Ard S29.1 and S30.1) Code for Transport, Traffic and Parkin A2.1) 	•	
Veterinary clinic where not otherwise stated. (Consistent use)	Code assessable	 Maroochydore PAC Structure Plan Area Code 	 Code for Assessment and Management of Acid Sulfate Soils Code for Integrated Water Management Code for Landscaping Design Code for Transport, Traffic and Parking Code for Waste Management for Commercial and Community Uses Code for Waterways and Wetlands Design Code for Community Safety and Security Operational Works Code Code for the Siting and Design of Advertisements 	
All other defined uses in the Commercial Use Class (Inconsistent use)	Impact assessable	 Maroochydore PAC Structure Plan Ard Maroochy Plan 2000 as applicable to t 		
INDUSTRIAL USE CLASS				
All defined uses in the Industrial Use Class (Inconsistent use)	Impact assessable	 Maroochydore PAC Structure Plan Ard Maroochy Plan 2000 as applicable to t 		
COMMUNITY USES	Calf access-1-1-	- 11 11 11 12 12 12		
Child care centre where in premises which require no building work or only minor building work to accommodate the use. (Consistent use)	Self assessable	 Maroochydore PAC Structure Plan Ard S29.1 and S30.1) Code for Child Care Centres (Element A2.3) Code for Transport, Traffic and Parkin A2.1) 	1: A2.1, A2.2, Element 2: A1, A2.2 and	
Child care centre where not otherwise specified. (Consistent use)	Code assessable	 Maroochydore PAC Structure Plan Area Code Code for Child Care Centres Code for Assessment and Management of Acid Sulfate Soils 	 Code for Assessment and Management of Acid Sulfate Soils Code for Integrated Water Management Code for Landscaping Design Code for Transport, Traffic and Parking 	

10. SUNSHINE PLAZA PRECINCT (MASTER PLAN UNIT)			
 Subject to Statement 3 immediacceptable solutions of the appl Development identified in a development identified in	it, only the acceptable solutions of iately below, development identif licable codes is taken to be code a velopment assessment table as sell ster Planned Area Height of B		ling assessment provision). ne height limit for the site specified on Map
Defined Use	Assessment Category 23	Applicable Codes	
			 Code for Waste Management for Commercial and Community Uses Code for Waterways and Wetlands Design Code for Community Safety and Security Operational Works Code Code for the Siting and Design of Advertisements
Local utility (Consistent use)	Exempt	 None Applicable 	
Major utility where for underground high voltage sub transmission powerlines and associated transition structures. (Consistent use)	Exempt	None Applicable	
Major utility where for an electricity substation. (Consistent Use)	Code assessable	 Maroochydore PAC Structure Plan Area Code 	 Code for Assessment and Management of Acid Sulfate Soils Code for Integrated Water Management Code for Landscaping Design Code for Transport, Traffic and Parking Code for Waterways and Wetlands Design Code for Community Safety and Security Operational Works Code
Telecommunications facility (Medium Impact)	Code assessable	 Maroochydore PAC Structure Plan Area Code Code for Telecommunications Facilities 	 Code for Assessment and Management of Acid Sulfate Soils Code for Integrated Water Management Code for Landscaping Design Code for Transport, Traffic and Parking Code for Waterways and Wetlands Design Code for Community Safety and Security Operational Works Code Code for the Siting and Design of Advertisements
All other defined Community Uses	Impact assessable	 Maroochydore PAC Structure Plan A Maroochy Plan 2000 as applicable to 	
SPECIAL USES		 Maroochy Plan 2000 as applicable to 	o the Master Plannea Area
Church (Consistent use) Community meeting hall (Consistent use)	Code assessable Code assessable	Maroochydore PAC Structure Plan Area Code Maroochydore PAC Structure Plan Area Code	 Code for Assessment and Management of Acid Sulfate Soils Code for Integrated Water Management Code for Landscaping Design Code for Transport, Traffic and Parking Code for Waterways and Wetlands Design Code for Community Safety and Security Operational Works Code Code for the Siting and Design of Advertisements Code for Assessment and Management of Acid Sulfate Soils Code for Integrated Water Management Code for Landscaping Design
Educational establishment (Consistent use)	Code assessable	 Maroochydore PAC Structure Plan Area Code 	 Code for Lanascaping Design Code for Transport, Traffic and Parking Code for Waterways and Wetlands Design Code for Community Safety and Security Operational Works Code Code for the Siting and Design of Advertisements Code for Assessment and Management of Acid Sulfate Soils Code for Integrated Water

	10. SUNSHINE PLAZA PRECINCT (MASTER PLAN UNIT)				
 For self assessable development, only the acceptable solutions of applicable codes apply²². Subject to Statement 3 immediately below, development identified in a development assessment table as self assessable that does not comply with the acceptable solutions of the applicable codes is taken to be code assessable (Note: this does not apply to a building assessment provision). Development identified in a development assessment table as self assessable or code assessable that exceeds the height limit for the site specified on Map 5.5 (Maroochydore PAC Master Planned Area Height of Buildings and Structures) is impact assessable except where the Sustainable Planning Regulation 2009 specifies a different level of assessment. 					
Defined Use	Assessment Category ²³	Applicable Codes			
		Management Code for Landscaping Design Code for Transport, Traffic and Parking Code for Waterways and Wetlands Design Code for Community Safety and Security Operational Works Code Code for the Siting and Design of Advertisements			
Emergency services	Code assessable	 Maroochydore PAC Structure Plan Area Code Code for Assessment and Management of Acid Sulfate Soils Code for Integrated Water Management Code for Integrated Water Code for Landscaping Design Code for Transport, Traffic and Parking Code for Waterways and Wetlands Design Code for Community Safety and Security Operational Works Code Code for the Siting and Design of Advertisements 			
All other defined Special Uses	Impact assessable	 Maroochydore PAC Structure Plan Area Code Maroochy Plan 2000 as applicable to the Master Planned Area 			
RECREATIONAL USES					
Indoor recreation where:- (a) in premises which require no building work or only minor building work to accommodate the use; and (b) involving a use other than cinemas, theatres, licensed clubs and nightclubs. (Consistent use)	Self assessable	 Maroochydore PAC Structure Plan Area Code (Section 2.5.3: S27.1, S27.2, S29.1 and S30.1) Code for Transport, Traffic and Parking (Element 7: A1.1, A1.2, A1.3 and A2.1) 			
Indoor recreation where not otherwise specified. (Consistent use)	Code assessable	 Maroochydore PAC Structure Plan Area Code Code for Assessment and Management of Acid Sulfate Soils Code for Integrated Water Management Code for Integrated Water Management Code for Waterways and Wetlands Design Code for Community Safety and Security Operational Works Code Code for the Siting and Design of Advertisements 			
Park (Consistent use)	Exempt	None applicable			
All other defined Recreational Uses	Impact assessable	 Maroochydore PAC Structure Plan Area Code Maroochy Plan 2000 as applicable to the Master Planned Area 			
OTHER USES					
All defined Other Uses	Impact assessable	 Maroochydore PAC Structure Plan Area Code Maroochy Plan 2000 as applicable to the Master Planned Area 			
UNDEFINED USES					
Any use not defined in Section 3 (Interpretation) of Volume 1 of Maroochy Plan (Inconsistent use)	Impact assessable	 Maroochydore PAC Structure Plan Area Code Maroochy Plan 2000 as applicable to the Master Planned Area 			

11. MAROOCHYDORE CENTRAL PRECINCT (MASTER PLAN UNIT)

- For self assessable development, only the acceptable solutions of applicable codes apply³³.
 Subject to Statement 3 immediately below, development identified in a development assessment table as self assessable that does not comply with the
- Subject to Statement 3 immediately below, development identified in a development assessment table as self assessable that does not comply with the acceptable solutions of the applicable codes is to be taken to be code assessable (Note: this does not apply to a building assessment provision).
 Development identified in a development assessment table as self assessable or code assessable that exceeds the height limit for the site specified on Map 5.5 (Maroochydore PAC Master Planned Area Height of Buildings and Structures) is impact assessable except where the Sustainable

Planning Regulation 2009 specifies a different level of assessment Applicable Codes Defined Use Assessment Category RESIDENTIAL USE CLASS Caretaker's residence Code assessable Maroochydore PAC Structure Code for Assessment and (Consistent use) Plan Area Code Management of Acid Sulfate Code for Caretaker's Residence Soils Code for Integrated Water Management Code for Landscaping Design Code for Transport, Traffic and Parking . Code for Waterways and Wetlands Design Code for Community Safety and Security Operational Works Code Code for the Siting and Design of Advertisements Display home where an estate Code assessable Code for Development of Code for Landscaping Design Detached Houses and Display sales office . Code for Transport, Traffic and (Consistent use) Homes Parking Operatio al Works Code All other defined uses in the Impact assessable Maroochydore PAC Structure Plan Area Code **Residential Use Class** Maroochy Plan 2000 as applicable to the Master Planned Area RURAL USE CLASS Impact assessable All defined uses in the Rural Use . Maroochydore PAC Structure Plan Area Code Class . Maroochy Plan 2000 as applicable to the Master Planned Area (Inconsistent use) COMMERCIAL USE CLASS All defined uses in the Impact assessable . Maroochydore PAC Structure Plan Area Code **Commercial Use Class** Maroochy Plan 2000 as applicable to the Master Planned Area INDUSTRIAL USE CLASS All defined uses in the Industrial Impact assessable Maroochydore PAC Structure Plan Area Code Use Class -Maroochy Plan 2000 as applicable to the Master Planned Area **COMMUNITY USES** Local utility Exempt None applicable Major utility where fo Exempt . None applicable underground high voltage sub transition powerlines and associated transition structures. (Consistent use) Major utility where for an Code assessable Maroochydore PAC Structure Plan Code for Assessment and electricity substation. Area Code Management of Acid Sulfate Soils . Code for Integrated Water Management Code for Landscaping Design -Code for Transport, Traffic and Parking Code for Waterways and Wetlands Design Code for Community Safety and Security **Operational Works Code** Code for the Siting and Design of Advertisements All other defined Community Impact assessable Maroochydore PAC Structure Plan Area Code Uses -Maroochy Plan 2000 as applicable to the Master Planned Area SPECIAL USES All defined Special Uses Impact assessable Maroochvdore PAC Structure Plan Area Code Maroochy Plan 2000 as applicable to the Master Planned Area **RECREATIONAL USES** Outdoor recreation (where for Code assessable Maroochydore PAC Structure Plan Code for Assessment and golf course purposes). Area Code Management of Acid Sulfate Soils Code for Integrated Water

³³ Under section 236 of the Sustainable Planning Act 2009 self assessable development must comply with applicable codes.
 ³⁴ Applicants should note that building work may still be assessable under the Building Code of Australia and the Building Regulation 2006 (Note: building work that is a 'building assessment provision' is only assessable against the Building Regulation 2006).

	11. MAROOCHYDORE CENTRAL PRECINCT (MASTER PLAN UNIT)				
 For self assessable development, only the acceptable solutions of applicable codes apply³³. Subject to Statement 3 immediately below, development identified in a development assessment table as self assessable that does not comply with the acceptable solutions of the applicable codes is to be taken to be code assessable (Note: this does not apply to a building assessment provision). Development identified in a development assessment table as self assessable or code assessable that exceeds the height limit for the site specified on Map 5.5 (Maroochydore PAC Master Planned Area Height of Buildings and Structures) is impact assessable except where the Sustainable Planning Regulation 2009 specifies a different level of assessment. 					
Defined Use	Assessment Category 34	Applicable Codes			
			 Management Code for Landscaping Design Code for Transport, Traffic and Parking Code for Waterways and Wetlands Design Code for Community Safety and Security Operational Works Code Code for the Siting and Design of Advertisements 		
All other defined Recreational Uses	Impact assessable	 Maroochydore PAC Structure Plan A Maroochy Plan 2000 as applicable to 			
OTHER USES		nui cochy i un 2000 us appreable k			
Car Park where for public parking purpose.	Code assessable	Maroochydore PAC Structure Plan Area Code	 Code for Assessment and Management of Acid Sulfate Soils Code for Integrated Water Management Code for Landscaping Design Code for Transport, Traffic and Parking Code for Waterways and Wetlands Design Code for Community Safety and Security Operational Works Code Code for the Siting and Design of Advertisements 		
All defined Other Uses	Impact assessable	 Maroochydore PAC Structure Plan A Maroochy Plan 2000 as applicable to 			
UNDEFINED USES		 Maroochy Plan 2000 as applicable to 	o the Master Planned Area		
Any use not defined in Section 3	Impact assessable	Maroochydore PAC Structure Plan A	rea Code		
(Interpretation) of Volume 1 of Maroochy Plan (Inconsistent use)		 Maroochy ane r Ac structure r an A Maroochy Plan 2000 as applicable to 			

2.4.3.3	Tables of Development Assessment for Development Other Than Material Change of Use
---------	--

RECONFIGURING A LOT			
1. Schedule 18 of the Sustainable Plann	ing Regulation 2009 prevails over	the assessment categories in this Table to th	he extent of any inconsistency.
Development	Assessment Category	Applicable Codes	
Reconfiguring a lot where not otherwise stated.	Code assessable	 Maroochydore PAC Structure Plan Area Code Code for Reconfiguring Lots 	 Code for Integrated Water Management Code for Transport, Traffic and Parking Code for Waterways and Wetlands Operational Works Code

OPERATIONAL	WORK (WHETHER OR NOT A	ASSOCIATED WITH A MATERIAL CHANGE OF USE)
Development	Assessment Category ^{26 27}	Applicable Codes
Placing an advertising device ²⁸ on premises where:- (a) identification signs:- - Freestanding signs; - Flush wall signs (other than high rise building signs); - Awning facia sign; - Under awning sign; - Created awning sign; - Projecting wall signs; or (b) other signs:- - Statutory signs; or - Illuminated signs.	Self assessable	 Code for the Siting and Design of Advertisements (Element 1: A1.1-A1.5, and A2.1; Element 2: A1.1, A1.5(a, b and c) and A1.6; Element 3: A1.1, A1.2, A2.1-A2.3, A4.1, A4.2, A5.1-A5.5, A11.1-A11.3, A12.1-A12.3 and A13)
Placing an advertising device ²⁹ on premises where:- (a) identification signs:- - High rise building sign; - Roof signs; or (b) other signs:- - Moving sign; - 3D Replica signs, object or shape; - any other sign not defined.	Code assessable	 Maroochydore PAC Structure Plan Area Code Code for the Siting and Design of Advertisements
Placing an advertising device ³⁰ on premises where for a third party sign.	Impact assessable	 Maroochydore PAC Structure Plan Area Code Maroochy Plan 2000 as applicable to the Master Planned Area
Excavation and Filling where involving less than $50m^3$ of material.	Self Assessable	 Operational Works Code (Element 4: A1.1-1.5 and A3.1-3.3) Erosion and Sediment Control Code (A1.1(b))
Excavation and Filling where not otherwise stated	Code assessable	 Maroochydore PAC Structure Plan Area Code Operational Works Code (The Purpose and Elements 4 and 5) Code for Integrated Water Management Code for Transport, Traffic and Parking Code for Assessment and Management of Acid Sulfate Soils Code for Waterways and Wetlands

²⁶ Self assessable development that does not comply with the applicable acceptable solutions is to be taken to be code assessable.

Applicants should note that building work may still be assessable under the Building Code of Australia and the Building Regulation 2006. 27 28

Sign types are defined in the Code for Siting and Design of Advertisements in Volume 4 of Maroochy Plan 2000. 29

Sign types are defined in the Code for Siting and Design of Advertisements in Volume 4 of Maroochy Plan 2000. 30

Sign types are defined in the Code for Siting and Design of Advertisements in Volume 4 of Maroochy Plan 2000.

BUILDING WORK (WHERE NOT ASSOCIATED WITH A MATERIAL CHANGE OF USE)			
Development	Assessment Category ^{31,32} Applicable Codes		
Building work where not exceeding the height limit for the site specified on Map 5.4 (Maroochydore PAC Master Planned Area Height of Buildings and Structures).	Self assessable	 The Use Code applicable to the use for which the building work is to be undertaken Maroochydore PAC Structure Plan Area Code 	
Building work where not otherwise specified.	Impact assessable	 Maroochydore PAC Structure Plan Area Code Maroochy Plan 2000 as applicable to the Master Planned Area 	

Self assessable development that does not comply with the applicable acceptable solutions is to be taken to be code assessable
 Applicants should note that building work may still be assessable under the *Building Code of Australia* and the *Building*

³² Applicants should note that building work may still be assessable under the *Building Code of Australia* and the *Building Regulation 2006 (Note: building work that is a 'building assessment provision' is only assessable against the Building Regulation 2006).*

2.5 Maroochydore Structure Plan Area Code

2.5.1 Introduction

- (1) This section provides the Maroochydore Structure Plan Area Code for the Master Planned Area.
- (2) The Maroochydore Structure Plan Area Code contains the following:-
 - (a) overall outcomes which constitute the purpose of the code and specify the desired outcomes for the following:-
 - (i) the whole of the Master Planned Area;
 - (ii) particular precincts and sub-precincts;
 - (iii) infrastructure and services;
 - (b) specific outcomes that contribute to the achievement of the overall outcomes;
 - (c) acceptable solutions for self assessable development and assessable development requiring code assessment.
- (3) The following structure plan maps spatially represent elements of the Structure Plan Area Code:-
 - (a) Map 5.5 (Maroochydore PAC Master Planned Area Height of Buildings and Structures);
 - (b) Map 5.6 (Maroochydore PAC Master Planned Area Active Frontages, Gateways and Activity Nodes);
 - (c) Map 5.7 (Maroochydore PAC Master Planned Area Maroochydore Central Precinct (Master Plan Unit) Sequencing of Development and Infrastructure);
 - (d) Map 5.8 (Maroochydore PAC Master Planned Area Road Transport Infrastructure Network);
 - (e) Map 5.9 (Maroochydore PAC Master Planned Area Public Transport Infrastructure Network);
 - (f) Map 5.10 (Maroochydore PAC Master Planned Area Bicycle and Pedestrian Infrastructure Network);
 - (g) Map 5.11 (Maroochydore PAC Master Planned Area Water Supply Infrastructure Network);
 - (h) Map 5.12 (Maroochydore PAC Master Planned Area Sewer Infrastructure Network);
 - (i) Map 5.13 (Maroochydore PAC Master Planned Area Stormwater Infrastructure Network);
 - (j) Map 5.14 (Maroochydore PAC Master Planned Area Urban Open Space Infrastructure Network);
 - (k) Map 5.15 (Maroochydore PAC Master Planned Area Community Facilities Infrastructure Network);
 - (l) Map 5.16 (Maroochydore PAC Master Planned Area Electricity Infrastructure Network);
 - (m) Map 5.17 (Maroochydore PAC Master Planned Area Telecommunications Infrastructure Network).
- (4) The Maroochydore Structure Plan Area Code:-
 - (a) is applicable to the assessment of a master plan for the Maroochydore Central Precinct (Master Plan Unit); and
 - (b) applies to self assessable and assessable development in the Master Planned Area.

2.5.2 Overall Outcomes for the Whole of the Master Planned Area

- (1) Development in the Master Planned Area contributes to the development of Maroochydore as the Principal Activity Centre for the Sunshine Coast sub-region.
- (2) Development in the Master Planned Area is consistent with the principles of transit oriented development in that the highest intensity of commercial and residential uses are co-located with the transit station and interchange (CAMCOS) and have clear and legible connections to the bicycle and pedestrian infrastructure network and the road transport infrastructure network.
- (3) Development in the Master Planned Area is consistent with the intended land use and infrastructure elements for the relevant precinct and sub-precinct in which the development is proposed to occur as specified on the structure plan maps.
- (4) Development in the Master Planned Area does not involve a use identified as being an inconsistent use for the precinct or sub-precinct in which the development is proposed to occur.
- (5) Development in the Master Planned Area does not involve an additional full line supermarket, discount department store and similar higher order retail premises in precincts and sub-precincts other than the Sunshine Plaza Precinct (Master Plan Unit) and the Retail Sub-precinct of the Maroochydore Central Precinct (Master Plan Unit).
- (6) Development in the Master Planned Area complies with the height for buildings and structures specified for the Master Planned Area on the structure plan maps.
- (7) Development in the Maroochydore Central Precinct (Master Plan Unit) is carried out in accordance with the sequence specified on the structure plan maps or alternative sequence included in an infrastructure arrangement applicable to the land the subject of the development.
- (8) Development in the Master Planned Area prioritises pedestrian, bicycle and public transport over private vehicle use.
- (9) Development in the Master Planned Area incorporates the principles of crime prevention through environmental design and universal design.
- (10) Development in the Master Planned Area incorporates a high standard of urban design and landscaping that creates attractive subtropical buildings, streets and places.
- (11) Development in the Master Planned Area provides for the infrastructure specified on the structure plan maps.

2.5.3 Specific Outcomes for the Whole of the Master Planned Area

	Specific Outcomes		Acceptable Solutions
Intent for	r the Maroochydore Principal Activity Centre		
01	Development provides for Maroochydore Principal Activity Centre to be established as the key focal point for commercial, business and higher order retailing uses in conjunction with recreational, cultural and entertainment facilities of regional significance and higher density residential development.		No acceptable solution is nominated
02	Development provides for a mix and intensity of uses that contribute to the establishment of the Maroochydore Principal Activity Centre as the primary Central Business District for the Sunshine Coast sub-region.		No acceptable solution is nominated
03	Development provides for the Maroochydore Principal Activity Centre to be serviced by a high frequency and priority public transport infrastructure network.	S3.1	Development ensures that public transport infrastructure is provided in accordance with Map 5.9 (Maroochydore PAC Master Planned Area Public Transport Infrastructure Network).
04	Development provides for the application of transit oriented development principles that ensure safe and convenient access to public transport and support the strong interrelationship between land use planning and the provision of public transport.		No acceptable solution is nominated
Land Us	e Structure		
05	Development provides for the following key structural elements in the Maroochydore Principal Activity Centre:- (a) a walkable waterfront extending from Dalton		No acceptable solution is nominated

		Specific Outcomes		Acceptable Solutions
		Drive along the Maud Canal through to		
		Cornmeal Creek and beyond to the Maroochy		
		River;		
	(b)	a public pedestrian promenade which links		
		the mixed use retail core area in the Sunshine		
		Plaza Precinct (Master Plan Unit) and the		
		Retail Sub-precinct of the Maroochydore		
		Central Precinct (Master Plan Unit) to the		
		transit station and interchange (CAMCOS);		
	(c)	an extensive open space network including a		
		central parkland area within the		
		Maroochydore Central Precinct (Master Plan Unit) that is connected to the public		
		pedestrian promenade, walkable waterfront		
		and town centre heart;		
	(d)	a town centre heart comprising a network of		
	. /	civic facilities, plazas and green spaces which		
		are linked to the transit station and		
		interchange (CAMCOS) and mixed use retail		
		core area;		
	(e)	high intensity mixed use development located		
		predominantly within the Maroochydore		
		Central Precinct (Master Plan Unit) and		
		providing for a range of land uses including retail and commercial uses, multi storey		
		residential uses and community facilities to		
		create a compact, transit oriented community;		
	(f)	a significant quantum of commercial		
	, í	development located predominantly within		
		the Maroochydore Central Precinct (Master		
		Plan Unit) within walking distance of the		
		transit interchange (CAMCOS);		
	(g)	major public transport routes, major road		
		transport routes and a permeable and		
		walkable road network within a hierarchy of		
Permeability	n and	roads and streets.		
O6		elopment provides for patterns of streets, lots,		No acceptable solution is nominated
00		in spaces, buildings and uses that:-		two acceptable solution is nominated
		facilitate convenient access;		
	(a) (b)	provide clear, safe and convenient		
	(0)	connections to existing and/or proposed		
		streets, public transport routes and paths for		
	(c)	pedestrians and cyclists; and		
	(c)			
	(c)	pedestrians and cyclists; and allow for the location of buildings close to frontages of streets and other urban spaces in order to facilitate navigation, access and		
	(c)	pedestrians and cyclists; and allow for the location of buildings close to frontages of streets and other urban spaces in order to facilitate navigation, access and casual surveillance of public and semi-		
27		pedestrians and cyclists; and allow for the location of buildings close to frontages of streets and other urban spaces in order to facilitate navigation, access and casual surveillance of public and semi- public spaces.		
07	Dev	pedestrians and cyclists; and allow for the location of buildings close to frontages of streets and other urban spaces in order to facilitate navigation, access and casual surveillance of public and semi- public spaces. elopment provides for streets that are	S7.1	Development ensures that the road transport
07	Dev resp	pedestrians and cyclists; and allow for the location of buildings close to frontages of streets and other urban spaces in order to facilitate navigation, access and casual surveillance of public and semi- public spaces. elopment provides for streets that are onsive to the urban context and which provide	S7.1	infrastructure is provided in accordance with Map 5.8
07	Dev resp opp	pedestrians and cyclists; and allow for the location of buildings close to frontages of streets and other urban spaces in order to facilitate navigation, access and casual surveillance of public and semi- public spaces. elopment provides for streets that are onsive to the urban context and which provide ortunities for a range of local street types and	S7.1	infrastructure is provided in accordance with Map 5.8 (Maroochydore PAC Master Planned Area Road
07	Dev resp opp	pedestrians and cyclists; and allow for the location of buildings close to frontages of streets and other urban spaces in order to facilitate navigation, access and casual surveillance of public and semi- public spaces. elopment provides for streets that are onsive to the urban context and which provide	S7.1	infrastructure is provided in accordance with Map 5.8 (Maroochydore PAC Master Planned Area Road Transport Infrastructure Network) and the cross
07	Dev resp opp	pedestrians and cyclists; and allow for the location of buildings close to frontages of streets and other urban spaces in order to facilitate navigation, access and casual surveillance of public and semi- public spaces. elopment provides for streets that are onsive to the urban context and which provide ortunities for a range of local street types and	S7.1	infrastructure is provided in accordance with Map 5.8 (Maroochydore PAC Master Planned Area Road Transport Infrastructure Network) and the cross sections for roads contained in the <i>Planning Scheme</i>
	Dev resp opp prof	pedestrians and cyclists; and allow for the location of buildings close to frontages of streets and other urban spaces in order to facilitate navigation, access and casual surveillance of public and semi- public spaces. elopment provides for streets that are onsive to the urban context and which provide ortunities for a range of local street types and iles.		infrastructure is provided in accordance with Map 5.8 (Maroochydore PAC Master Planned Area Road Transport Infrastructure Network) and the cross sections for roads contained in the <i>Planning Scheme</i> <i>Policy for the Maroochydore PAC Structure Plan.</i>
07	Dev resp oppo prof	pedestrians and cyclists; and allow for the location of buildings close to frontages of streets and other urban spaces in order to facilitate navigation, access and casual surveillance of public and semi- public spaces. elopment provides for streets that are onsive to the urban context and which provide ortunities for a range of local street types and iles.	S7.1 S8.1	infrastructure is provided in accordance with Map 5.8 (Maroochydore PAC Master Planned Area Road Transport Infrastructure Network) and the cross sections for roads contained in the <i>Planning Scheme</i> <i>Policy for the Maroochydore PAC Structure Plan.</i> Development contributes to a bicycle and pedestrian
	Dev resp opp prof	pedestrians and cyclists; and allow for the location of buildings close to frontages of streets and other urban spaces in order to facilitate navigation, access and casual surveillance of public and semi- public spaces. elopment provides for streets that are onsive to the urban context and which provide ortunities for a range of local street types and iles. elopment provides a high standard of essibility and connectivity for pedestrians and		infrastructure is provided in accordance with Map 5.8 (Maroochydore PAC Master Planned Area Road Transport Infrastructure Network) and the cross sections for roads contained in the <i>Planning Scheme</i> <i>Policy for the Maroochydore PAC Structure Plan.</i> Development contributes to a bicycle and pedestrian infrastructure network that is based on the network of
	Dev resp oppo prof	pedestrians and cyclists; and allow for the location of buildings close to frontages of streets and other urban spaces in order to facilitate navigation, access and casual surveillance of public and semi- public spaces. elopment provides for streets that are onsive to the urban context and which provide ortunities for a range of local street types and iles. elopment provides a high standard of essibility and connectivity for pedestrians and		infrastructure is provided in accordance with Map 5.8 (Maroochydore PAC Master Planned Area Road Transport Infrastructure Network) and the cross sections for roads contained in the <i>Planning Scheme</i> <i>Policy for the Maroochydore PAC Structure Plan.</i> Development contributes to a bicycle and pedestrian infrastructure network that is based on the network of publicly owned streets, lanes, open space links,
	Dev resp opp prof	pedestrians and cyclists; and allow for the location of buildings close to frontages of streets and other urban spaces in order to facilitate navigation, access and casual surveillance of public and semi- public spaces. elopment provides for streets that are onsive to the urban context and which provide ortunities for a range of local street types and iles. elopment provides a high standard of essibility and connectivity for pedestrians and		infrastructure is provided in accordance with Map 5.8 (Maroochydore PAC Master Planned Area Road Transport Infrastructure Network) and the cross sections for roads contained in the <i>Planning Scheme</i> <i>Policy for the Maroochydore PAC Structure Plan.</i> Development contributes to a bicycle and pedestrian infrastructure network that is based on the network of
	Dev resp opp prof	pedestrians and cyclists; and allow for the location of buildings close to frontages of streets and other urban spaces in order to facilitate navigation, access and casual surveillance of public and semi- public spaces. elopment provides for streets that are onsive to the urban context and which provide ortunities for a range of local street types and iles. elopment provides a high standard of essibility and connectivity for pedestrians and		infrastructure is provided in accordance with Map 5.8 (Maroochydore PAC Master Planned Area Road Transport Infrastructure Network) and the cross sections for roads contained in the <i>Planning Scheme</i> <i>Policy for the Maroochydore PAC Structure Plan.</i> Development contributes to a bicycle and pedestrian infrastructure network that is based on the network of publicly owned streets, lanes, open space links, pedestrian plazas and widened footpaths by providing
	Dev resp opp prof	pedestrians and cyclists; and allow for the location of buildings close to frontages of streets and other urban spaces in order to facilitate navigation, access and casual surveillance of public and semi- public spaces. elopment provides for streets that are onsive to the urban context and which provide ortunities for a range of local street types and iles. elopment provides a high standard of essibility and connectivity for pedestrians and		infrastructure is provided in accordance with Map 5.8 (Maroochydore PAC Master Planned Area Road Transport Infrastructure Network) and the cross sections for roads contained in the <i>Planning Scheme</i> <i>Policy for the Maroochydore PAC Structure Plan.</i> Development contributes to a bicycle and pedestrian infrastructure network that is based on the network of publicly owned streets, lanes, open space links, pedestrian plazas and widened footpaths by providing pedestrian and cycle linkages in accordance with Map
	Dev resp prof	pedestrians and cyclists; and allow for the location of buildings close to frontages of streets and other urban spaces in order to facilitate navigation, access and casual surveillance of public and semi- public spaces. elopment provides for streets that are onsive to the urban context and which provide ortunities for a range of local street types and iles. elopment provides a high standard of essibility and connectivity for pedestrians and		infrastructure is provided in accordance with Map 5.8 (Maroochydore PAC Master Planned Area Road Transport Infrastructure Network) and the cross sections for roads contained in the <i>Planning Scheme</i> <i>Policy for the Maroochydore PAC Structure Plan.</i> Development contributes to a bicycle and pedestrian infrastructure network that is based on the network of publicly owned streets, lanes, open space links, pedestrian plazas and widened footpaths by providing pedestrian and cycle linkages in accordance with Map 5.10 (Maroochydore PAC Master Planned Area
08	Dev resp prof Dev accc cycl	pedestrians and cyclists; and allow for the location of buildings close to frontages of streets and other urban spaces in order to facilitate navigation, access and casual surveillance of public and semi- public spaces. elopment provides for streets that are onsive to the urban context and which provide ortunities for a range of local street types and iles. elopment provides a high standard of essibility and connectivity for pedestrians and ists.	S8.1	infrastructure is provided in accordance with Map 5.8 (Maroochydore PAC Master Planned Area Road Transport Infrastructure Network) and the cross sections for roads contained in the <i>Planning Scheme</i> <i>Policy for the Maroochydore PAC Structure Plan.</i> Development contributes to a bicycle and pedestrian infrastructure network that is based on the network of publicly owned streets, lanes, open space links, pedestrian plazas and widened footpaths by providing pedestrian and cycle linkages in accordance with Map 5.10 (Maroochydore PAC Master Planned Area Bicycle and Pedestrian Infrastructure Network).
08	Dev resp prof Dev accc cycl	pedestrians and cyclists; and allow for the location of buildings close to frontages of streets and other urban spaces in order to facilitate navigation, access and casual surveillance of public and semi- public spaces. elopment provides for streets that are onsive to the urban context and which provide ortunities for a range of local street types and iles. elopment provides a high standard of essibility and connectivity for pedestrians and ists. elopment provides bicycle and pedestrian paths are designed and constructed in accordance tCPTED principles.	S8.1 S9.1	infrastructure is provided in accordance with Map 5.8 (Maroochydore PAC Master Planned Area Road Transport Infrastructure Network) and the cross sections for roads contained in the <i>Planning Scheme</i> <i>Policy for the Maroochydore PAC Structure Plan.</i> Development contributes to a bicycle and pedestrian infrastructure network that is based on the network of publicly owned streets, lanes, open space links, pedestrian plazas and widened footpaths by providing pedestrian and cycle linkages in accordance with Map 5.10 (Maroochydore PAC Master Planned Area Bicycle and Pedestrian Infrastructure Network). Development complies with the <i>Code for Community</i> <i>Safety and Security.</i>
08	Dev resp prof Dev accc cycl	pedestrians and cyclists; and allow for the location of buildings close to frontages of streets and other urban spaces in order to facilitate navigation, access and casual surveillance of public and semi- public spaces. elopment provides for streets that are onsive to the urban context and which provide ortunities for a range of local street types and iles. elopment provides a high standard of essibility and connectivity for pedestrians and ists.	S8.1	 infrastructure is provided in accordance with Map 5.8 (Maroochydore PAC Master Planned Area Road Transport Infrastructure Network) and the cross sections for roads contained in the <i>Planning Scheme Policy for the Maroochydore PAC Structure Plan.</i> Development contributes to a bicycle and pedestrian infrastructure network that is based on the network of publicly owned streets, lanes, open space links, pedestrian plazas and widened footpaths by providing pedestrian and cycle linkages in accordance with Map 5.10 (Maroochydore PAC Master Planned Area Bicycle and Pedestrian Infrastructure Network). Development complies with the <i>Code for Community Safety and Security.</i>
08	Dev resp prof Dev accc cycl	pedestrians and cyclists; and allow for the location of buildings close to frontages of streets and other urban spaces in order to facilitate navigation, access and casual surveillance of public and semi- public spaces. elopment provides for streets that are onsive to the urban context and which provide ortunities for a range of local street types and iles. elopment provides a high standard of essibility and connectivity for pedestrians and ists. elopment provides bicycle and pedestrian paths are designed and constructed in accordance tCPTED principles.	S8.1 S9.1	 infrastructure is provided in accordance with Map 5.8 (Maroochydore PAC Master Planned Area Road Transport Infrastructure Network) and the cross sections for roads contained in the Planning Scheme Policy for the Maroochydore PAC Structure Plan. Development contributes to a bicycle and pedestrian infrastructure network that is based on the network of publicly owned streets, lanes, open space links, pedestrian plazas and widened footpaths by providing pedestrian and cycle linkages in accordance with Map 5.10 (Maroochydore PAC Master Planned Area Bicycle and Pedestrian Infrastructure Network). Development complies with the Code for Community Safety and Security. Development provides a public pedestrian promenade along the full length of Maud Canal from Sunshine
08	Dev resp opp prof Dev acce cycl	elopment provides bicycle and pedestrian paths are designed and constructed in accordance in control provides for the following:-	S8.1 S9.1	 infrastructure is provided in accordance with Map 5.8 (Maroochydore PAC Master Planned Area Road Transport Infrastructure Network) and the cross sections for roads contained in the <i>Planning Scheme Policy for the Maroochydore PAC Structure Plan.</i> Development contributes to a bicycle and pedestrian infrastructure network that is based on the network of publicly owned streets, lanes, open space links, pedestrian plazas and widened footpaths by providing pedestrian and cycle linkages in accordance with Map 5.10 (Maroochydore PAC Master Planned Area Bicycle and Pedestrian Infrastructure Network). Development complies with the <i>Code for Community Safety and Security.</i>

	а н е о и		
	Specific Outcomes the transit station and interchange (CAMCOS); (b) shade structures, landscaping and directional signage to be installed within the promenade.		Acceptable Solutions with the specifications shown on Figure 5.1 (Maroochydore Public Pedestrian Promenade Location and Design).
O11 Built Form	 Development for a large format commercial use provides mid-block pedestrian connections which complies with the following:- (a) is located to reflect the desire lines of pedestrian movement between major points of attraction and public spaces; (b) provides a safe alternative to the street based pedestrian and cycle movement network; (c) provides a comfortable pedestrian environment in terms of access, width, shelter, materials and function; (d) is subject to an easement in favour of the Council to ensure guaranteed 24 hour and 7 day per week public access. 		No acceptable solution is nominated
012	Development provides for buildings that achieve	[No acceptable solution is nominated
	 be complete provides for buildings that achieve the following:- (a) define the public domain and contribute to the character of the streetscape and urban open space; (b) have a scale, rhythm and proportions which respond to the building's use, its context including views and vistas and the preferred character of the area in which it is located; (c) have a high architectural quality. 		
013	Development for a building incorporating a tower element is designed to have a slender form and sited and oriented to cause the least environmental impact.		No acceptable solution is nominated
014	Development for a building incorporating tower and podium elements has a clearly defined base, middle and top.	S14.1	 Development ensures that a building which incorporates tower and podium elements provides for the following:- (a) distinctions between base or street levels, midlevels and top levels; (b) top levels of buildings and roof forms that are shaped to:- (i) reduce their apparent bulk and provide visually attractive skyline silhouettes; (ii) screen mechanical plant from view; and (iii) provide roof-top terraces to take advantage of views where appropriate.
Building Ad		i	
015	 Development provides buildings that:- (a) are architecturally treated with facades and elevations that avoid large blank walls; and (b) incorporate openings and setbacks that articulate vertical building surfaces and contribute positively to the Maroochydore Principal Activity Centre streetscape. 	S15.1	 Development ensures that a building incorporates architectural treatments of facades and elevations such that:- (a) semi-enclosed spaces and colonnades are provided at ground level of buildings abutting pedestrian routes, through the use of awnings, pergolas, or other devises that may be suspended, free standing, supported on columns or cantilevered; and (b) blank or featureless walls extend for no more than 15 metres either in plane or elevation without including articulation or variation, such as stepping by a minimum of 0.6 metres, windows, balconies or other such features.
016	Development provides buildings that respect and reflect the distinctive character of their settings and express contemporary architectural practice.	S16.1	 Development ensures that a building is finished with external building materials and colours that:- (a) are robust and do not require high levels of maintenance; (b) complement their setting and be attractive to neighbouring premises; and (c) are not mirrored or highly reflective.

	Specific Outcomes		Acceptable Solutions
017	Development provides buildings that clearly	S17.1	Development ensures that a building:-
	express their primary use and address their principal street frontage.		 (a) has its most important facade and main public entrance close to, and directly facing, the principal street frontage; and (b) incorporates a clearly defined entrance.
		S17.2	Where a building is located on a corner site, the main entrance faces the principal street or the corner.
		S17.3	Development for large format retail uses (such as showrooms, discount department stores, department stores and supermarkets) provide a main entrance onto a publicly owned street with any external walls that would otherwise front the street, containing sleeving uses.
018	Development provides buildings with service structures and mechanical plant that are attractively presented and make a positive contribution to the Maroochydore Principal Activity Centre	S18.1	Development ensures that building service structures, lift motor rooms and mechanical plant are designed as architectural features of the building or are effectively screened from the street or public open space.
	streetscape.	S18.2	Development ensures that building roof tops allow for the future inclusion of satellite dishes and telecommunications facilities in an unobtrusive manner such that these services are not visible from the street or public open space.
		S18.3	Development ensures that building caps and rooftops contribute to the architectural character of the building and create a coherent roofscape for the Principal Activity Centre.
Building Se	tbacks	•	
019	Development provides buildings which create an attractive street front address and coherent streetscape alignment with other buildings in the Master Planned Area.	S19.1	Development on a site having a primary active frontage as specified on Map 5.6 (Maroochydore PAC Master Planned Area Active Frontages, Gateways and Activity Nodes) provides for at least 85% of the frontage of the site to be developed with buildings that are built to the site frontage boundary.
		S19.2	Development on a site having a secondary active frontage as specified on Map 5.6 (Maroochydore PAC Master Planned Area Active Frontages, Gateways and Activity Nodes) provides for a minimum of 70% of the frontage of the site to be developed with buildings having a setback of less than 3 metres from the site frontage boundary.
		S19.3	Development on a site having a landscape setback as specified on Map 5.6 (Maroochydore PAC Master Planned Area Active Frontages, Gateways and Activity Nodes) provides for a 3 metre wide deep planted (in natural ground) continuous landscaping strip for at least 70% of the length of the site frontage boundary.

	Specific Outcomes		Acceptable Solutions
O20	Development provides spaces between buildings which:- (a) allow for light and air penetration; (b) provide for an adequate level of privacy and	S20.1	Development ensures that a building which incorporates a tower element but not a podium element is setback a minimum of 6 metres from the side boundary.
	outlook; and (c) avoid wind tunnelling effects.	S20.2	 Development ensures that a building which incorporates a tower element and a podium element provides for the following:- (a) the podium element to have a maximum height of 4 storeys and be built to the property boundary; (b) the tower element to be setback 6 metres from the front of the podium element with a minimum separation distance of 15 metres between tower elements on the same site.
021	Development adjoining existing low rise residential development is to provide adequate separation between buildings and protect adjoining buildings from overlooking, overshadowing and general loss of amenity.	S21.1	Development adjoining existing low rise residential housing is setback in accordance with the figure below.
Natural and	l other Hazards		
022	Development is designed to minimise the exposure and risk to people (including residents, employees and visitors) and property from fresh water flooding and storm tide inundation, having regard to the appropriate parameters for climate change.	822.1	Development is carried out in accordance with the standards for minimum floor levels and climate change adaption specified in the <i>Planning Scheme Policy for the Maroochydore PAC Structure Plan.</i>
023	Development avoids any adverse impacts on the efficient and safe operation of the Sunshine Coast Airport.	S23.1	Development does not intrude into the Obstacle Limitation Surface (OLS) for the Sunshine Coast Airport as specified on Regulatory Map 1.8 (Sunshine Coast Airport Obstacle Limitation Surface Special Management Area).
Active Fron	tages and Gateway Sites		
024	Development on a site identified as having an active frontage on Map 5.6 (Maroochydore PAC Master Planned Area Active Frontages, Gateways and Activity Nodes) provides a continuous pedestrian friendly façade and incorporates activities located at ground level that promote a vibrant and lively streetscape character.	S24.1	 Development ensures that the ground storey level of premises on a site having an active frontage as specified on Map 5.6 (Maroochydore PAC Master Planned Area Active Frontages, Gateways and Activity Nodes):- (a) incorporates activities that are likely to foster casual, social and business interaction for extended periods such as shopfronts, indoor/outdoor cafes and restaurants; (b) presents a minimum of 65% of building frontage as windows/glazed doors and a maximum of 35% as solid façade; and (c) provides clear or relatively clear windows and, where provided, grille or translucent security screens rather than solid shutters, screens or roller-doors.
			Development ensures that the ground storey level of premises on a site having an landscape setback as specified on Map 5.6 (Maroochydore PAC Master

	Specific Outcomes		Acceptable Solutions
		~	Planned Area Active Frontages, Gateways and
		S24.2	 Activity Nodes):- (a) incorporates non-active uses which typically include residential or community uses and the like that provide passive surveillance opportunities; and (b) has a built form which typically includes courtyard edges and interfaces.
025	 Development ensures that the ground floor levels of a building:- (a) is adaptable, allowing for changes in land use over time; and (b) distinguish the commercial and subtropical identity of the Maroochydore Principal Activity Centre. 	S25.1	Development provides for commercial and retail uses in premises having a primary active frontage as specified on Map 5.6 (Maroochydore PAC Master Planned Area Active Frontages, Gateways and Activity Nodes) to have a minimum floor to ceiling height of 3.5 metres.
O26	Development emphasizes through thoughtful building siting and design and landscape treatments the importance of the following:- (a) any key entry park or node as specified on Map 5.6 (Maroochydore PAC Master Planned Area Active Frontages, Gateways and Activity Nodes); (b) a site with a frontage to urban open space; (c) a building terminating an important vista.	S26.1	 Development forming part of either a gateway or activity node as specified on Map 5.6 (Maroochydore PAC Master Planned Area Active Frontages, Gateways and Activity Nodes) is to:- (a) be iconic and act as a visual marker for way finding; (b) incorporate architectural and landscape treatments which emphasise corner locations; and (c) incorporate building elements such as additional parapet height, varied roof forms, changes in materials, and variations of projected and recessed elements and facades.
Amenity - 027	General Development for non-residential uses avoids or	S27.1	Development provides service vehicle loading and
	 reduces undesirable visual, noise and odour impacts on public and semi-public urban open space, a residential use or a mixed use building by the following:- (a) careful location of loading and unloading areas and refuse storage and collection facilities; (b) incorporation of noise attenuation features into the building design; (c) locating and designing ventilation and mechanical plant so that prevailing breezes do not direct undesirable noise and odours towards sensitive receivers; (d) building orientation and screening to minimise the likelihood of overlooking. 	S27.2	 unloading areas and refuse storage and collection facilities:- (a) within a building; or (b) within an enclosed service yard Development provides for mechanical plant and equipment to be enclosed or shielded with acoustically rated materials and located to ensure that sound pressure levels are no greater than the noise limits specified for the relevant noise types, as identified in Table 3.1 of <i>Planning Scheme Policy No. 7 - Acoustic Environment Assessment.</i>
028	Development for non-residential uses avoids or minimises glare conditions or excessive 'light spill' onto public and semi-public urban space, a residential use or a mixed use building.	S28.1	Lighting to be designed and installed in accordance with AS4282 – Control of the obtrusive effects of outdoor lighting.
O29	Development provides noise attenuation measures that are compatible with the local streetscape, encourage the creation of active street frontages and are designed to discourage crime and anti- social behaviour and are constructed of durable, low maintenance materials.	S29.1	 Development ensures that noise attenuation measures are designed and located with regard to the following:- (a) aesthetic quality and compatibility of the local streetscape; (b) physical accessibility; (c) provision for casual surveillance of public space from dwellings; (d) discouraging opportunities for concealment or vandalism.
O30	Development maintains the privacy of residential premises such that the residents' use of indoor and outdoor living areas is not unreasonably diminished.	S30.1	 Development of premises adjacent to an existing or proposed building containing a residential use, maintains the reasonable privacy of that use by ensuring the following:- (a) windows and outdoor areas (such as terraces and balconies) are located and designed so that they do not directly overlook or look into residential accommodation in the surrounding premises; (b) a building is sited and orientated to minimise the

	Specific Outcomes		Acceptable Solutions
			likelihood of overlooking occurring;(c) the inclusion of screening over an opening.
Place Makin	ng, Subtropical and Sustainable Design		(c) the metasion of server an opening.
031	Development provides buildings and public spaces that are responsive to the subtropical climate and coastal setting of Maroochydore.	\$31.1	Development reflects the following:- (a) a strong presence of nature and water through the following:- (i) orientation to open spaces and waterways; (ii) retention of significant views to waterways and natural landmarks; (iii) the fostering of tree planting and continuous vegetation; (iv) the incorporation of green walls and rooftop gardens where appropriate; (b) an open and permeable built environment through the following:- (i) ensuring a diversity of useable and sheltered outdoor places in a development; (ii) providing opportunities for informality; (iii) promoting access to urban open space; (c) a vernacular approach to building design through the following:- (i) complementing vernacular character; (ii) optimising opportunities for the northern orientation of habitable rooms.
032	Development provides for footpaths, walkways and other spaces intended primarily for pedestrians to be comfortable to use and adequately sheltered from excessive sunlight and inclement weather.	S32.1	 (QUT), August 2004 provides further guidance on subtropical design. Development adjacent to a public street or other public and semi-public space provides adequate and appropriate shelter along or around such spaces with:- (a) a minimum shelter width of:- (i) 3.2 metres provided for primary active frontages specified on Map 5.6 (Maroochydore PAC Master Planned Area Active Frontages, Gateways and Activity Nodes);and (ii) 2.7 metres provided for secondary active frontages specified on Map 5.6 (Maroochydore PAC Master Planned Area Active Frontages, Gateways and Activity Nodes);and (b) a shelter type that comprises one or more of the following:- (i) verandah; (ii) colonnade; (iii) awning; (iv) covered pergola; (v) arcade.
		S32.2 S32.3	 public squares or plazas which have a minimum of 50% of their area covered or shaded. Development for a building with a height of more than either three storeys or 12 metres does not create an unpleasant micro-climatic impact on a nearby pedestrian space, including the following:- (a) overshadowing; (b) wind tunnelling;
			(c) reflective glare. Note: An applicant may be requested by the Assessment Manager to provide evidence demonstrating the achievement of the following:-

	Specific Outcomes		Acceptable Solutions
		\$32.4	 (a) a shadow analysis for the summer and winter solstice and equinox at the times of 9am, noon and 3pm; (b) a wind affect analysis; (c) a solar incidence and reflection analysis; (d) evidence that hard landscaping and building materials are not highly reflective, or likely to create glare, or slippery or otherwise hazardous conditions. Development for a building with a height of more than either three storeys or 12 metres is designed to allow direct sunlight to reach more than 50% of outdoor public spaces for a minimum of 3 hours between 9am and 3pm on 21 June.
033	Development provides sun shading devices to all fenestrations in order to:- (a) shade buildings; (b) reduce glare; (c) minimise the entry of the sun in summer months and maximise the entry of the sun in winter months; (d) enrich the subtropical character; and (e) provide texture to building facades.	\$33.1	Development ensures that all doors and windows are protected by eaves, awnings, slab protrusions, balconies or the like to a minimum distance of 300mm set horizontally from the face of a building.
034	Queensland is leading the Nation in sustainable building policies through sustainable housing regulations, which include mandatory energy and water efficiency standards, and the use of alternative water sources for commercial buildings.	S34.1	Development is required to be constructed in accordance with the sustainability requirements specified in the building assessment provisions in Section 30 of the Building Act 1975, without limiting the use of emerging and market leading advances in sustainable construction solutions that are not prescribed in the building assessment provisions.
035	 Development promotes the sustainable use of resources through the following:- (a) using construction materials of the lowest embodied energy possible; (b) by using, where reasonably practical, recycled materials, provided the materials have the properties desired of any new materials used for the same purpose; (c) the minimisation of construction and operational waste; (d) using construction materials which emit minimum or zero volatile gases and cause minimum contamination to the natural environment during their useful life and upon disposal or reuse; (e) using materials which are derived from renewable sources; (f) using materials that a high level of capability for recycling. 	\$35.1 \$35.2 \$35.3 \$35.4	 Development ensures that at least 20% of the volume of construction materials comprise any or all of the following:- (a) reused resources; (b) materials with a high content (>50%) of recycled material; (c) materials with lifecycle energy of at least 30% less than the standard alternative product. Development uses non-toxic and low emission products including paints, floor coverings, sealants, adhesives and non-allergenic materials for furnishings. Development uses materials from local manufacturers and suppliers. Development uses materials which have minimal or recycled packaging.
O36	 Development is designed, constructed and operated to minimise the production of greenhouse gas emissions³³ by implementing a range of emission limiting measures including the following:- (a) microclimate and energy conservation measures for all private and public spaces; (b) use of solar power or other non-polluting, renewable energy sources to supply part or 	50017	No acceptable solution is nominated

³³ Council has identified a target of zero net carbon emissions by 2020 for development in the Master Planned Area. The *Planning Scheme Policy for the Maroochydore PAC Structure Plan* provides further standards for and guidance about the achievement of this target through implementation of an Energy Management Plan.

Amended 17 December 2010 (Maroochydore Structure Plan)

	Specific Outcomes		Acceptable Solutions
Housing	all of the development's energy needs; (c) use of the most energy efficient infrastructure systems; and (d) use of timing devices, motion sensors and dimming devices. <i>nd Residential Amenity</i>		
		1	
037	Development provides for medium to high density housing to be provided around activity nodes and key community focal points.		No acceptable solution is nominated
O38	Development for a residential building within a mixed use precinct must allow for a high standard of residential living and amenity, without jeopardising the creation of active street frontages.	S38.1	Development for a residential use, other than in the Residential Sub-precinct of the Maroochydore Central Precinct (Master Plan Unit) and the Maroochydore North and Dalton Drive West and South Precincts, occurs above ground storey.
039	Development ensures that a range of dwelling types and sizes are provided to facilitate social mix, meet changing demographic needs and provide opportunities for affordable living, in accordance with the relevant precinct intent.	\$39.1	Development ensures at least 10% of all dwelling units on a site are equal to or less than 100m ² in gross floor area.
040	Development ensures that the existing stock of low rental housing in the Master Planned Area is not depleted. ³⁴	S40.1	 Development ensures that an existing boarding house or hostel is not:- (a) demolished; (b) changed to another use including, in particular, a change of use to a backpackers accommodation or a private dwelling; or (c) subdivided by a community title development.
041	 Development provides private open space for each dwelling unit to suit expected user needs through the following:- (a) being clearly defined for private use; (b) being directly accessible from a main living area; (c) having dimensions capable of accommodating a variety of domestic outdoor recreational activities, and maximum year round use; (d) allowing for reasonable privacy, outlook, security and access to some direct sunlight. 	S41.1 S41.2	 Development provides private open space for each dwelling unit in the form of a courtyard, balcony or roof deck that is directly accessible from a main living area of the unit, having a total minimum area of:- (a) 25.0m² where at ground storey, with no dimension less than 3 metres; or (b) 10.0m², with no dimension less than 2.5 metres, where not at ground storey. Development ensures that a building is sited and designed such that there is sunlight to private open space of not less than 4 hours between 9am and 3pm on 21 lure.
042	Development provides at least one part of the on- site open space area as communal open space suitable for recreational activities such as barbeques, swimming, children's play and casual use.	S42.1	21 June. Development provides communal open space with at least one continuous area of not less than 60m ² and having a minimum dimension of 5 metres.
043	Development ensures that the main habitable areas and private open spaces are designed to be protected from direct overlooking, by building layout, location and design of windows and balconies, screening devices, distance or landscaping.	S43.1 S43.2	 Development provides for windows and balconies that are screened or obscured where they face directly into the following:- (a) the private open space or living area of any other dwelling; (b) the window of a commercial space which is within 9 metres of the window or balcony. Development ensures windows and balconies of an upper-level dwelling are designed to prevent overlooking of more than 50% of the private open space of any dwelling directly below.
044	Development provides for all housing to be designed to be flexible and comfortable for people with varying abilities and at different stages in	S44.1	Development provides adaptable housing which is designed in accordance with the provisions of <i>Australian Standard AS</i> 4299 – 1995: Adaptable

34 Development involving a site that contains existing low-rental residential housing must provide justification of the following: -

⁽a) whether a major reduction in low-cost rental accommodation is proposed;

⁽b) whether it is proposed to retain some form of affordable low income housing as part of the development;

⁽c) the availability of comparable accommodation in the locality;

⁽d) any adverse social and economic effects of the proposal;

⁽e) any arrangements to re-house displaced residents;

 ⁽f) the cumulative impact of the loss of low-cost rental accommodation;
 (g) the structural soundness and fire safety of any building involved, and cost of any necessary rectification work.

	Specific Outcomes		Acceptable Solutions
	their lives, incorporating universal design features		Housing.
	that include equitable access into entry and exit		
	areas throughout residential buildings.	S44.2	Development provides adaptable housing that incorporates the following universal design principles:-
			 (a) equitable use – the design is useful, appealing, and marketable to all potential home occupants with diverse abilities so that it avoids segregating or stigmatising any users;
			 (b) flexibility in use – the design accommodates a wide range of individual preferences and abilities;
			 (C) simple and intuitive use – the design accommodates all home occupants and creates ease of understanding for users, regardless of their experience, knowledge and language;
			 (d) easy to interpret – the design allows information to be communicated effectively to the home occupant, regardless of ambient conditions or the
			 user's sensory abilities; (e) safe and sensible to use (tolerance to error) – the design minimises hazards and adverse consequences of accidental or unintended
			 actions; (f) low physical effort – the design and product selection is easy, comfortable and efficient to use with minimal fatigue to accommodate a wide range of individual preferences and abilities;
			(g) size and space for approach and use – living spaces are designed to ensure sufficient area is provided for the home occupant to easily approach, reach and manipulate the elements within their home environment irrespective of
045	Development provides for buildings to be designed and sited to provide for acoustic privacy to the habitable rooms of residential dwellings.	S45.1	their size, posture and mobility. Development for a residential use in a mixed use building and other noise sensitive uses are acoustically treated in accordance with measures identified through the submission of noise impact report to avoid noise nuisance created by traffic, entertainment noise and other commercial operations. Any acoustic assessment is to be in accordance with <i>Planning Scheme Policy No.</i> 7 – Acoustic Environment Assessment.
O46	Development maximises opportunities for the cross ventilation of habitable rooms.		No acceptable solution is nominated
047	Development provides, where reasonably practicable, residents of a residential use with access to a non-mechanical clothes drying area.		No acceptable solution is nominated
Streetscapes	25	I	
048	Development provides landscaping that contributes to the character, amenity, utility and safety of the Maroochydore Principal Activity Centre including within public places and open space areas, streetscapes and streetscape interfaces.	S48.1	 Development provides a minimum of 10% of the site area as deep root landscaping which is:- (a) provided in natural ground; (b) clear of infrastructure other than stormwater infiltration devices which may be co-located with soft landscaping where coordinated with landscape amenity and screening; and (c) exclusive of hard paved areas, such as visitor car parking, refuse and letterbox hardstand areas, paths and the like.
		S48.2	Development provides shade trees located so as to cast shade onto pedestrian pathways, activity areas and open car parking areas. Development ensures that landscaping contributes to
			community safety and promotes safe access to buildings.

³⁵ These provisions are intended to supplement the *Code for Landscaping Design* of the *Maroochy Plan 2000*.

	Specific Outcomes		Acceptable Solutions
		S48.3	Development provides landscaping on top of podium levels and car parks and on balconies and verandas, where such front the street.
		S48.4	Development provides planter boxes that are an integral part of the building structure, are appropriately drained and do not exceed 0.6 metres in height.
		S48.5	Development provides for ground level car parking, open space areas and buffer areas to be landscaped and maintained so as to complement the character of the local area and any adjoining residential or public open space areas.
		S48.6	Development provides landscaping that maximises the use of local native plant species, including any appropriate local genetic stock.
		S48.7	Development provides for the use of primarily advanced trees and shrubs to soften large built form exteriors and to achieve screening of a minimum of 30% of the building elevation.
		S48.8	Development provides landscaping that complements the design of the built form and ensures that an attractive outlook is presented to publicly owned streets and particularly major roads that serve as gateway routes into the Maroochydore Principal Activity Centre.
		S48.9	Development provides footpath paving treatments and street furniture that integrate with adjoining development with setback areas and align with public footpaths.
		S48.10	
O49	Development which in order to comply with a minimum habitable floor level, has a ground storey that is different to the level of the adjoining street or other public space provides for the following:- (a) a high level of non-discriminatory pedestrian access to maintain an active		No acceptable solution is nominated
	frontage;(b) a ramp, stair or other element to facilitate pedestrian and vehicular access that is entirely accommodated within the site.		
O50	Development provides street furniture including but not limited to seating, drinking fountains, shade structures and shelters, litter bins, bicycle parking facilities, signs, bollards and lighting and which achieves the following:-		No acceptable solution nominated
	 (a) meets the needs of likely users; (b) contributes to the desired character of the locality; (c) meets all required safety standards; (d) is functional, robust and does not require a 		
	high level of maintenance;(e) is located to be easily accessed, serviced and		
051	maintained. Development provides for public art to be		No acceptable solution nominated
031	incorporated in the streetscape and the public domain as an essential element of urban		

	Specific Outcomes		Acceptable Solutions
	environment that engages users in the urban		
	environment.		
Car parkin	g and access ³⁶		4
052	Development provides for or contributes to the provision of consolidated or shared car parking which serves a variety of nearby uses.		No acceptable solution nominated
053	Development provides car parking at a rate that provides a reasonable level of access for private	S53.1	Development provides car parking at the rate specified in the Table below.
	vehicles visiting the Maroochydore Principal Activity Centre without encouraging or reinforcing reliance on private vehicles.		Use Number of Car Parking Spaces Business 1 space per 40m² of GFA where located within the Retail, Commercial, Main Street South, Main Street North and Community Facilities Sub- Precincts of the Maroochydore Central Precinct (Master Plan Unit) and the Plaza Parade, Sunshine Plaza, Occan Street and Government Precincts. Residential Where located within the Retail, Commercial, Main Street South, Main Street North and Community Facilities Sub-Precincts of the Maroochydore Central Precinct (Master Plan Unit) and the Plaza Parade, Sunshine Plaza, Ocean Street and Government Precincts:-
			- 4 spaces per 100m² GFA for greater than 30,000m² GFA. All other uses 1 space per 20m² where located within the Retail, Commercial, Main Street South, Main Street North Sub-Precincts of the Maroochydore Central Precinct (Master Plan Unit) and the Plaza Parade, Ocean Street and Government Precincts.
			Where the car parking rate for a particular use is not specified in the Table above, development provides can parking in accordance with the requirements of Schedule 2 of the Code for Transport, Traffic and Parking. Note: The Assessment Manager may consider a reduction in the minimum rate of car parking to be provided in conjunction with a particular development in the following circumstances:-
		853.2	 (a) shared or consolidated car parking is proposed to be provided; (b) the peak parking times of the proposed uses occur at different times; (c) the parking area is sufficient to meet the

³⁶ An applicant should also have regard to the *Code for Transport, Traffic and Parking* of the *Maroochy Plan 2000.*

	Specific Outcomes		Acceptable Solutions
			anticipated demands of all uses.
			Where a shared or consolidated car parking area is proposed to service uses on two or more separate land holdings, legal documentation or reciprocal easements will be required to ensure continuity of the shared parking arrangements.
054	 Development provides car parking which is designed to achieve the following:- (a) optimise safety and convenience for pedestrians; (b) provide direct routes for pedestrian access between car parking areas, a building and uses that the car parking serves and the street; (c) provide clearly visible pedestrian entry points. 		No acceptable solution nominated
055	Development in the Maroochydore Central Precinct (Master Plan Unit), Ocean Street Precinct, Government Precinct, Plaza Parade Precinct and Sunshine Plaza Precinct (Master Plan Unit), provides car parking areas and service areas that are not visible from a street or public open space.	S55.1 S55.2	 Development provides car parking areas, service areas and access driveways that are located so that they will not dominate the streetscape or unduly intrude upon pedestrian use of footpaths, through:- (a) the use of rear access lanes; (b) parking and service areas situated at the rear of the site, incorporated wholly within a building or below ground level, and shared driveways. Development provides vehicular access arrangements that do not ramp along boundary alignments edging the street, laneways, public open space and the like.
O56	Development in a precinct other than the Maroochydore Central Precinct (Master Plan Unit), Ocean Street Precinct, Government Precinct, Plaza Parade Precinct and Sunshine Plaza Precinct (Master Plan Unit) provides car parking and service areas that do not dominate the street frontage.	S56.2 S56.2	 bevelopment provides for any ground level car parking area to be:- (a) located behind or contained within a building and not visible from the street frontage; or (b) screened by a minimum 3 metre wide landscape buffer containing continuous shade tree planting. Development provides for loading docks to be fully enclosed and manoeuvring areas for service vehicles to be setback a minimum of 5 metres and not be adjacent
O57	Development provides for multi-deck car parking structures that are able to be adapted for future alternative residential, commercial or retailing		to or visible from the street. No acceptable solution nominated
058	uses. Development provides for car parking structures that do not result in adverse amenity impacts or nuisance to adjoining residential development.	S58.1	 Development provides for car parking structures that achieve the following:- (a) minimise reliance on artificial lighting and mechanical ventilation; (b) where reasonably practicable, provide natural ventilation to underground parking structures by means of ventilation grilles and structures that are:- (i) integrated into the overall facade and landscape design of the development; (ii) located away from the primary street facade; and (iii) oriented away from a window of a habitable room and private open space area.
O59	Development for a mixed use building provides clearly marked, safe and secure car parking for residents which is physically separated from the car parking provided for other building users.		No acceptable solution nominated
O60	Development provides where reasonably practicable, for private vehicles access to:- (a) occur from rear service lanes; and (b) be consolidated or shared with adjoining premises.		No acceptable solution nominated

	Specific Outcomes		Acceptable Solutions
O61	Development provides for vehicular access to be appropriately located so as to ensure safety, minimise congestion and maintain the integrity of the road transport infrastructure network.	S61.1	Development provides for vehicular access in accordance with <i>Planning Scheme Policy No.6 Transport, Traffic and Parking</i> regarding location and sight distances.
Cultural I	Heritage		
O62	Development provides for the identification and protection of sites, places and areas having indigenous cultural heritage significance.		No acceptable solution is nominated
Design fo	r Safety		
063	Development provides buildings and public spaces that enhance safety and minimise opportunities for crime.	S63.1 S63.2	 Development ensures that a building which adjoins public open space or a community facility is designed in accordance with the following:- (a) residential uses, balconies and living room windows which allow for street level activation and overlooking opportunities; (b) external walls extend for no more than 5 metres, without the provision of features to allow casual surveillance; (c) fences or walls, which adjoin the public open space area or community facility are:- (i) transparent; or (ii) of an open design for a minimum of 50% of the fence area; or (iii) less than 1.2 metres in height; (d) lighting is provided consistent with a style and level of illumination that is appropriate to the setting; (e) clear sightlines are maintained throughout multi level or underground car parks; (f) ceilings and vertical structures within commercial car parks are delineated in a grid design to provide adequate visibility throughout the car park. Development ensures that casual surveillance of public and communal areas, including public transport facilities and pedestrian paths, is optimised through minimising concealed areas and maximising continuous sight lines. Development ensures that public toilets are located in a reas of high activity so that public surveillance is maximised, without being visually intrusive.
		863.3	
O64	Development ensures that public open space and other public areas (particularly key pedestrian routes) are lit to a consistently high standard to improve the actual and perceived safety of users.	S64.1	Development ensures that all publicly accessible areas designed for night time use are well lit with vandal resistant fixtures.

2.5.4 Overall Outcomes for the State Government Precinct

- (1) Development comprises a regional health facility together with a mix of medium-high intensity residential uses, business premises allied with the regional health facility, such as medical, research and technology related activities and a range of convenience retail premises and other uses which are provided to support the local community.
- (2) Development provides that if the health facility does not proceed, the State government land is developed for alternative government facilities appropriate to locate within the Maroochydore Principal Activity Centre.
- (3) Development ensures that any alternative State government facility is compatible with surrounding land uses and does not cause a traffic problem or have adverse impacts on the operation of the road transport network and minimises amenity impacts upon adjacent residential dwellings.
- (4) Development is reflective and responsive to the environmental constraints of the land and contributes to the subtropical character of the Maroochydore Principal Activity Centre.
- (5) Development provides a high level of amenity, embraces sustainable practices and is reflective of the surrounding character of the area with a transitioning of building height, bulk and scale at the edges of the precinct.
- (6) Development encourages public transport accessibility and use, walking and cycling.
- (7) Development has access to development infrastructure and essential services.

2.5.5 Overall Outcomes for the Dalton Drive West Precinct

- (1) Development comprises a mix of uses including high quality medium intensity residential uses, commercial uses as well as other uses and infrastructure (i.e. an electricity substation) necessary to service the Maroochydore Principal Activity Centre.
- (2) Development ensures that any commercial uses and in particular, any retail premises established in the precinct support and do not compete with the mixed use retail core area of the Maroochydore Principal Activity Centre.
- (3) Development provides for a major homemaker centre and ancillary showroom uses to be established as an integrated development on proposed Lot 1 identified on a plan being part of Lot 3 on SP 204749 provided that the proposed development incorporates design measures that minimise the apparent bulk and scale of buildings and emphasise the importance of the development site as a gateway fronting Maroochy Boulevard and Dalton Drive.
- (4) Development reflects a high level of design detail in terms of the architectural quality of buildings, the type and size of signage and the quality of landscape treatments, both within the road reserve and development sites.
- (5) Development provides for a range of residential dwelling choices including multiple dwelling units, residential care facilities and appropriate forms of short term accommodation to also be established in the precinct.
- (6) Development provides for Dalton Drive to be extended from Maroochy Boulevard to the major north-south connection road in the Maroochydore Central Precinct (Master Plan Unit) and to be established as a landscaped boulevard incorporating public transport infrastructure, wide pedestrian paths and limited lot access for vehicles.
- (7) Development creates permeable street blocks that provide convenient and direct access through the precinct, particularly for pedestrians and cyclists and creates public and semi-public spaces as community focal points within the precinct.
- (8) Development provides a high level of amenity, embraces sustainable practices and contributes to the sub-tropical character of the Maroochydore Principal Activity Centre.
- (9) Development maintains a high level of residential amenity having regard to traffic, noise, dust, odour, lighting and other locally specific impacts.
- (10) Development is supported by community facilities, open space and recreational areas and appropriate social and physical infrastructure to support the needs of the local community.
- (11) Development responds to land constraints, including but not limited to topography, bushfire and flooding constraints.
- (12) Development mitigates any adverse impacts on adjoining areas of environmental significance, including creeks, gullies, waterways, wetlands, coastal areas, habitats and vegetation through location, design, operation and management requirements and ensures that the Dalton Lakes Drainage Reserve continues to function as a water management area and buffer to the Sunshine Motorway and Maroochy Boulevard.
- (13) Development is not to exceed the development entitlements specified for the precinct so as to avoid any adverse impact on the mixed use retail core area of the Master Planned Area or the efficient provision of infrastructure in particular road transport infrastructure.

		Specific Outcomes	Acceptable Solutions
Intent for th		e Government Precinct	
01		elopment complies with the following intent for recinct:-	No acceptable solution is nominated
	(a)	development comprises a regional health facility or other government facility appropriate to establish in the Maroochydore Principal Activity Centre if	
	(b)	the regional health facility does not proceed; development comprises a mix of medium- high intensity residential uses and commercial uses allied with the regional	
	(c)	health facility, such as medical, research and technology related activities and other supporting uses; development provides a high level of	
		accessibility, primarily by public transport infrastructure, with development being permeable and providing for a series of bicycle and pedestrian routes to adjoining precincts;	
	(d)	development provides for Dalton Drive to be established as a landscaped boulevard incorporating public transport infrastructure, wide pedestrian paths and limited lot access for vehicles;	
	(e)	development provides a built form that is sympathetic to adjoining development, with a transitioning of building height, bulk and scale on the fringes of the precinct.	
Intent for th	he Dalt	on Drive West Precinct	
02	the p	clopment complies with the following intent for recinct:-	No acceptable solution is nominated
	(a)	 development comprises: (i) a homemaker centre on proposed Lot 1 identified on a plan being part of Lot 3 on SP 204749; (ii) ancillary showroom development; and (iii) a mix of medium intensity residential 	
	(b)	and commercial uses; development provides a transitional area for the mixed use retail core area located predominantly in the Maroochydore Central Bracinet (Master Plan Unit);	
	(c)	Precinct (Master Plan Unit); development for medium density residential uses (including any proposed residential care facility and short term accommodation which support the regional health facility) is located in the southern part of the precinct;	
	(d)	residential development in the remainder of the precinct is located above ground level in order to facilitate mixed use development and foster active street frontages;	
	(e)	development creates permeable street blocks that provide convenient and direct access through the precinct particularly for pedestrians and cyclists and creates public and semi-public spaces as community focal points within the precinct such that a gated community is the antithesis of what is sought for this precinct;	
	(f)	development provides for Dalton Drive to be established as a landscaped boulevard incorporating significant tree planting, public transport infrastructure, wide pedestrian paths and limited lot access for vehicles;	

2.5.6 Specific Outcomes for the State Government Precinct and the Dalton Drive Precinct

West

	$\langle \rangle$	Specific Outcomes	Acceptable Solutions
	(g)	development provides for Dalton Drive to be extended from Maroochy Boulevard to	
		the major north-south connection road in the	
		Maroochydore Central Precinct (Master	
		Plan Unit) as specifically identified on Map	
		5.7 (Maroochydore PAC Master Planned	
		Area Maroochydore Central Precinct	
		(Master Plan Unit) Sequence of	
	(h)	Development and Infrastructure); development to the north of the Dalton	
	(11)	Drive east-west extension and west of the	
		Main street is integrated with the adjoining	
		development in the Maroochydore Central	
		Precinct (Master Plan Unit), having regard	
		to block size, access arrangements, intended	
		uses and built form and stormwater flow requirements;	
	(i)	development provides for appropriate	
	(1)	buffering to the Sunshine Motorway and the	
		Dedicated transit corridor (CAMCOS), such	
		that development achieves a high level of	
		amenity and the safety and efficiency of	
		these major transport infrastructure elements is maintained;	
	(j)	development provides for significant urban	
	U/	open space to be created across the	
		northern-eastern part of the precinct to the	
		east of the Main street so as to create a	
		"green gateway" character, accommodate	
		bicycle and pedestrian infrastructure to the	
		Parkland Sub-precinct in the Maroochydore Central Precinct (Master Plan Unit) and	
		accommodate flood conveyance functions;	
	(k)	development provides for the Dalton Lakes	
		Drainage Reserve to continue to function as	
		a water management area and buffer to the	
		Sunshine Motorway and Maroochy Boulevard;	
	(1)	development provides a built form that is	
	(1)	sympathetic to adjoining development, with	
		a transitioning of building height, bulk and	
		scale on the edges of the precinct.	
Mix of Uses			
03		opment in the State Government Precinct	No acceptable solution is nominated
	-	des for a maximum of 20% of gross floor area developed for residential uses.	
	10 00	de veroped for residential dees.	
Developmen			
04		opment in Dalton Drive West Precinct	No acceptable solution is nominated.
	-	les for the following:-	
	(a)	the establishment of 1 showroom being a	
		homemaker centre on proposed Lot 1 identified on a plan being part of Lot 3 on	
		SP 204749 having a gross floor area not	
		exceeding 15,000m ² ;	
	(b)	all other showrooms to have a maximum	
	$\langle \cdot \rangle$	gross floor area of 3,000m ² per tenancy;	
	(c)	the total maximum floor area of all other existing and approved commercial uses	
		being convenience restaurant, fast food	
		store, restaurant, shop and shopping	
		complex to not exceed 10,000m ² for the	
		precinct.	
Built Form	D i		
05		opment does not exceed the maximum	No acceptable solution is nominated
		ing height specifically identified on Map 5.5 oochydore Master Planned Area Height of	
		lings and Structures).	
06		opment does not exceed the following plot	 No acceptable solution is nominated
	ratio:-	2.0 where in a 6 storey building height	

	Specific Outcomes		Acceptable Solutions
	area;		
	(b) 1.5 where in a 4 storey building height area.		
07	Development occurs in a cohesive and integrated		No acceptable solution is nominated
	manner, and provides for the following:-		
	(a) buildings oriented towards Dalton Drive;		
	(b) a high level of accessibility by public		
	transport; (c) a permeable layout of streets, paths and		
	public spaces that facilitates public		
	accessibility;		
	(d) a series of pedestrian and bicycle links to		
	adjoining mixed use development and open		
	space;		
	(e) a transitioning of building bulk and scale		
	on the edges of the sub-precinct where smaller scale development adjoins.		
08	Development in the Dalton Drive West Precinct		No acceptable solution is nominated
00	provides for the following:-		
	(a) showroom development that maintains a		
	strong built form along Dalton Drive and		
	incorporates land uses that activate the		
	Dalton Drive frontage;		
	(b) car parking that is located behind buildings		
	and does not dominate the street frontage;(c) consolidated access points to Dalton Drive;		
	(d) buffering to the Sunshine Motorway and the		
	dedicated transit corridor (CAMCOS).		
09	Development maintains the safety and efficiency of	S9.1	Development does not provide direct vehicular access
	the Dalton Drive extension to Maroochy		from the Dalton Drive Extension to the Maroochy
	Boulevard.		Boulevard Extension.
010	Development ensures the Dalton Lakes Drainage Reserve continues to function as a water	S10.1	Development maintains the Dalton Drive Drainage Reserve in its current form.
	management area and buffer to the Sunshine		Reserve in its current form.
	Motorway and Maroochy Boulevard.		
			1

2.5.7 Overall Outcomes for the Dalton Drive South Precinct

- (1) Development comprises medium intensity residential uses, including residential care facilities and short term accommodation uses which supports the regional health facility or other government facility proposed to be established in the State Government Precinct.
- (2) Development provides a range of residential dwelling choices including accommodation buildings, multiple dwelling units and the like.
- (3) Development provides for only limited commercial uses and other uses that meet the convenience needs of the residents of the precinct.
- (4) Development provides a high level of amenity, embraces sustainable practices and is reflective of the surrounding character of the area.
- (5) Development provides for Dalton Drive to be established as a landscaped boulevard incorporating public transport infrastructure, wide pedestrian paths and limited lot access for vehicles.
- (6) Development maintains a high level of residential amenity having regard to traffic, noise, dust, odour, lighting and other locally specific impacts.
- (7) Development is supported by community facilities, open space and recreational areas and appropriate social and physical infrastructure to support the needs of the local community.
- (8) Development responds to land constraints, including flooding constraints.
- (9) Development mitigates any adverse impacts on adjoining areas of environmental significance, including creeks, gullies, waterways, wetlands, coastal areas, habitats and vegetation and bushland through location, design, operation and management requirements and ensures that the Dalton Lakes Drainage Reserve continues to function as a water management area and buffer to the Sunshine Motorway and Maroochy Boulevard.

2.5.8 Specific Outcomes for the Dalton Drive South Precinct

	Specific Outcomes	Acceptable Solutions			
	Intent for the Dalton Drive South Precinct				
01	Development complies with the following intent for	No acceptable solution is nominated			
	the precinct:-				
	(a) development predominantly comprises				
	medium intensity residential uses, including				
	residential care facilities and forms of short term accommodation which support the				
	regional health facility or other government				
	facility proposed to be established in the State				
	Government Precinct;				
	(b) development provides for only limited				
	commercial uses and other uses that meet the				
	convenience needs of the residents of the				
	precinct;				
	 (c) development provides for Dalton Drive to be established as a landscaped boulevard 				
	incorporating public transport infrastructure,				
	wide pedestrian paths and limited lot access				
	for vehicles;				
	(d) in the event that a second access road is				
	provided from the Sunshine Motorway				
	connecting to Dalton Drive development				
	incorporates appropriate landscape screening				
	and acoustic treatment to protect residential amenity and provide an attractive appearance				
	to the gateway into the Principal Activity				
	Centre;				
	(e) development provides for the Dalton Lakes				
	Drainage Reserve to continue to function as a				
	water management area and buffer to the				
	Sunshine Motorway and Maroochy				
Built Form	Boulevard.				
Built Form O2	Development does not exceed the maximum	No acceptable solution is nominated			
02	building height specifically identified on Map 5.5	no acceptable solution is nominalea			
	(Maroochydore PAC Master Planned Area				
	Height of Buildings and Structures).				
03	Development does not exceed a plot ratio of 1.5.	No acceptable solution is nominated			

	Specific Outcomes		Acceptable Solutions
04	Development ensures that the Dalton Lakes Drainage Reserve continues to function as a water management area and buffer to the Sunshine Motorway and Maroochy Boulevard.	S4.1	Development maintains the Dalton Lakes Drainage Reserve in its current form.

2.5.9 Overall Outcomes for the Aerodrome Road Precinct

- (1) Development predominantly comprises medium intensity residential uses and commercial uses.
- (2) Development recognises the role of Aerodrome Road as a gateway entry to the Maroochydore Principal Activity Centre and major tourist route and provides for it to be established as a landscaped boulevard with transit and pedestrian priority, limited lot access for vehicles, high quality building presentation and coordinated advertising and signage.
- (3) Development provides for the establishment of key transit nodes at major intersections along Aerodrome Road.
- (4) Development provides for bicycle and pedestrian infrastructure which connects major transit stations within the Maroochydore Principal Activity Centre to the Cotton Tree waterfront and the eastern surf beaches.
- (5) Development provides a high level of amenity, embraces sustainable practices and contributes to the subtropical character of the Maroochydore Principal Activity Centre.

2.5.10 Specific Outcomes for the Aerodrome Road Precinct

	Specific Outcomes	Acceptable Solutions
Intent for th	e Aerodrome Road Precinct	
01	Development complies with the following intent for the precinct:-	No acceptable solution is nominated
Place makin	 (a) development predominantly comprises medium intensity residential uses and commercial uses with short term or permanent residential uses occurring generally at floor levels above the ground storey; (b) development facilitates and supports the creation of Aerodrome Road as an attractive landscaped boulevard with transit and pedestrian priority; (c) development with a frontage to Aerodrome Road and for rear access to lots to be obtained from other streets where reasonably practicable; (d) development provides for bicycle and pedestrian infrastructure which connects the interim transit interchange and the transit station and interchange (CAMCOS) to the Cotton Tree waterfront and the eastern surf beaches. 	
02	Development in a key activity node activates street frontages at the ground storey and incorporates coordinated building design and streetscape treatments in order to create a sense of place.	 S2.1 Development in an activity node specified on Map 5.6 (Maroochydore PAC Master Planned Area Active Frontages, Gateways and Activity Nodes) incorporates the following:- (a) uses such as small scale catering premises (cafe's) and retail premises (shops) at the ground storey; (b) a transit stop for the regional priority bus service; (c) appropriate signage and pavement markings as part of a comprehensive way finding system for the safe and convenient use of cyclists and pedestrians; (d) climber structures and concrete seating blocks which create a vegetated canopy and barrier between pedestrians and vehicles where ramp access is provided to a site; (d) branding elements which define and unify the urban environment such as sculptural markers, banners, custom light poles, sculptural tree surrounds and grates.
Built Form		
03	Development does not exceed the maximum building height specifically identified on Map 5.5 (Maroochydore Master Planned Area Height of Buildings and Structures).	No acceptable solution is nominated

	Specific Outcomes	Acceptable Solutions
04	 Development does not exceed the following plot ratio:- (a) 3.0 where in a 6 storey building height area on a lot fronting First Avenue; (b) 2.0 where in a 6 storey building height area elsewhere; (c) 1.5 where in a 4 storey building height area. 	No acceptable solution is nominated
05	Development supports or facilitates pedestrian linkages to the Cotton Tree waterfront and the eastern surf beaches.	No acceptable solution is nominated

2.5.11 Overall Outcomes for the Government Precinct

- (1) Development predominantly comprises high intensity offices and a range of government uses including the Law Courts, police station and other State government uses which function as the administrative hub of the Maroochydore Principal Activity Centre.
- (2) Development provides for limited short term or permanent residential uses as part of mixed use buildings.
- (3) Development encourages public transport accessibility and use, walking and cycling.
- (4) Development provides for the Cornmeal Creek Plaza to be established and to function as a community meeting space and public square which is connected with the urban open space along Cornmeal Creek and Cotton Tree Park and framed by and integrated with adjoining buildings and development.
- (5) Development provides a high level of amenity, embraces sustainable practices and contributes to the subtropical character of the Maroochydore Principal Activity Centre.
- (6) Development is designed to withstand and appropriately respond to the predicted impacts of river flooding and storm surge.

Specific Outcomes			Acceptable Solutions
Intent for the	he Go	vernment Precinct	
01	Dev	velopment complies with the following intent for	No acceptable solution is nominated
	the	precinct:-	
	(a)	development predominantly comprises high	
	. ,	intensity business premises in conjunction	
		with a range of government uses including the	
		Law Courts, police station and other State	
		government uses which function as the	
		administrative hub of the Maroochydore	
		Principal Activity Centre;	
	(b)	development provides uses such as catering	
		premises and retail premises which activate	
		the street frontages at the ground storey as	
		specified on Map 5.6 (Maroochydore PAC Master Planned Area Active Frontages,	
		Gateways an Activity Nodes);	
	(c)	development provides for limited short term	
	(0)	or permanent residential uses to occur only at	
		floor levels above the ground storey;	
	(d)	development provides for the Cornmeal	
		Creek Plaza to be established and to function	
		as a community meeting space and public	
		square which is connected with the urban	
		open space along Cornmeal Creek and Cotton	
		Tree Park and framed by and integrated with	
	(e)	adjoining buildings and development; development with frontage to First Avenue is	
	(e)	appropriately setback to allow the creation of	
		wide footpaths, which accommodate high	
		quality streetscaping and enhanced bicycle	
		and pedestrian movement;	
	(f)	development incorporates a central public	
		parking facility;	
	(g)	development adequately takes into account	
		flood risk and hazards.	
Built Form			 <u> </u>
02	Dev	elopment does not exceed the maximum	No acceptable solution is nominated
		ding height specifically identified on Map 5.5	
	(Ma	roochydore Master Planned Area Height of	
	Buil	dings and Structures).	

2.5.12 Specific Outcomes for the Government Precinct

	Specific Outcomes	Acceptable Solutions
03	Development does not exceed a plot ratio of 3.	No acceptable solution is nominated
04	Development provides a built form that appropriately frames and integrates with the central civic plaza and the Cornmeal Creek Promenade creating a human scale and facilitating active frontages.	No acceptable solution is nominated
05	Development provides buildings along First Avenue that are setback to create wide footpaths.	No acceptable solution is nominated
O6	Development facilitates and supports connections to the Cornmeal Creek open space corridor and Cotton Tree Park.	No acceptable solution is nominated

2.5.13 Overall Outcomes for the Ocean Street Precinct

- (1) Development comprises high intensity mixed-use residential and commercial development incorporating a significant amount of short term or permanent residential uses and some offices and limited retail and catering uses.
- (2) Residential development and tourist accommodation is provided at an appropriate scale and integrates with and enhances the fabric of the Maroochydore Principal Activity Centre.
- (3) Development activates the street and waterside frontages and provides for mid-block connections which facilitate a high level of pedestrian permeability throughout the precinct.
- (4) Development fronting the Maroochy River provides for visual and pedestrian links from Duporth Avenue to the Maroochy River waterfront.
- (5) Development encourages public transport accessibility and use, walking and cycling.
- (6) Development provides a high level of amenity, embraces sustainable practices and contributes to the subtropical character of the Maroochydore Principal Activity Centre.
- (7) Development recognises the role of the precinct as the traditional heart of the Maroochydore Principal Activity Centre and reflects this role through urban design and public art treatments that celebrate its history and ongoing importance as a major activity node.
- (8) Development is designed to withstand and appropriately respond to the predicted impacts of river flooding and storm surge.
- (9) Development is not to exceed the development entitlements specified for the precinct so as to avoid any adverse impact on the mixed use retail core area of the Master Planned Area or the efficient provision of infrastructure in particular road transport infrastructure.

2.5.14 Specific Outcomes for the Ocean Street Precinct

	Specific Outcomes	Acceptable Solutions
Intent for the O1	 Specific Outcomes <i>he Ocean Street Precinct</i> Development complies with the following intent for the precinct:- (a) development predominantly comprises high intensity mixed-use residential/commercial development incorporating a significant amount of short term or permanent residential uses together with some offices at floor levels above the ground storey and small scale retail and catering premises generally at the ground storey; (b) development having a frontage to Horton Parade, Ocean Street, Duporth Avenue south of Ocean Street, Cornmeal Parade and Cornmeal Creek provides uses such as cafes and retail uses that activate the street and waterside frontages at the ground storey as specified on Map 5.6 (Maroochydore PAC Master Planned Area Active Frontages, Gateways and Activity Nodes); (c) development provides for mid-block connections which facilitate a high level of pedestrian permeability throughout the precinct; (d) development provides for visual links (direct sight lines) and pedestrian links from Duporth Avenue through to the Maroochy River waterfront; (e) development adequately takes into account flood risk and hazard. 	No acceptable solution is nominated
Developme O2	ent Entitlements Development in the Ocean Street Precinct provides	No acceptable solution is nominated
04	Development in the Ocean Succe Freehold provides	two acceptable solution is nominated

	Specific Outcomes	Acceptable Solutions
	for the total maximum floor area of a shopping complex to not exceed 15,000m ² gross floor area.	
Built For	rm	
03	Development does not exceed the maximum building height specifically identified on Map 5.5 (Maroochydore Master Planned Area Height of Buildings and Structures).	No acceptable solution is nominated
04	Development does not exceed the following plot ratio:- (a) 3.5 where on a lot west of Duporth Avenue; (b) 3.0 where on a lot east of Duporth Avenue.	No acceptable solution is nominated
05	Development provides for mid block connections which facilitate a high level of pedestrian permeability throughout the precinct.	No acceptable solution is nominated.

2.5.15 Overall Outcomes for the Maroochydore North Precinct

- (1) Development predominantly provides low-medium intensity commercial and residential development including offices, small scale shops, short term and permanent residential uses and certain community uses and special uses such as educational establishments, child care centres, churches and community meeting halls.
- (2) Development provides a range of residential dwelling choices including multiple dwelling units and other residential uses with the highest intensity of development located near centres and along major public transport routes.
- (3) Development provides for an efficient road network with Southern Drive extended to connect Amaroo Court with Maroochydore Road and Primary School Court and Pikki Street extended to connect with Southern Drive and Evans Street.
- (4) Development provides a high level of amenity, embraces sustainable practices, reflects the surrounding character of the area and incorporates a transitioning of building height, bulk and scale at the edges of the precinct.
- (5) Development maintains a high level of residential amenity having regard to traffic, noise, dust, odour, lighting and other locally specific impacts.
- (6) Development is supported by community facilities, open space and recreational areas and appropriate social and physical infrastructure to meet the needs of the local community.
- (7) Development responds to land constraints, including flooding constraints.

2.5.16 Specific Outcomes for the Maroochydore North Precinct

	Specific Outcomes	Acceptable Solutions
Intent for	the Maroochydore North Precinct	
01	Development complies with the following intent for the precinct:- (a) development predominantly comprises low- medium intensity commercial/residential	No acceptable solution is nominated
	development including offices, small scale shops and short term and permanent residential uses, certain community uses and special uses such as educational establishments, child care centres, churches and community meeting halls;	
	 (b) development having a frontage to nominated streets activates frontages at the ground storey as specified on Map 5.6 (Maroochydore PAC Master Planned Area Active Frontages, Gateways and Activity Nodes); 	
	 (c) development provides for Southern Drive to be extended to connect Amaroo Court with Maroochydore Road and for Primary School Court and Pikki Street to be extended to connect with Southern Drive and Evans Street; 	
	(d) development provides a built form that is sympathetic to established low intensity residential uses to the west and north, with a transitioning of building heights, bulk and scale on the fringes of the precinct.	
Built Form O2	n Development does not exceed the maximum building height specifically identified on Map 5.5 (Maroochydore Master Planned Area Height of Buildings and Structures).	No acceptable solution is nominated
03	 Development does not exceed the following plot ratio:- (a) 2.0 where in a 6 storey building height area; (b) 1.5 where in a 4 storey building height area or a 3 storey building height area. 	No acceptable solution is nominated
04	Development provides the landscape and frontage treatments and other urban design elements for the site specified on Map 5.6 (Maroochydore PAC Master Planned Area Active Frontages, Gateways and Activity Nodes).	No acceptable solution is nominated
05	Development ensures that a building achieves the	No acceptable solution is nominated

	Specific Outcomes	Acceptable Solutions
	 following:- (a) provides an appropriate transition in scale from the higher intensity precincts to the established low intensity residential uses to the west and north; (b) contributes to a cohesive streetscape; (c) provides for a human scale at street level and adjoining public spaces, parkland and pedestrian thoroughfares. 	
06	 Development provides for the following:- (a) Southern Drive to be extended to connect with Amaroo Court to Maroochydore Road; (b) Primary School Court and Pikki Street to be extended to link Southern Drive and Evans Street. 	No acceptable solution is nominated

145

2.5.17 Overall Outcomes for the Maroochy Boulevard Precinct

- (1) Development predominantly provides medium intensity commercial/residential development including offices and smaller scale shops and showrooms and short term or permanent residential uses.
- (2) Development provides a range of residential dwelling choices including multiple dwelling units and other residential uses with the highest intensity of development located near centres and along major public transport routes.
- (3) Development provides for an efficient road network necessary to support the role of the Maroochydore Principal Activity Centre.
- (4) Development provides for a road connection across Maroochy Boulevard midway between the Dalton Drive extension and Plaza Parade providing a direct link to the Maroochydore Central Precinct (Master Plan Unit).
- (5) Development provides a built form which reinforces the gateway function of Maroochy Boulevard and contributes to a sense of arrival into the Maroochydore Principal Activity Centre.
- (6) Development ensures that showrooms incorporate design measures that minimise the apparent bulk and scale of buildings and emphasise the importance of Maroochy Boulevard as a gateway.
- (7) Development reflects a high level of design detail in terms of the architectural quality of buildings, the type and size of signage and the quality of landscape treatments, both within the road reserve and development sites.
- (8) Development provides a high level of amenity, embraces sustainable practices, reflects the surrounding character of the area and incorporates a transitioning of building height, bulk and scale on the edges of the precinct.
- (9) Development mitigates any adverse impacts on adjoining areas of environmental significance, including creeks, gullies, waterways, wetlands, coastal areas, habitats and vegetation and bushland by adopting thoughtful approaches to the location, design, operation and management of development.
- (10) Development protects and enhances the significant vegetation in the Trail Nature Reserve on the corner of Maroochy Boulevard and Millwell Road and provides appropriate landscaping along Cornmeal Creek.
- (11) Development is supported by community facilities, open space and recreational areas and appropriate social and physical infrastructure to meet the needs of the local community.
- (12) Development responds to land constraints, including flooding constraints.
- (13) Development is not to exceed the development entitlements specified for the precinct so as to maintain the desired mixed use character of the precinct and avoid any adverse impact on the mixed use retail core area of the Master Planned Area or the efficient provision of infrastructure in particular road transport infrastructure.

2.5.18 Specific Outcomes for the Maroochydore Boulevard Precinct

	Specific Outcomes	Acceptable Solutions
Intent for	r the Maroochydore Boulevard Precinct	
01	Development complies with the following intent for the precinct:-	No acceptable solution is nominated
	 (a) development predominantly comprise medium intensity commercial/residenti- development including offices, and smalle scale shops and showrooms with short terr or permanent residential uses located at floo levels above the ground storey; 	al er en
	 (b) development on streets having a nominate active frontage as specified on Map 5. (Maroochydore PAC Master Planned Are Active Frontages, Gateways and Activit Nodes) comprises cafes, restaurants, shop and other pedestrian generating uses on the ground floor; 	6 a y s
	 (c) development does not detract from or compete with the retail core area of the Master Planned Area; 	
	 (d) development protects and enhances the significant vegetation in the Trail Nature Reserve on the corner of Marooch Boulevard and Millwell Road; 	e
	 (e) development provides urban open spac bicycle and pedestrian infrastructure an appropriate landscaping along Cornme Creek; 	d
	(f) development provides for a road connection	n

Specific Outcomes across Maroochy Boulevard midway between the Dalton Drive extension and Plaza Parade to provide a direct linkage between the		Acceptable Solutions
the Dalton Drive extension and Plaza Parade		
to provide a direct linkage between the		
Maroochy Boulevard Precinct and the		
Maroochydore Central Precinct (Master Plan		
Unit), as specifically identified on Map 5.7		
(Maroochydore PAC Master Planned Area		
Maroochydore Central Precinct Sequence		
		<u> </u>
		No acceptable solution is nominated
of goods contained wholly indoors.		
		No acceptable solution is nominated
oochydore Master Planned Area Height of		
ings and Structures).		
opment fronting Maroochy Boulevard	S4.1	Development fronting Maroochy Boulevard has a
des for buildings to be of a consistent height		minimum height of 8 metres.
rames Maroochy Boulevard as the gateway		
to the Maroochydore Principal Activity		
e.		
opment does not exceed a plot ratio of:-		No acceptable solution is nominated
2.5 where in a 6 storey building height area		
· · · · · · · · · · · · · · · · · · ·		
-		
		No acceptable solution is nominated
		No acceptable solution is nominated
•		
		No acceptable solution is nominated
r of Maroochy Boulevard and Millwell Road.		
opment provides open space and appropriate		No acceptable solution is nominated
· ·		No acceptable solution is nominated
		<i>I</i>
aroochydore Principal Activity Centre.		
	of Development and Infrastructure). Idements Iopment provides for the following:- any shop and shopping complex development in the precinct to not exceed 10,000m ² gross floor area; a showroom to have a maximum gross floor area of 3,000m ² per tenancy with the display of goods contained wholly indoors. Iopment does not exceed the maximum ing height specifically identified on Map 5.5 roochydore Master Planned Area Height of lings and Structures). Iopment fronting Maroochy Boulevard des for buildings to be of a consistent height frames Maroochy Boulevard as the gateway to the Maroochydore Principal Activity 'e. Iopment does not exceed a plot ratio of:- 2.5 where in a 6 storey building height area on a lot south of Plaza Parade; 2.0 where in a 6 storey building height area on a lot north of Plaza Parade; or 1.5 where in a 4 storey building height area. Iopment ensures that a building achieves the ving:- provides an appropriate transition in scale from the higher intensity precincts to established low intensity residential uses to the west and north; contributes to a cohesive streetscape; provides for a human scale at street level and adjoining public spaces, parkland and pedestrian thoroughfares. Iopment provides open space and appropriate caping along the Cornmeal Creek corridor, ding pedestrian and cyclist linkages to ing precincts. Iopment provides a direct linkage between the ochydore Central precinct (Master Plan Unit) unshine Cove to enhance accessibility within	of Development and Infrastructure). lements lopment provides for the following:- any shop and shopping complex development in the precinct to not exceed 10,000m ² gross floor area; a showroom to have a maximum gross floor area of 3,000m ² per tenancy with the display of goods contained wholly indoors. lopment does not exceed the maximum ing height specifically identified on Map 5.5 roochydore Master Planned Area Height of lings and Structures). lopment fronting Maroochy Boulevard des for buildings to be of a consistent height frames Maroochy Boulevard as the gateway to the Maroochydore Principal Activity 'e. S4.1 lopment does not exceed a plot ratio of:- 2.5 where in a 6 storey building height area on a lot south of Plaza Parade; 2.0 where in a 6 storey building height area on a lot north of Plaza Parade; or 1.5 where in a 4 storey building height area. lopment ensures that a building achieves the ving:- provides an appropriate transition in scale from the higher intensity precincts to established low intensity residential uses to the west and north; contributes to a cohesive streetscape; provides for a human scale at street level and adjoining public spaces, parkland and pedestrian thoroughfares. lopment retains significant vegetation on the r of Maroochy Boulevard and Millwell Road. lopment provides open space and appropriate caping along the Commeal Creek corridor, ding precincts. lopment provides a direct linkage between the ochydore Central precinct (Master Plan Unit) unshine Cove to enhance accessibility within

2.5.19 Overall Outcomes for the Plaza Parade Precinct

- (1) Development provides for the following:-
 - (a) small scale retail and catering premises to be established in the area directly abutting the Maud Canal linking Sunshine Plaza to the retail core area of the Maroochydore Central Precinct (Master Plan Unit);
 - (b) medium and high intensity offices to be established in the area west of the Maud Canal retail link and the transit station and interchange;
 - (c) a mix of uses including commercial uses and residential uses to be established in the area east of the Maud Canal retail link.
- (2) Development provides for the activation of the transit plaza, street and waterside frontages.
- (3) Development facilitates a high level of accessibility between the transit station and interchange (CAMCOS), the Sunshine Plaza and the Retail Sub-precinct of the Maroochydore Central Precinct (Master Plan Unit).
- (4) Development provides for a public pedestrian promenade to be constructed along the frontages of the Maud Canal that acts as a link connecting Sunshine Plaza to the transit station and interchange (CAMCOS) and extending through to connect with the Main street in the Maroochydore Central Precinct (Master Plan Unit).
- (5) Development provides a high level of amenity, embraces sustainable practices and contributes to the subtropical character of the Maroochydore Principal Activity Centre.
- (6) Development is supported by community facilities, open space and recreational areas and provides for Maud Canal to function as a key element of the urban open space infrastructure network.
- (7) Development responds to land constraints, including flooding constraints.

2.5.20 Specific Outcomes for the Plaza Parade Precinct

	Specific Outcomes	Acceptable Solutions
Intent for th	he Plaza Parade Precinct	
01	Development complies with the following intent for the precinct:-	No acceptable solution is nominated
	 (a) development predominantly comprises medium and high intensity commercial development where:- (i) development west of the Maud Canal retail link is limited predominantly to offices so as to maintain separation from noise generating activities; 	
	 (ii) development east of the Maud Canal retail link consists of mixed-use buildings incorporating commercial uses and short term or permanent residential uses located at floor levels above the ground storey; 	
	(b) development having a frontage to the nominated streets and waterways activates frontages at the ground storey as specified on Map 5.6 (Maroochydore PAC Master Planned Area Active Frontages, Gateways and Activity Nodes);	
	 (c) development facilitates a high level of accessibility between the transit station, the Sunshine Plaza and the Retail Sub-precinct of the Maroochydore Central Precinct (Master Plan Unit); 	
	(d) development provides for Maud Canal to function as a key element of the urban open space infrastructure network that is accessible from adjacent development and the bicycle and pedestrian infrastructure network.	
Built Form		
02	Development does not exceed the maximum building height specifically identified on Map 5.5 (Maroochydore Master Planned Area Height of Buildings and Structures).	No acceptable solution is nominated
03	Development does not exceed the following plot ratio:-	No acceptable solution is nominated

	Specific Outcomes		Acceptable Solutions
	(a) 3.0 where in a 10 storey building height area;(b) 2.5 where in a 6 storey building height area.		
04	Development ensures that a building achieves the following:-		No acceptable solution is nominated
	 (a) provides an appropriate transition in scale from the higher intensity precincts to established low intensity residential uses to the west and north; 		
	 (b) contributes to a cohesive streetscape; (c) provides for a human scale at street level and adjoining public spaces, parkland and pedestrian thoroughfares. 		
Permeal	bility and Accessibility		
05	Development facilitates a high level of accessibility to the interim public transit interchange, the transit station and interchange (CAMCOS) and other parts of the Maroochydore Central Precinct (Master Plan Unit).		No acceptable solution is nominated
O6	 Development provides for the following:- (c) a public pedestrian promenade in public ownership extending along the full frontage of the Maud Canal from Plaza Parade to the transit station and interchange (CAMCOS); (d) shade structures, landscaping and directional signage to be installed within the promenade. 	S6.1	Development provides a public pedestrian promenade along the full length of Maud Canal from Plaza Parade to the transit station and interchange (CAMCOS) designed and constructed in accordance with the specifications shown on Figure 5.1 (Maroochydore Public Pedestrian Promenade Location and Design).

2.5.21 Overall Outcomes for the Sunshine Plaza Precinct (Master Plan Unit)

- (1) Development is consistent with an approved master plan for the precinct.
- (2) Development provides for the precinct to operate as one part only of the mixed use retail core area of the Maroochydore Principal Activity Centre.
- (3) Development provides predominantly for higher order comparison shopping.
- (4) Development does not compromise the existing and planned road transport infrastructure network for the whole of the Maroochydore Principal Activity Centre.
- (5) Development encourages public transport, cycling and walking and establishes an attractive pedestrian environment.
- (6) Development incorporates high quality building design and an active street front address and provides a high level of permeability to surrounding precincts.
- (7) Development provides car parking structures and access to car parking structures that do not dominate the street frontage or create conflict with the achievement of street activation, pedestrian/cycle movement and safety outcomes.
- (8) Development ensures that the shopping centre is integrated with the broader Maroochydore Principal Activity Centre, that there are active frontages along Maroochydore Road, Plaza Parade, Horton Parade and Southern Drive and that there is activation of and public access to the public pedestrian promenade extending along Maud Canal and Cornmeal Creek.
- (9) Development ensures that internalised shopping malls do not take the place of or detract from the provision of active frontages providing opportunities for social interaction and connectivity with the interface of the surrounding precincts in the Maroochydore Principal Activity Centre.
- (10) Development facilitates a high level of accessibility and legibility between the traditional town centre (Ocean Street Precinct) and the new town centre being the Maroochydore Central Precinct (Master Plan Unit).
- (11) Development makes a positive contribution to the streetscape and provides detailed architectural treatments that provide interest along key road frontages and corners.
- (12) Development provides a high level of amenity, embraces sustainable practices and contributes to the subtropical character of the Maroochydore Principal Activity Centre.
- (13) Development is supported by community facilities, open space and recreational areas and provides for Cornmeal Creek and the Maud Canal to function as key elements of the urban open space infrastructure network.
- (14) Development provides for short term or permanent residential uses to occur above the ground storey of a building as part of a mixed use development.
- (15) Development responds to land constraints, including flooding constraints.
- (16) Development provides for Southern Drive to be extended to connect Amaroo Court to Maroochydore Road.
- (17) Development provides for the Sunshine Plaza shopping complex to be integrated with and connected to the transit station and interchange (CAMCOS) and the Retail Sub-precinct of the Maroochydore Central Precinct (Master Plan Unit) by a public pedestrian promenade constructed along the full length of Cornmeal Creek and the Maud Canal and extending from Sunshine Gardens to the transit station and interchange (CAMCOS).
- (18) Development is not to exceed the development entitlements specified for the precinct so as to avoid delaying or compromising the development of the Maroochydore Central Precinct (Master Plan Unit) or adversely impacting on the efficient provision of infrastructure, in particular the existing and proposed road hierarchy and transport infrastructure necessary to service the Maroochydore Principal Activity Centre.

2.5.22	Specific Outcomes for the Sunshine Plaza Precinct (Master Plan Unit)	
--------	--	--

	Specific Outcomes	Acceptable Solutions
Inter	nt for the Sunshine Plaza Precinct (Master Plan Unit)	
01	Development complies with the following intent for the precinct:-	No acceptable solution is nominated
ļ	I	

		Specific Outcomes		Acceptable Solutions
	(a)	development predominantly comprises a		
		medium intensity mixed-use retail core:-		
		(i) which accommodates a significant		
		quantity of the existing retail uses		
		established in the Master Planned Area;		
		and		
		(ii) where further expansion of retail		
		premises including the additional		
		28,000m ² gross floor area, in addition to		
		the area approved at 1 January 2000 or		
		part thereof, including a second		
		department store or further higher order		
		comparison shopping:-		
		(A) is dependent upon the provision of		
		the transport infrastructure		
		necessary to service the existing		
		and further development of the		
		Sunshine Plaza Precinct (Master		
		Plan Unit); and		
		(B) does not jeopardize the proposed		
		road hierarchy and transport		
		infrastructure necessary to service		
	1	the Maroochydore Principal		
	1	5 1		
	(1-)	Activity Centre;		
	(0)	where development may provide for short term		
	1	or permanent residential uses located on a		
	1	floor level above the ground storey to occur as		
		part of mixed use development;		
	(c)	development having a frontage to nominated		
		streets and waterways activates frontages at		
		the ground storey as specified on Map 5.6		
		(Maroochydore PAC Master Planned Area		
		Active Frontages, Gateways and Activity		
		Nodes);		
	(d)	development having a frontage to Plaza		
		Parade contributes to the establishment of an		
		attractive pedestrian environment;		
	(e)	development facilitates a high level of		
		accessibility to the interim transit interchange,		
		the transit station and interchange		
		(CAMCOS) and the Maroochydore Central		
		Precinct (Master Plan Unit);		
	(f)	development provides for Cornmeal Creek		
	Ň	and the Maud Canal to function as key		
		elements of the urban open space		
		infrastructure network that are accessible		
		from adjacent development and bicycle and		
		pedestrian infrastructure networks;		
	(g)	development provides for Southern Drive to		
	(5)	be extended to connect Amaroo Court to		
	1	Maroochydore Road.		
Developmer	nt Enti	5		
O2		elopment provides for the following:-		No acceptable solution is nominated.
02				no acceptable solution is nominated.
	(a)			
	1	premises in the precinct to not exceed		
	1	28,000m ² gross floor area in addition to the		
	1	area approved at 1 January 2000;		
	(b)			
	1	for the Sunshine Plaza Precinct (Master Plan		
	1	Unit) or any part thereof to be dependent		
	1	upon the following:-		
	l			
		(i) the provision of transport		
		(i) the provision of transport		
		(i) the provision of transport infrastructure necessary to service the		
		 the provision of transport infrastructure necessary to service the existing and any further development of the Sunshine Plaza Precinct (Master 		
		 the provision of transport infrastructure necessary to service the existing and any further development of the Sunshine Plaza Precinct (Master Plan Unit) taking account of the 		
		 the provision of transport infrastructure necessary to service the existing and any further development of the Sunshine Plaza Precinct (Master Plan Unit) taking account of the planned development of the 		
		 the provision of transport infrastructure necessary to service the existing and any further development of the Sunshine Plaza Precinct (Master Plan Unit) taking account of the planned development of the Maroochydore Principal Activity 		
		 the provision of transport infrastructure necessary to service the existing and any further development of the Sunshine Plaza Precinct (Master Plan Unit) taking account of the planned development of the Maroochydore Principal Activity Centre, including the provision of the 		
		 the provision of transport infrastructure necessary to service the existing and any further development of the Sunshine Plaza Precinct (Master Plan Unit) taking account of the planned development of the Maroochydore Principal Activity Centre, including the provision of the road infrastructure network through 		
		 the provision of transport infrastructure necessary to service the existing and any further development of the Sunshine Plaza Precinct (Master Plan Unit) taking account of the planned development of the Maroochydore Principal Activity Centre, including the provision of the 		

	(ii) the establishment of strong linkages		Acceptable Solutions
	with other precincts within the		
	Maroochydore Principal Activity		
	Centre and in particular the provision		
	of the public pedestrian promenade		
	and other urban design elements and		
	treatments necessary to create a high		
	level of integration and connectivity		
	between the mixed use retail core area		
	in the precinct and the Maroochydore		
	Central Precinct (Master Plan Unit);		
	(iii) the provision of urban open space		
	infrastructure and community facilities		
	necessary to service the existing and any further development of the		
	Sunshine Plaza Precinct (Master Plan		
	Unit) which are planned to be provided		
	within the Maroochydore Central		
	Precinct (Master Plan Unit);		
	(iv) the creation of an attractive and high		
	quality town centre development that		
	contributes to the development of the		
	Maroochydore Principal Activity		
	Centre as a subtropical coastal city		
	centre with streets and public spaces		
	that are highly permeable, activated		
Built Form	and comfortable for pedestrians.		
03	Development does not exceed the maximum		No acceptable solution is nominated
05	building height specifically identified on Map 5.5		No acceptable solution is nominaled
	(Maroochydore Master Planned Area Height of		
	Buildings and Structures).		
04	Development provides for parking areas and access	S4.1	Development provides for parking to be located to the
	to be designed and located:-		rear, within or underneath buildings.
	(a) so that they do not dominate the street		
	frontage or conflict with street activation,		Development ensures that the façade of above ground
	pedestrian and cycle movement and safety;	S4.2	parking structures avoids expressing sloping ramps or
	(b) so that they do not undermine the character		features with an excessive vertical or horizontal
	and visual attraction of the Maroochydore		emphasis by sleeving with active retail and commercial uses.
	Principal Activity Centre;		uses.
	(c) to ensure that no parking area is a dominant		Development ensures that the openings in parking
	visual element of the Maroochydore Principal Activity Centre, the site on which it is		structure facades are screened to hide the parking
	developed or the streetscape; and	S4.3	operation as much as possible.
	(d) to provide sufficient universally accessible		I I I I I I I I I I I I I I I I I I I
	car parks, which are seamlessly connected to		Development provides universally accessible car parks
	pedestrian pathways.		which are connected to accessible pedestrian pathways
	F		without any lip or step.
		S4.4	
05	Development does not exceed a plot ratio of 2.0.		No acceptable solution is nominated
	<i>ty and Accessibility</i>		To acceptable solution is nonlinated
06	Development facilitates a high level of accessibility		No acceptable solution is nominated
	to the interim transit interchange and the transit		
	station and interchange (CAMCOS) and other parts		
	of the Maroochydore Central Precinct (Master Plan		
	Unit).	a= :	
07	Development provides for the following:-	S7.1	Development provides a public pedestrian promenade
	(a) a public pedestrian promenade in public		along the full frontage of Cornmeal Creek and the Maud
	ownership extending along the full frontage		Canal to the transit station and interchange (CAMCOS)
	of Cornmeal Creek and the Maud Canal to		designed and constructed in accordance with the
	the transit station and interchange		specifications shown on Figure 5.1 (Maroochydore
	(CAMCOS); (b) shade structures landscening and directional		Public Pedestrian Promenade Location and Design).
	(b) shade structures, landscaping and directional signage to be installed within the promenade		
	signage to be installed within the promenade. Development extends Southern Drive to connect		No acceptable solution is nominated
08			no acceptance solution is nominated
08	1		
	Amaroo Court to Maroochydore Road.		No acceptable solution is nominated
08 09	Amaroo Court to Maroochydore Road. Development is carried out in accordance with the		No acceptable solution is nominated.
	Amaroo Court to Maroochydore Road.		No acceptable solution is nominated.

	Specific Outcomes	Acceptable Solutions	
O10	Development ensures that Cornmeal Creek and Maud Canal function as primary open space links that are accessible from adjoining development sites and major movement networks within the Maroochydore Principal Activity Centre.	No acceptable solution is nominated	

2.5.23 Overall Outcomes for the Maroochydore Central Precinct (Master Plan Unit)

- (1) Development is consistent with an approved master plan for the precinct.
- (2) Development provides the widest range and highest order of future retail, commercial, administrative, community, cultural, and entertainment activities and incorporates civic, government, recreation and cultural functions of regional significance.
- (3) Development provides for a combination and intensity of uses that establish the precinct as the pre-eminent central business district for the Sunshine Coast sub-region and creates a true city centre/heart for the Maroochydore Principal Activity Centre.
- (4) Development provides for the highest concentration of future core retailing that together with the Sunshine Plaza Precinct (Master Plan Unit) forms the retail core area of the Maroochydore Principal Activity Centre.
- (5) Development provides for the city centre to be supported by and co-located with a high frequency public transport infrastructure network including the transit station and interchange (CAMCOS) and the civic plaza.
- (6) Development provides for residential and tourist accommodation to be provided at an appropriate scale that supports the viability of the Maroochydore Principal Activity Centre and integrates with and enhances the fabric of the Maroochydore Principal Activity Centre.
- (7) Development provides a range of dwelling types and sizes to facilitate social mix, meet changing demographic needs and provide opportunities for affordable living.
- (8) Development provides a high level of amenity, embraces sustainable practices and contributes to the subtropical character of the Maroochydore Principal Activity Centre.
- (9) Development provides significant public open space areas including malls, plazas, parks and gardens.
- (10) Development maximises public transport accessibility and use and encourages walking and cycling.
- (11) Development is integrated with development and infrastructure within the other developed precincts of the Maroochydore Principal Activity Centre.
- (12) Development responds to land constraints, including flooding constraints.
- (13) Development provides for a large expanse of central parkland focused on the Maud Canal including the waterway area and provides for a wide range of informal active and passive recreation facilities and gathering spaces.
- (14) Development is not to exceed the development entitlements specified for the precinct so as to avoid adversely impacting upon the efficient provision of infrastructure in particular transport infrastructure.
- (15) Development provides for the establishment of the infrastructure planned for the precinct as specified on the structure plan maps and recognises the critical link between infrastructure provision and in the Maroochydore Central Precinct (Master Plan Unit) and the future sustainable development of the Maroochydore Principal Activity Centre.

2.5.24 Specific Outcomes for the Maroochydore Central Precinct (Master Plan Unit)

	Specific Outcomes	Acceptable Solutions
Intent for	the Parkland Sub-Precinct	
01	Development complies with the following intent for the Parkland Sub-precinct:-	No acceptable solution is nominated
	 (a) development comprises urban open space that provides the green spine and open space centerpiece for the Maroochydore Principal Activity Centre and accommodates a civic plaza, district recreation park, local recreation park and gathering spaces; (b) development ensures that the Maud Canal provides a key landscape and recreational feature and an appropriate level of flood immunity for the balance of the Maroochydore Central Precinct (Master Plan Unit); (c) development ensures that the Maud Canal promotes interconnectivity to the following:- (i) sub-precincts within the Maroochydore Central Precinct (Master Plan Unit); (c) development ensures that the Maud Canal promotes interconnectivity to the following:- (i) sub-precinct within the Maroochydore Central Precinct (Master Plan Unit) by providing connections between the Retail Sub-precinct and the Community Facilities Sub-precinct; 	

Specific Outcomes Acceptable Solutions (ii) precinct external to the Maroochydore Central Precinct (Master Plan Unit), in particular, the Plaza Prande Precinct and the Sunshine Plaza Precinct (Master Plan Unit); Acceptable Solutions (iii) areas external to the Master Planned Area by providing connections between the Retail Sub-precinct and the areas to the east of the Master Planned Area; (i) development provides for the civic plaza and the transit plaza to be established and to function as community meeting spaces and public squares which are connected with the urban open space along the Maud Canal and framed by and integrated with adjoining buildings and development; No acceptable solution is nominated O2 Development complies with the following intent for the Community Facilities Sub-precinct: No acceptable solution is nominated (b) development complies with the precinct functions as the community facilities infrastructure consisting of a proposel regional library, local community facilities in diministration space and a regional arts centre and urban open space infrastructure including a public amphitheatre; No acceptable solution is nominated (b) development complies with the precinct functions as the community facilities Sub-precinct; No acceptable solution is nominated (c) development nowing the the Makand Sub- precinct, as well as the transit station and interschange (CAMCOS) and transit plaza on the other side of the adjoining urban open space in the Parkland Sub-precinct; No acceptable solution is nominated O3 Deveelopment complies with the following intent for the		Specific Outcomes	
Central Precinct (Master Plan Unit), in particular, the Plaza Precinct (Master Plan Unit); Image: Central Link, the Plaza Precinct (Master Plan Unit); (iii) areas external to the Master Planned Area by providing connections between the Retail Sub-precinct. Image: Central Link, the Plaza Precinct (Master Planned Area by providing connections between the Retail Sub-precinct. (ii) development provides for the civic plaza and the transit plaza to be established and to function as community meeting spaces and public squares which are connected with the urban open space along the Maud Canal and framed by and integrated with adjoining buildings and development; (iii) development visually, functionally and physically integrates with the Community Facilities Sub-precinct. O2 Development complies with the following intent for the Community Facilities Sub-precinct. O3 Development ensures that the precinct functions as the community early function is a proposed regional library, local community cent; functions as the community hard for the Maroochydore Principal Activity Centre which is connected to the pedestrian dominated Main Street, the civic plaza, public amphitheatre and other elements of the urban open space in the Parkland Sub- precinct, as well as the transit station and interchange (CAMCOS) and transit plaza on the other side of the Maud Canal and the interim transit interchange: (c) development provides a built form which frames and activates the civic plaza and the other elements of the adjoining urban open space in the Parkland Sub-precinct. (O3 Development complies with the following intent for the Retail Sub-precinct: No acceptable solution			Acceptable Solutions
Image: Control of the Plaza Parade Precinct and the Sumshine Plaza Precinct (Master Planu Unit); (iii) areas external to the Master Planued Area by providing connections between the Retail Sub-precinct and the areas to the east of the Master Planued Area; (i) development provides for the civic plaza and the transit plaza to be established and to function as community meeting spaces and public squares which are connected with the urban open space along the Maud Conal and framed by and integrated with adjoining buildings and development; (e) development visually, functionally and physically integrates with the Community Facilities Sub-precinct. Intent for the Community Facilities Sub-precinct: (a) development comprises with the following intent for the Community Facilities Sub-precinct: 02 Development comprises community facilities infrastructure consisting of a proposed regional library, local community care infrastructure including a public amphitheatre; No acceptable solution is nominated (b) development ensures that the precinct functions as the community fract including a public amphitheatre; No development provides than Street, the civic plaza, public amphitheatre; (c) development provides a built form which frames and activates the civic plaza, and the other side of the Maud Conal and the interim transit interchange: No acceptable solution is nominated (c) development provides a built form which frames and activates the civic plaza and the other elements of the Retail Sub-precinct. No acceptable solution is nominated (c) development provides a built form which frames and activates the civic plaza and the other elements of the Retail Sub-precinct. No acceptable solution is nominated			
Unity: (iii) areas external to the Master Planned Area by providing connections between the Retail Sub-precinct and the areas to the east of the Master Planned Area; (d) development provides for the civic plaza and the transi plaza to be established and to function as community meeting spaces and public argures which are connected with the urban open space along the Maud Canal and framed by and the evelopment; (e) development visually, functionally and physically integrates with the Community Facilities Sub-precinct. Intent for the Community Facilities Sub-precinct: (a) development comprises with the following intent for the Community Facilities Sub-precinct: O2 Development comprises community facilities infrastructure consisting of a proposed regional library, local community energing and scentre and urban open space infrastructure including a public amphitheatre: No acceptable solution is nominated (b) development ensures that the precinct functions as the community the the rais station and interchange: No acceptable solution is nominated (c) development provides a built form which frames and activates the civic plaza, public amphitheatre: (c) development provides a built form which frames and activates the civic plaza and the other side of the Maud Canal and the interim transit interchange: No acceptable solution is nominated (d) development provides a built form which frames and activates the civic plaza and the other elements of the Retail Sub-precinct. No acceptable solution is nominated (d) development provides a built form which frames and activates the civic plaza and the other elements of the Retail Sub-p		× //	
(iii) area: external to the Master Planned Area by providing connections between the Retail Sub-precinct and the areas to the east of the Master Planned Area; (d) development provides for the civic plaza and the transit plaza to be established and to function as community meeting spaces and public squares which are connected with the urban open space along the Maud Canal and framed by and integrated with adjoining buildings and development; (e) development visually, functionally and physically integrates with the Community Facilities Sub-precinct. Duent for the Community Facilities Sub-precinct O2 Development complies with the following intent for the Community Facilities Sub-precinct: (a) development comprises community facilities infrastructure consisting of a proposed regional library, local community centre, meeting spaces, administration space and a regional arts centre and urban open space infrastructure including a public amphitheatre; No acceptable solution is nominated (b) development ensures that the precinct functions as the community heart for the Maroochydore Principal Activity Centre which is connected to the epdestrian dominated Main Street, the civic plaza, public amphitheatre and other elements of the urban open space in the Parkland Sub- precinct, as well as the transit plaza on the other side of the Maud Canal and the interim transit interchange; No acceptable solution is nominated O3 Development provides a built form which frames and activates the civic plaza and the oflowing intent for the Retail Sub-precinct:- (a) development predominantly comprises a high No acceptable solution is nominated		the Sunshine Plaza Precinct (Master Plan	
Image: Sub-precinct: and the areas to the cast of the Master Planned Area; (d) development provides for the civic plaza and the transit plaza to be established and to function as community meeting spaces and public squares which are connected with the urban open space along the Maud Canal and framed by and integrated with adjoining buildings and development; (e) development visually, functionally and physically integrates with the Community Facilities Sub-precinct. Intent for the Community Facilities Sub-precinct: (a) development complies with the following intent for the Community Facilities Sub-precinct: (a) development comprises community facilities infinstructure consisting of a proposed regional library, local community centre, meeting spaces, administration space and a regional arts centre and urban open space infrastructure including a public amphitheatre; No acceptable solution is nominated (b) development ensures that the precinct functions as the community heart for the Maroochydore Principal Activity Centre which is connected to the edestrian dominated Main Street, the civic plaza, public amphitheatre; No development provides a built form which frames and activates the civic plaza and the other elements of the other side of the Maud Canal and the interim transit interchange: No acceptable solution is nominated (D3) Development complex with the following intent for the Retail Sub-precinct:- (a) development provides a built form which frames and activates the civic plaza, and derivelopment, elements of the adjoining urban open space in the Parkland Sub-precinct. No acceptable solution is nominated			
Retail Sub-precinct and the areas to the east of the Master Planned Area; (d) development provides for the civic plaza and the transit plaza to be established and to function as community meeting spaces and public squares which are connected with the urban open space along the Maud Canal and framed by and integrated with adjoining buildings and development; (e) development visually, functionally and physically integrates with the Community Facilities Sub-precinct. Ditent for the Community Facilities Sub-precinct : (a) development comprises community facilities infrastructure consisting of a proposed regional library, local community facilities succentre and urban open space infrastructure including a public amplitheatre: No acceptable solution is nominated (b) development comprises community facilities infrastructure consisting of a proposed regional library, local community facilities administration space and a regional ans centre and urban open space infrastructure including a public amplitheatre and other elements of the urban open space in the Parkland Sub-precinct. No acceptable solution is nominated (b) development ensures that the precinct functions as the community heart for the Maroochydore Principal Activity Centre and other elements of the urban open space in the Parkland Sub-precinct. No acceptable solution is nominated (c) development provides a built form which frames and activates the civic plaza and the other elements of the adjoing urban open space in the Parkland Sub-precinct. No acceptable solution is nominated (c) development provides a built form which frames and activates the civic plaza and the other elements of the adjoing urban open space in the Parkland Sub-precinct. No			
east of the Åaster Planned Area: (d) development provides for the civic plaza and the transit plaza to be established and to function as community meeting spaces and public aguares which are connected with the urban open space along the Maud Canal and framed by and integrated with adjoining buildings and development; (e) development visually, functionally and physically integrates with the Community Facilities Sub-precinct. O2 Development complies with the following intent for the Community Facilities Sub-precinct. (a) development complies with the following at a regional arts centre and urban open space infrastructure including a public anphitheatre; No acceptable solution is nominated (b) development ensures that the precinct functions as the community heart for the Maroochydore Principal Activity Centre which is connected to the pedestrian dominated Main Street, the civic plaza, public amphitheatre and other elements of the other side of the Maud Canal and the interimit transit interchange; No acceptable solution is nominated O3 Development provides a built form which frames and activates the civic plaza and the other idee and active cortexic. No acceptable solution is nominated O3 Development precinct. (a) development precinct. No acceptable solution is nominated			
(d) development provides for the civic plaza and the transit plaza to be established and to function as community meeting spaces and public squares which are connected with the urban open space along the Maud Canal and framed by and integrated with adjoining buildings and development; (e) development visually, functionally and physically integrates with the Community Facilities Sub-precinct. D2 Development visually, functionally and physically integrates south the following intent for the Community Facilities Sub-precinct: (a) development complies community facilities infrastructure consisting of a proposed regional library, local community center, meeting spaces, administration space and a regional arts centre and urban open space infrastructure including a public amphitheatre; (b) development ensures that the precinct functions as the community heart for the Maroochydore Principal Activity Centre which is connected to the pedestrian dominated Main Street, the civic plaza, public amphitheatre and other elements of the urban open space in the Parkland Sub- precinct, as well as the transit station and interchange (CAMCOS) and transit plaza on the other side of the Maud Canal and the interim transit interchange; (c) development provides a built form which frames and activates the civic plaza and the other elements of the adjoining urban open space in the Parkland Sub-precinct to create a human scale and pedestrian friendly environment.			
Intent for the Community activities gaces and public squares which are connected with the urban open space along the Maud Canal and framed by and integrated with adjoining buildings and development; (e) development visually, functionally and physically integrates with the Community Facilities Sub-precinct. Intent for the Community Facilities Sub-precinct: (a) development complies with the following intent for the Community Facilities Sub-precinct: (a) development comprises community facilities infrastructure consisting of a proposed regional library, local community carter, meeting spaces, administration space and a regional arts centre and urban open space infrastructure including a public amphitheatre; No acceptable solution is nominated (b) development ensures that the precinct functions as the community Centre which is connected to the pedestrian dominated Main Street, the civic plaza, public amphitheatre and other ald walls and the interim transit interchange; (c) development precinct so the transit station and interchange (CAMCOS) and transit plaza on the other side of the Maud Canal and the interim transit interchange; (c) development provides a built form which frames and activates the civic plaza, public amphitheatre and other one persone in the Parkland Sub-precinct. No acceptable solution is nominated 103 Development complies with the following intent for the Retail Sub-precinct: No acceptable solution is nominated (a) development predominantly comprises a high No acceptable solution is nominated			
function as community meeting spaces and public squares which are connected with the urban open space along the Maud Canal and framed by and integrated with adjoining buildings and development; (e) development visually, functionally and physically integrates with the Community Facilities Sub-precinct. Intent for the Community Facilities Sub-precinct: (a) development comprises community facilities infrastructure consisting of a proposed regional librar, local community center, meeting spaces, administration space and a regional arts centre and urban open space infrastructure including a public amphilibratre; No acceptable solution is nominated (b) development provides a built form which frames and activates the civic plaza, public anphilibrater and other elements of the urban open space in the Parkland Sub-precinct to create a human scale and pedsetrian friendly environment. No acceptable solution is nominated Intent for the Retail Sub-precinct: (a) development comprises a high No acceptable solution is nominated			
public squares which are connected with the urban open space along the Maud Canal and framed by and integrated with adjoining buildings and development; (e) development visually, functionally and physically integrates with the Community Facilities Sub-precinct Intent for the Community Facilities Sub-precinct Development complies with the following intent for the Community Facilities Sub-precinct:- (a) development comprises community facilities infrastructure consisting of a proposed regional library, local community centre, meeting spaces, administration space and a regional arts centre and urban open space infrastructure circluding a public amphitheatre; No acceptable solution is nominated (b) development ensures that the precinct functions as the community heart for the Maroochydore Principal Activity Centre which is connected to the pedestrian dominated Main Street, the civic plaza, public amphitheatre and other elements of the urban open space in the Parkland Sub-precinct. No acceptable solution is nominated (c) development provides a built form which frames and activates the civic plaza and the other elements of the adjoining urban open space in the Parkland Sub-precinct to create a human scale and pedestrian formally appearing the precinct in the Arkland Sub-precinct. No acceptable solution is nominated (03) Development complies with the following intent for the Retail Sub-precinct:- No acceptable solution is nominated			
framed by and integrated with adjoining buildings and development: (e) (b) development visually, functionally and physically integrates with the Community Facilities Sub-precinct O2 Development complies with the following intent for the Community Facilities Sub-precinct: (a) development complies community facilities infrastructure consisting of a proposed regional library, local community community facilities, administration space and a regional arts centre and urban open space infrastructure including a public amphitheatre; (b) development ensures that the precinct functions as the community heart for the Maroochydore Principal Activity Centre which is connected to the pedestrian dominated Main Street, the civic plaza, public amphitheatre and other elements of the urban open space in the Parkland Sub-precinct, as well as the transit station and interchange; (c) development provides a built form which frames and activates the civic plaza and the other elements of the adjoining urban open space in the Parkland Sub-precinct to create a human scale and pedestrian friendly environment. No acceptable solution is nominated O3 Development precimet: (a) development precimet: (a) development precimet to create a human scale and pedestrian friendly environment.			
buildings and development; (e) development visually, functionally and physically integrates with the Community Facilities Sub-precinct. Intent for the Community Facilities Sub-precinct: 02 Development complies with the following intent for the Community Facilities Sub-precinct:- (a) development comprises community facilities infrastructure consisting of a proposed regional library, local community centre, meeting spaces, administration space and a regional arts centre and urban open space infrastructure including a public amphitheatre; (b) development ensures that the precinct functions as the community heart for the Manoochydore Principal Activity Centre which is connected to the pedestrian dominated Main Street, the civic plaza, public amphitheatre and other elements of the urban open space in the Parkland Sub-precinct, as well as the transit station and interchange; (c) development provides a built form which frames and activates the civic plaza and the other elements of the adjoining urban open space in the Parkland Sub-precinct to create a human scale and pedestrian friendly environment. Intent for the Retail Sub-precinct: (a) development complies with the following intent for the Retail Sub-precinct:- (a) development preciominantly comprises a high 		urban open space along the Maud Canal and	
(e) development visually, functionally and physically integrates with the Community Facilities Sub-precinct. Intent for the Community Facilities Sub-precinct No acceptable solution is nominated (02 Development complies with the following intent for the Community Facilities Sub-precinct (a) (a) (b) (c) (c)			
Intent for the Community Facilities Sub-precinct. No acceptable solution is nominated O2 Development complies with the following intent for the Community Facilities Sub-precinct: (a) development comprises community facilities infrastructure consisting of a proposed regional library, local community centre, meeting spaces, administration space and a regional arts centre and urban open space infrastructure including a public amphitheatre; (b) development ensures that the precinct functions as the community Centre which is connected to the pedestrian dominated Main Street, the civic plaza, public amphitheatre and other elements of the urban open space in the Parkland Sub-precinct, as well as the transit station and interchange (CAMCOS) and transit plaza on the other side of the Maud Canal and the interim transit interchange; (c) development provides a built form which frames and activates the civic plaza and the other elements of the adjoining urban open space in the Parkland Sub-precinct O3 Development complies with the following intent for the Retail Sub-precinct:-(a) development complies a high			
Facilities Sub-precinct. Intent for the Community Facilities Sub-precinct: 02 Development complies with the following intent for the Community Facilities Sub-precinct:- (a) development comprises community facilities infrastructure consisting of a proposed regional atis centre and urban open space infrastructure including a public amphitheatre; (b) development ensures that the precinct functions as the community heart for the Maroochydore Principal Activity Centre which is connected to the pedestrian dominated Main Street, the civic plaza, public amphitheatre and other elements of the urban open space in the Parkland Sub-precinct. (c) development provides a built form which frames and activates the civic plaza and the other elements of the adjoining urban open space in the Parkland Sub-precinct coreate a human scale and pedestrian friendly environment. No acceptable solution is nominated Intent for the Retail Sub-precinct: (a) development complies with the following intent for the Retail Sub-precinct: (a) development complies with the following intent for the Retail Sub-precinct: No acceptable solution is nominated			
Intent for the Community Facilities Sub-precinct O2 Development complies with the following intent for the Community Facilities Sub-precinct:- (a) development comprises community facilities infrastructure consisting of a proposed regional library, local community centre, meeting spaces, administration space and a regional arts centre and urban open space infrastructure including a public amphitheatre; (b) development ensures that the precinct functions as the community heart for the Maroochydore Principal Activity Centre which is connected to the pedestrian dominated Main Street, the civic plaza, public amphitheatre and other elements of the urban open space in the Parkland Sub-precinct, as well as the transit atian and interchange (CAMCOS) and transit plaza on the other side of the Maud Canal and the interim transit interchange; (c) development provides a built form which frames and activates the civic plaza and the other elements of the adjoining urban open space in the Parkland Sub-precinct to create a human scale and pedestrian friendly environment. Intent for the Retail Sub-precinct: (a) development previones with the following intent for the Retail Sub-precinct:- (a) development predominantly comprises a high No acceptable solution is nominated 			
O2 Development complies with the following intent for the Community Facilities Sub-precinct:- (a) development comprises community facilities infrastructure consisting of a proposed regional library, local community cantre, meeting spaces, administration space and a regional arts centre and urban open space infrastructure including a public amphitheatre; (b) development ensures that the precinct functions as the community heart for the Maroochydore Principal Activity Centre which is connected to the pedestrian dominated Main Street, the civic plaza, public amphitheatre and other elements of the urban open space in the Parkland Sub-precinct, as well as the transit station and interchange (CAMCOS) and transit plaza on the other side of the Maud Canal and the interim transit interchange; (c) development provides a built form which frames and activates the civic plaza and the other elements of the adjoining urban open space in the Parkland Sub-precinct to create a human scale and pedestrian friendly environment. No acceptable solution is nominated Intent for the Retail Sub-precinct:- (a) development predominantly comprises a high No acceptable solution is nominated 	Internt for		
the Community Facilities Sub-precinct:- (a) development comprises community facilities infrastructure consisting of a proposed regional library, local community centre, meeting spaces, administration space and a regional arts centre and urban open space infrastructure including a public amphitheatre; (b) development ensures that the precinct functions as the community heart for the Maroochydore Principal Activity Centre which is connected to the pedestrian dominated Main Street, the civic plaza, public amphitheatre and other elements of the urban open space in the Parkland Sub-precinct, as well as the transit station and interchange (CAMCOS) and transit plaza on the other side of the Maud Canal and the interim transit interchange; (c) development provides a built form which frames and activates the civic plaza and the other elements of the adjoining urban open space in the Parkland Sub-precinct to create a human scale and pedestrian friendly environment. Intent for the Retail Sub-precinct: (a) development predominantly comprises a high	, in the second s		No acceptable solution is nominated
(a) development comprises community facilities infrastructure consisting of a proposed regional library, local community centre, meeting spaces, administration space and a regional arts centre and urban open space infrastructure including a public amphitheatre; (b) development ensures that the precinct functions as the community heart for the Maroochydore Principal Activity Centre which is connected to the pedestrian dominated Main Street, the civic plaza, public amphitheatre and other elements of the urban open space in the Parkland Sub-precinct, as well as the transit station and interchange (CAMCOS) and transit plaza on the other side of the Maud Canal and the interim transit interchange; (c) development provides a built form which frames and activates the civic plaza and the other elements of the adjoining urban open space in the Parkland Sub-precinct to create a human scale and pedestrian friendly environment. Intent for the Retail Sub-precinct No acceptable solution is nominated (3) Development previon: (a) development predominantly comprises a high No acceptable solution is nominated	04		tvo acceptable solution is nominalea
infrastructure consisting of a proposed regional library, local community centre, meeting spaces, administration space and a regional arts centre and urban open space infrastructure including a public amphitheatre;(b) development ensures that the precinct functions as the community heart for the Maroochydore Principal Activity Centre which is connected to the pedestrian dominated Main Street, the civic plaza, public amphitheatre and other elements of the urban open space in the Parkland Sub- precinct, as well as the transit station and interchange (CAMCOS) and transit plaza on the other side of the Maud Canal and the interim transit interchange;(c) development provides a built form which frames and activates the civic plaza and the other elements of the adjoining urban open space in the Parkland Sub-precinct to create a human scale and pedestrian friendly environment.Intent for the Retail Sub-precinct: (a) development predominantly comprises a highNo acceptable solution is nominated			
library, local community centre, meeting spaces, administration space and a regional arts centre and urban open space infrastructure including a public amphitheatre;(b) development ensures that the precinct functions as the community heart for the Maroochydore Principal Activity Centre which is connected to the pedestrian dominated Main Street, the civic plaza, public amphitheatre and other elements of the urban open space in the Parkland Sub- precinct, as well as the transit station and interchange (CAMCOS) and transit plaza on the other side of the Maud Canal and the interim transit interchange;(c) development provides a built form which frames and activates the civic plaza and the other elements of the adjoining urban open space in the Parkland Sub-precinct to create a human scale and pedestrian friendly environment.Intent for the Retail Sub-precinct: (a) development predominantly comprises a highNo acceptable solution is nominated			
administration space and a regional arts centre and urban open space infrastructure including a public amphitheatre; (b) development ensures that the precinct functions as the community heart for the Maroochydore Principal Activity Centre which is connected to the pedestrian dominated Main Street, the civic plaza, public amphitheatre and other elements of the urban open space in the Parkland Sub-precinct, as well as the transit station and interchange (CAMCOS) and transit plaza on the other side of the Maud Canal and the interim transit interchange; (c) development provides a built form which frames and activates the civic plaza and the other elements of the adjoining urban open space in the Parkland Sub-precinct to create a human scale and pedestrian friendly environment. Intent for the Retail Sub-precinct: (a) development predominantly comprises a high			
and urban open space infrastructure including a public amphitheatre; (b) development ensures that the precinct functions as the community heart for the Maroochydore Principal Activity Centre which is connected to the pedestrian dominated Main Street, the civic plaza, public amphitheatre and other elements of the urban open space in the Parkland Sub-precinct, as well as the transit station and interchange (CAMCOS) and transit plaza on the other side of the Maud Canal and the interim transit interchange; (c) development provides a built form which frames and activates the civic plaza and the other elements of the adjoining urban open space in the Parkland Sub-precinct to create a human scale and pedestrian friendly environment. Intent for the Retail Sub-precinct:- (a) development predominantly comprises a high			
public amphitheatre;(b) development ensures that the precinct functions as the community heart for the Maroochydore Principal Activity Centre which is connected to the pedestrian dominated Main Street, the civic plaza, public amphitheatre and other elements of the urban open space in the Parkland Sub- precinct, as well as the transit station and interchange (CAMCOS) and transit plaza on the other side of the Maud Canal and the interim transit interchange;(c) development provides a built form which frames and activates the civic plaza and the other elements of the adjoining urban open space in the Parkland Sub-precinct to create a human scale and pedestrian friendly environment.Intent for the Retail Sub-precinct:- (a) development predominantly comprises a highNo acceptable solution is nominated		1 0	
as the community heart for the Maroochydore Principal Activity Centre which is connected to the pedestrian dominated Main Street, the civic plaza, public amphitheatre and other elements of the urban open space in the Parkland Sub- precinct, as well as the transit station and interchange (CAMCOS) and transit plaza on the other side of the Maud Canal and the interim transit interchange; (c) development provides a built form which frames and activates the civic plaza and the other elements of the adjoining urban open space in the Parkland Sub-precinct to create a human scale and pedestrian friendly environment. Intent for the Retail Sub-precinct No acceptable solution is nominated O3 Development prodominantly comprises a high			
Principal Activity Centre which is connected to the pedestrian dominated Main Street, the civic plaza, public amphitheatre and other elements of the urban open space in the Parkland Sub- precinct, as well as the transit station and interchange (CAMCOS) and transit plaza on the other side of the Maud Canal and the interim transit interchange;(c)(c)development provides a built form which frames and activates the civic plaza and the other elements of the adjoining urban open space in the Parkland Sub-precinct to create a human scale and pedestrian friendly environment.Intent for the Retail Sub-precinctNo acceptable solution is nominatedO3Development predominantly comprises a high		(b) development ensures that the precinct functions	
the pedestrian dominated Main Street, the civic plaza, public amphitheatre and other elements of the urban open space in the Parkland Sub-precinct, as well as the transit station and interchange (CAMCOS) and transit plaza on the other side of the Maud Canal and the interim transit interchange; (c) development provides a built form which frames and activates the civic plaza and the other elements of the adjoining urban open space in the Parkland Sub-precinct to create a human scale and pedestrian friendly environment. Intent for the Retail Sub-precinct O3 Development predominantly comprises a high			
plaza, public amphitheatre and other elements of the urban open space in the Parkland Sub- precinct, as well as the transit station and interchange (CAMCOS) and transit plaza on the other side of the Maud Canal and the interim transit interchange; (c) development provides a built form which frames and activates the civic plaza and the other elements of the adjoining urban open space in the Parkland Sub-precinct to create a human scale and pedestrian friendly environment. Intent for the Retail Sub-precinct O3 Development complies with the following intent for the Retail Sub-precinct:- (a) development predominantly comprises a high 			
interview			
precinct, as well as the transit station and interchange (CAMCOS) and transit plaza on the other side of the Maud Canal and the interim transit interchange; (c) development provides a built form which frames and activates the civic plaza and the other elements of the adjoining urban open space in the Parkland Sub-precinct to create a human scale and pedestrian friendly environment. Intent for the Retail Sub-precinct O3 Development complies with the following intent for the Retail Sub-precinct:- (a) development predominantly comprises a high 			
interchange (CAMCOS) and transit plaza on the other side of the Maud Canal and the interim transit interchange; (c) development provides a built form which frames and activates the civic plaza and the other elements of the adjoining urban open space in the Parkland Sub-precinct to create a human scale and pedestrian friendly environment. Intent for the Retail Sub-precinct 03 Development complies with the following intent for the Retail Sub-precinct:- No acceptable solution is nominated (a) development predominantly comprises a high No acceptable solution is nominated			
other side of the Maud Canal and the interim transit interchange; (c) development provides a built form which frames and activates the civic plaza and the other elements of the adjoining urban open space in the Parkland Sub-precinct to create a human scale and pedestrian friendly environment. Intent for the Retail Sub-precinct O3 Development complies with the following intent for the Retail Sub-precinct:- (a) development predominantly comprises a high No acceptable solution is nominated		1	
transit interchange; (c) development provides a built form which frames and activates the civic plaza and the other elements of the adjoining urban open space in the Parkland Sub-precinct to create a human scale and pedestrian friendly environment. Intent for the Retail Sub-precinct O3 Development complies with the following intent for the Retail Sub-precinct:- (a) development predominantly comprises a high 		•	
and activates the civic plaza and the other elements of the adjoining urban open space in the Parkland Sub-precinct to create a human scale and pedestrian friendly environment. Intent for the Retail Sub-precinct O3 Development complies with the following intent for the Retail Sub-precinct:- (a) development predominantly comprises a high No acceptable solution is nominated			
elements of the adjoining urban open space in the Parkland Sub-precinct to create a human scale and pedestrian friendly environment. Intent for the Retail Sub-precinct O3 Development complies with the following intent for the Retail Sub-precinct:- (a) development predominantly comprises a high No acceptable solution is nominated		(c) development provides a built form which frames	
the Parkland Sub-precinct to create a human scale and pedestrian friendly environment. Intent for the Retail Sub-precinct O3 Development complies with the following intent for the Retail Sub-precinct:- (a) development predominantly comprises a high No acceptable solution is nominated			
scale and pedestrian friendly environment. Intent for the Retail Sub-precinct O3 Development complies with the following intent for the Retail Sub-precinct:- (a) development predominantly comprises a high No acceptable solution is nominated			
Intent for the Retail Sub-precinct O3 Development complies with the following intent for the Retail Sub-precinct:- (a) development predominantly comprises a high No acceptable solution is nominated 			
O3 Development complies with the following intent for the Retail Sub-precinct:- (a) development predominantly comprises a high	T · · · C		
the Retail Sub-precinct:-(a) development predominantly comprises a high			No goographic solution is seen in to 1
(a) development predominantly comprises a high	03		<i>No acceptable solution is nominated</i>
		1	
intensity initial core that			
accommodates the highest concentration of			
future retail floor space in the mixed use retail		8	
core area of the Master Planned Area and may			
provide for short term or permanent residential			
accommodation or office uses to occur as part		accommodation or office uses to occur as part	
of mixed-use buildings located on floor levels			
above the ground storey;			
(b) development provides for the establishment of			
		(b) development provides for the establishment of	
		(b) development provides for the establishment of the transit station and interchange (CAMCOS)	
		 (b) development provides for the establishment of the transit station and interchange (CAMCOS) as an essential component of the sub-precinct, 	
		 (b) development provides for the establishment of the transit station and interchange (CAMCOS) as an essential component of the sub-precinct, delivering multi-modal local and regional 	
		(b) development provides for the establishment of the transit station and interchange (CAMCOS) as an essential component of the sub-precinct, delivering multi-modal local and regional public transport services to the heart of the	
		(b) development provides for the establishment of the transit station and interchange (CAMCOS) as an essential component of the sub-precinct, delivering multi-modal local and regional public transport services to the heart of the Maroochydore Principal Activity Centre;	
pedestrian dominated Main Street and other		 (b) development provides for the establishment of the transit station and interchange (CAMCOS) as an essential component of the sub-precinct, delivering multi-modal local and regional public transport services to the heart of the Maroochydore Principal Activity Centre; (c) development is integrated with the transit 	
bicycle and pedestrian infrastructure, the transit		 (b) development provides for the establishment of the transit station and interchange (CAMCOS) as an essential component of the sub-precinct, delivering multi-modal local and regional public transport services to the heart of the Maroochydore Principal Activity Centre; (c) development is integrated with the transit station and interchange (CAMCOS), the 	
plaza, civic plaza, public amphitheatre and		 (b) development provides for the establishment of the transit station and interchange (CAMCOS) as an essential component of the sub-precinct, delivering multi-modal local and regional public transport services to the heart of the Maroochydore Principal Activity Centre; (c) development is integrated with the transit station and interchange (CAMCOS), the pedestrian dominated Main Street and other 	
other urban open space infrastructure, the		 (b) development provides for the establishment of the transit station and interchange (CAMCOS) as an essential component of the sub-precinct, delivering multi-modal local and regional public transport services to the heart of the Maroochydore Principal Activity Centre; (c) development is integrated with the transit station and interchange (CAMCOS), the pedestrian dominated Main Street and other bicycle and pedestrian infrastructure, the transit 	
		 (b) development provides for the establishment of the transit station and interchange (CAMCOS) as an essential component of the sub-precinct, delivering multi-modal local and regional public transport services to the heart of the Maroochydore Principal Activity Centre; (c) development is integrated with the transit station and interchange (CAMCOS), the pedestrian dominated Main Street and other bicycle and pedestrian infrastructure, the transit plaza, civic plaza, public amphitheatre and other urban open space infrastructure, the 	
Community Facilities Sub-precinct and the		 (b) development provides for the establishment of the transit station and interchange (CAMCOS) as an essential component of the sub-precinct, delivering multi-modal local and regional public transport services to the heart of the Maroochydore Principal Activity Centre; (c) development is integrated with the transit station and interchange (CAMCOS), the pedestrian dominated Main Street and other bicycle and pedestrian infrastructure, the transit plaza, civic plaza, public amphitheatre and other urban open space infrastructure, the community facilities infrastructure in the 	
		 (b) development provides for the establishment of the transit station and interchange (CAMCOS) as an essential component of the sub-precinct, delivering multi-modal local and regional public transport services to the heart of the Maroochydore Principal Activity Centre; (c) development is integrated with the transit station and interchange (CAMCOS), the pedestrian dominated Main Street and other bicycle and pedestrian infrastructure, the transit plaza, civic plaza, public amphitheatre and other urban open space infrastructure, the community facilities infrastructure in the Community Facilities Sub-precinct and the 	
the Sunshine Plaza Precinct (Master Plan Unit)		 (b) development provides for the establishment of the transit station and interchange (CAMCOS) as an essential component of the sub-precinct, delivering multi-modal local and regional public transport services to the heart of the Maroochydore Principal Activity Centre; (c) development is integrated with the transit station and interchange (CAMCOS), the pedestrian dominated Main Street and other bicycle and pedestrian infrastructure, the transit plaza, civic plaza, public amphitheatre and other urban open space infrastructure in the Community facilities infrastructure in the medium intensity mixed-use retail core area in 	

	Specific Outcomes	Acceptable Solutions
	and interim transit interchange;	
	(d) development having a frontage to the	
	nominated streets and waterways activates the	
	frontages at the ground storey as specified on	
	Map 5.6 (Maroochydore PAC Master	
	Planned Area Active Frontages, Gateways and Activity Nodes);	
	(e) development provides for public spaces and	
	streets that have a high level of accessibility	
	and are quality pedestrian and bicycle	
	environments.	
	the Commercial Sub-precinct	
04	Development complies with the following intent for the Commercial Sub-precinct:-	No acceptable solution is nominated
	*	
	(a) development predominantly comprises medium intensity commercial development consisting of	
	intensity commercial development consisting of office based commercial uses and entertainment	
	uses that provide a key employment and	
	entertainment hub for the Maroochydore	
	Principal Activity Centre;	
	(b) development does not provide for residential	
	uses in order to maintain appropriate separation	
	from noise generating activity associated with	
	commercial uses, entertainment uses and the operation of the transit station and interchange	
	(CAMCOS);	
	(c) development is integrated with the interim	
	transit interchange, transit plaza and the transit	
	station and interchange (CAMCOS), the	
	pedestrian dominated Main Street and other	
	bicycle and pedestrian infrastructure and the	
	mixed use retail core area in the Retail Sub- precinct and the Sunshine Plaza Precinct	
	(Master Plan Unit) and the Plaza Parade	
	Precinct;	
	(d) development incorporates a central public	
	parking facility;	
	(e) development provides for a road connection	
	across the Maroochy Boulevard Precinct to	
	Maroochy Boulevard midway between the Dalton Drive extension and Plaza Parade to	
	provide a direct linkage between the Maroochy	
	Boulevard Precinct and the Maroochydore	
	Central Precinct (Master Plan Unit).	
· · ·	the Main Street South Sub-precinct	
05	Development complies with the following intent for the Main Street South Sub president:	No acceptable solution is nominated
	the Main Street South Sub-precinct:-	
	(a) development predominantly comprises medium intensity mixed-use residential/commercial	
	intensity mixed-use residential/commercial development incorporating a significant amount	
	of permanent residential uses and some offices	
	at floor levels above the ground storey;	
	(b) development having a frontage to the	
	nominated streets and waterways activates the	
	frontages at the ground storey as specified on	
	Map 5.6 (Maroochydore PAC Master	
	Planned Area Active Frontages, Gateways and Activity Nodes);	
	(c) development is integrated with the transit plaza	
	and the transit station and interchange	
	(CAMCOS), the pedestrian dominated Main	
	Street and other bicycle and pedestrian	
	infrastructure, the urban open space	
	infrastructure in the Parkland Sub-precinct and the Retail Sub-precinct and Commercial Sub-	
	precinct.	
Intent for	the Main Street North Sub-precinct	
06	Development complies with the following intent for	No acceptable solution is nominated
	the Main Street North Sub-precinct:-	
	(a) development predominantly comprises high	
•		•

Specific Outcome Acceptable Solutions initial uses with some capacity for commercial uses and ground and poolum level. Acceptable Solutions (b) development provides uses such as calculated result uses which aritime the street and result uses which aritime the street and result uses which aritime the transit plaza and the transit station and interchange (CAMCOS), the polestrian dominated Main Source and othe brack Soluty provides for the civic plaza and other elements of arban open space infrastructure in the Public sparse black in the strength open space infrastructure in the Public sparse black model of the commercial such precinet. No acceptable solution is nominated (c) development complex with the following there elements of arban open space infrastructure in the Public sparse black model ground storey convenience retail and cub activities. No acceptable solution is nominated (c) development complex with the following the previnct: No acceptable solution is nominated (d) development complex with the following the previnct: No acceptable solution is nominated (d) development complex with the following the previnct: No acceptable solution is nominated (i) development accomplex with the following: activities: No acceptable solution is nominated (i) a maximum of 65,000m ² gross floor area in the ketuit Sub-precinct: No acceptable solution is nominated (ii) a maximum of 65,000m ² gross floor area of the comparity as discopprenets on the ketuit Sub-precinct which is in merein as sterent evolue has ob prevince rounding bl					
 commercial uses at ground and podum level; (b) development provides uses such as carefas and retail uses which activate the street and waterida fromages at the ground story as specified on Map 56 (Marcochydore PAC Muscle); Castervays and Activity Nodes); Castervays and Nodes (Nodes); Castervays and Nodes (Nodes); Castervays and Nodes); Castervays and Nodes (Nodes); Castervays and Nodes (Nodes); Castervays and Nodes); Castervays and Nodes (Nodes); Castervays and Nodes); Castervays and Nodes; Castervays and Nodes); Castervays and Nodes; Castervays and Nodes; Castervays and Nodes; Castervays and Nodes);<th></th><th></th><th></th><th></th><th>Acceptable Solutions</th>					Acceptable Solutions
(b) development provides uses such as cafes and waterside frontages at the ground storey as specified on Mug 55 (Marcordybore PAC Master Flammed Area Active Frontages, Gateways and Activity Nodos; (c) development is integrated with the transit plaza and other transit plaza and other histyle and podestrian infrastructure, in the Parkland Sub-precinct and Commercial Sub-precinct; (d) development incorporates a central public parking facility; (e) development incorporates a central public parking facility; (f) development incorporates a central public parking facility; (f) development incorporates a central public space with is adjoiring buildings and development in the Main Street North Sub-precinct. OT Development predominuity comprises medium in infrastructure in the Parkland Sub-precinct. OT Development accommodates generous urban open space inkages between Maud Sub received and the Parkland Sub-precinct. OT Development accommodates generous urban open space inkages between Maud Sub received and the Parkland Sub-precinct. OS Development accommodates generous urban open space linkages between Maud Sub received and the following: (i) advelopment accommodates generous arban open space linkages from area of realing nemises to be stabilished in the precinct; which is function to following: (ii) Development is designed to ensure a high level of south Sub-precinct. S9.1 Development is designed t					
retail uses which activate the street and wateride frontages at the ground story as specified on Map 5.6 (Marcochydore PAC Master Planned Area Active Fontages, Gateways and Activity Nodes): (c) development is integrated with the transit plaza area for the urban open space infrastructure in the Parklan Sub-precinct and the Retail Sub-precinct and Commercial Sub- precinct; (d) development is integrated with the transit plaza area for development incorporates a central public parking facility; (d) development provides for the civic plaza and other devenues to it ubun open space it stabilized and to function as a community meeting space and public square with is connected with the transit open space it stabilized and to function as a community meeting space and by placi square with is connected with the following intent for the sub-precinct: (d) Covelopment complies with the following development torquies accommodules generous urban open Parkland. Sub-precinct (d) Development torquies with the following development torquies with the following the commetcial sub-precinct. (d) Development complies with the following development torquies with the following development torquies to be established in the precinct: (d) Development is designed to ensure a high level of permeability and liceoprotes as the store tork sub-the following: (d) Development is organed to sub store and the Commercial uses (wher than real premise); to be established in the precinct; which is limited tor the following: (d) Development is designed to ensure a high level of permeability and liceoprotes as the text network that i		(b)			
watervide frontages at the ground storey as specified on Map 5: 0 (Marcochyber PAC Master Planned Area Active Frontages, Gateways and Activity Nodos): development is integrated with the transit plaza and the transit stotion and interchange (CAMCOS), the pedestrian dominated Main Strete and other bicycle and pedestrian infrastructure, the arbum open space the Breal Sub-precinet and Commercial Sub- presented: development incorporates a central public parking facility: development incorporates a central public space with the turban open space infrastructure in the Parkland Sub-precinet to be established and to function as a community meeting space and public space which is connected with the turban open space along the Main Sterett North Sub-precinet. These Popment predominantly comprises medium open space linkages between Maud Card activities: development accommodates generous urban open space linkages between Maud Card activities: development accommodates generous urban open space linkages between Maud Card activities: development accommodates generous urban open space linkages between Maud Sub-precinet antimum of 2000 dvellings to be established in the precinet. development is complies with the following the class the stablished in the precinet; which is limited to following: Sub-precinet combined. Sub-precinet combined.<		(0)			
specified on Map 5.6 (Marochydnor PAC Master Planned Area Active Pronlages, Gateways and Activity Nodos); Sec. (c) development is integrated with the transit plaza and the transit station and interchange (CAMCOS), the pedestinal dominated Main Street and other bicycle and pedestinal due kenal Sub-precinct and Commencial Sub- precine incorporates a central public prevelopment incorporates a central public evelopment incorporates a central public prevelopment incorporates a central public infrastructure in the Parkinal Sub-precinct to be established and to function as a community meeting space and public square which is connected with the trans open space infrastructure in the Parkinal Sub-precinct to the Main Street North Sub-precinct. No acceptable solution is nominated 07 Development recomplies with the following intensity residential Sub-precinct. No acceptable solution is nominated 08 Development complies with the following intensity residenting precombines. No acceptable solution is nominated 09 Development is dispective. Stort North Sub-precinct. Stort North Sub-precinct. 09 Development is origing to the setablished in the precinct. Stort North Sub-precinct. Stort North Sub-precinct. 09 Development is disigned to ensure a high level of maximize access to prevaling hereaks; this there to looks are based on a prilic open space indiverses; and oblic open space indiverses; and oblic open space indiverses; and oblic open space indiverses; and oblic open space optimum data gatering places. Stort Noresecent and Main Street Store					
Master Planned Area Active Frontages, Gateways and Activity Nodes; No (c) development is integrated with the transit plaza and the transit station and interchange (CAMCOS), the pedestrian dominated Main infastructure: the brickle and pedestrian infastructure: the Parkland Sub-precinct and the Reali Sub-precinct and Commercial Sub- prement; (d) (d) development incorporates a central public participation of the Parkland Sub-precinct to be established and to function as a community menting space and public squared with adjoining buildings and development inte mating space and public squared with adjoining buildings and development in the Main Street North Sub-precinct. No acceptuble solution is nominated 07 Development complex with the following intent for the sub-precinct			ë ë :		
(c) development is integrined with the transit pluza and the transit station and interchange (CAMCOS), the pedestrian dominated Main Street and othe bisycle and pedestrian infrastructure, the barkland Sub-precinct and the Reali Sub-precinct and Commercial Sub- precent; (d) development incorporates a central public parking facility; (e) development provides for the civic plaza and other elements of urban open space infrastructure in the arband Sub- precinct; (d) development provides for the civic plaza and other elements of urban open space instabilished and to function as a community meeting space and public squares which is connected with the urban open space along the Main Street North Sub-precinct. OP Development complexs with the following intent for the sub-precinct (i) development provides by the following intent for the sub-precinct OR Development complexs with and café activities; (ii) development accommodates generous urban open space linkages between Maid Street and the Parkland Sub-precinct and facilitates bicycle and pedestrian permeability. OR Development is combinated. (i) a minimum of 2,000 develings to be estabilished in the precinct; (ii) 15.000 fragress floor area of commercial and spito liquid here precinct; which is limited to the following: (ii) S9.1 Development is designed to ensure a high level of permeability and incorporates as the there intered on maxinuiz agents to within the of maxinuiz opportunities with					
and the transit station and interchange (CAMCOS), the destarian dominated Main Street and other bicycle and pedestion infrastructure in the Parkland Sub-precinct and the Retail Sub-precinct and Commercial Sub- precinct; (d) development incorporates a central public parking facility; (e) development incorporates a central public parking facility; (e) development incorporates a central public parking facility; (f) development incorporates a central public parking facility; (e) development incorporates a community meeting space and public square which is connected with the urban open space infrastructure in the Parkland Sub-precinct to Main Street North Sub-precinct to Main Street North Sub-precinct OT Development complies with the following intent for the sub-precinct: No acceptable solution is nominated OT Development complies with the following development accommodates generous urban open space linkages between Maid Street and the precinct; No acceptable solution is nominated OB Development of Development of the following development of Storper and in the following development of Storper and in the precinct; which is limited to the following; development of Storper and in the statial Sub-precinct of the precinct of the statial premisses to be established in the precinct; No acceptable solution is nominated OB Development of Storper and intercommercial asses. Store state in the whole of contention of a location store stored to restation Storper provides high level of a maximum of 150,000m gross floor area of restation store store that the precinct; which is limited of the following; development is designed to ensure a high level of a					
(CAMCOS), the pedestrian dominated Main Street and other bicycle and pedestrian infrastructure, the barkland Sub-precinct and the Retail Sub-precinct and Commercial Sub- precinct; (d) development incorporates a central public participant facility; (e) development provides for the civic plaza and other elements of urban open space infrastructure in the Parkland Sub-precinct to be established and the urban open space along the Mand Canal and framed by and integrated with adjoining buildings and development in the Main Street North Sub-precinct. No acceptable solution is nominated 07 Development protominanty comprises medium intensity residential sub-precinct. No acceptable solution is nominated 08 Development commises between Maul Street and the Parkland Sub-precinct; (i) 150,000 argoss floor area in the Retail Sub-precinct; (ii) 150,000 argoss floor area of the Commercial Sub-precinct. No acceptable solution is nominated 08 Development combines (both than retail sub-precinct; (ii) 150,000 argoss floor area of retail premises to be established in the precinct; (ii) 150,000 argoss floor area of the Commercial Sub-precinct floor sub- sub-precinct; (ii) 150,000 argoss floor area of the Commercial Sub-precinct floor sub- recinct, Sub-precinct floor sub- sub-precinct; (ii) 150,000 argoss floor area of the commercial Sub-precinct floor sub- recinct, Sub-precinct floor sub- commercial wesk (both than retail previses) to be established in the precinct. Stort 09 Development in designed to mare a high level of the masti		(c)			
Street and other bicycle and pederinal infrastructure in the Parkland Sub-precinct and the Retail Sub-precinct and Commercial Sub-precinct. (d) development incorporates a central public parking facility: (e) development incorporates a central public parking facility: (e) development incorporates a central public parking facility: (f) development incorporates a central public parking facility: (e) development incorporates a central public parking facility: (f) development incorporates a central public ground store vortice with the following intent for the sub-precinct. (f) development incorporates with the following intent for the sub-precinct. (f) development intensity evolution is nominated facilitates bicycle and pederinal permeability. No acceptable solution is nominated (g) avelopment complies with the following intent for the sub-precinct. No acceptable solution is nominated (f) a maximum of 50.00m² gross floor area of retail permissi to be established in the precinct; No acceptable solution is nominated (g) a maximum of 50.00m² gross floor area of retail permissi to be established in the precinct; (f) is unaximum of 50.00m² gross floor area of retail permissi to be established in the precinct; Spit (g) a maximum of 50.00m² gross floor area in the Retail Sub-precinct miles Sub-precinct and pervelopment provides inder the researce or intend to respect the local dimetric Sub-precinct (miles there are a signal distruction the sub-precinct distruction the following intensity of the centre					
infrastructure, the urban open space infrastructure in the Parkkan Sub-precinct and Commercial Sub- precinct; (d) development incorporates a central public equation for the commercial Sub- precinct; (e) (d) development incorporates a central public equation for the event of urban open space infrastructure in the Parkkand Sub-precinct to be established and to function as a community meeting space and public square which is connected with the urban open space infrastructure in the Parkkand Sub- precinct; No acceptable solution is nominated 107 Development predominantly comprises medium intensity residential uses with some limited ground storey convenience retail and café activities; No acceptable solution is nominated 08 Development complies with the following development candidates generous urban open space linkages between Mad Street and the Parkkind Sub-precinct; No acceptable solution is nominated 08 Development complies with the following development candidates generous urban open space linkages between Mad Street and the Parkind Sub-precinct; No acceptable solution is nominated 09 Development complies with the following development candidates between Mad Street south Sub-precinct; S9.1 09 Development complies with the size and the development is designed to ensure a high level of the commercial Uses (of the area of commercial uses (of the area of commercial uses (of the family level) be sub-precinct; S9.1 00 Development reconderes as the set orient of the mastere planning process; and (b) development provide					
infrastructure in the Parkland Sub-precinct and the Retail Sub-precinct and Commercial Sub- precinct; (d) development incorporates a central public parking facility; (e) development incorporates a central public parking facility; (e) development provides for the civic plaza and other elements of urban open space infrastructure in the Parkland Sub-precinct to be established and to function as a community meeting space and public square which is connected with the urban open space along the Mand Canal and framed by and integrated with adjoining buildings and development in the Main Street North Sub-precinct. 07 Development complies with the following intent for the sub-precinct:. No acceptable solution is nominated 08 Development tomplies with the following development tomplies with the following the Sub-precinct; No acceptable solution is nominated 08 Development complies bicycle and pedestrian permeability. No acceptable solution is nominated 08 Development family and facility of the Commerci. No acceptable solution is nominated 09 Development family and facility of the Commerci. State			ş 1		
the Retail Sub-precinct and Commercial Sub- precinct; (d) development incorporates a central public parking facility; (e) development provides for the civic plaza and other elements of urban open space infrastructure in the Parkland Sub-precinct to be established and to function as a community meeting space and public square which is connected with the urban open space along the Mand Canal and framed by and integrated with adjoining buildings and development in the Main Street North Sub-precinct. Intent for the Residential Sub-precinct: No acceptable solution is nominated OT Development complex with the following intent for the sub-precinct: No acceptable solution is nominated OT Development complex with the following equal solution is nominated No acceptable solution is nominated Development complex with the following development millements: No acceptable solution is nominated O8 Development complex with the following development millements: No acceptable solution is nominated O8 Development complex with the following development to be stabilished in the precinct; which is limited to the following; (i) 5000m ² gross floor area of retail premises to be stabilished in the gross floor area of retail premises to (other than retail premises) to be established in the precinct; S9.1 OP Development provides for area of retail premises to (other than retail premises) to be established in the precinct, than Street South Sub-precinct combined; S9.1 OP Development provides for streets					
iiiiiiiiiiiiiiiiiiiiiiiiiiiiiiiiiiii					
e) parking facility: (e) development provides for the civic plaza and other elements of urban open space infrastructure in the Parkland Sub-precinct to be established and to function as a community meeting space and public square which is connected with the urban open space lange the stable precinct: O7 Development formed by and integrated with adjoining buildings and development in the Mini Street North Sub-precinct: O7 Development predominantly comprises medium intensity residuntial uses with some limited ground storey convenience retail and café activities; (f) development accommodates generous urban open space linkings between Mud Street and the Parkland Sub-precinct: and facilitates bicycle and pedeistria permeability. Development complies with the following development complies with the following development entitlements: No acceptable solution is nominated O8 Development complies with the following development complies with the following development entitlements: No acceptable solution is nominated O8 Development is designed to ensure a figh level of the Commercial Sub-precinct, Main Street North Sub-precinct combined; No acceptable solution is nominated 99 Development is designed to one use a high level of access to applic open space indus softent to respect the local climatic opportunities with streets oriented to maximize access to prevaling breezes; and applic open space indus softent to respect the local climatic opportunities with streets oriented to maximize acceses to prevaling breaces; and applic opensees or civic plaza that			-		
(c) development provides for the civic plaza and other elements of urban open space infrastructure in the Parkland Sub-precinct to be established and framed by and integrated with adjoining buildings and development in the Main Street North Sub-precinct. Intent for the Residential Sub-precinct Mode Canal and framed by and integrated with adjoining buildings and development in the Main Street North Sub-precinct. O7 Development complies with the following intent for the sub-precinct: No acceptable solution is nominated (a) development accommodates generous urban open space linkages between Maud Street and the Parkland Sub-precinct and facilitates bicycle and pedestrian permeability. No acceptable solution is nominated O8 Development complies with the following development accommodates generous urban open space linkages between Maud Street and the Parkland Sub-precinct and facilitates bicycle and pedestrian permeability. No acceptable solution is nominated O8 Development complies with the following development antimems of 65,000m² gross floor area in the Retail Sub-precinct, Main Street North Sub-precinct, Main Street North Sub-precinct and facilitates bick of the Commercial Sub-precinct, Main Street North Sub-precinct and the Street and the precinct; No acceptable solution is nominated 09 Development is oriented to respect the local climatic opportunities with streets oriented to maximize access to prevaling breezes; and the Parkofare Cantral Precinct Maustree Para Unity and incorporates a street network that is interverby: Sub-levelopment is designed to ensure a high level of the clouportunities with stre		(d)	development incorporates a central public		
other elements of infrastructure in the Parkland Sub-precinct to be established and to function as a community meeting space and public square which is connected with the urban open space along the Main Street North Sub-precinct. No acceptable solution is nominated 07 Development complies with the following intent for the sub-precinct: (a) development predominantly comprises medium intensity residential Sub-precinct and facilitates bicycle and pedestrian permeability. Development complies with the following development accommodates generous urban open space linkages between Maud Street and the Parkland Sub-precinct and facilitates bicycle and pedestrian permeability. Development complies with the following development entitlements: (a) a minimum of 62.000 wellings to be established in the precinct; (b) development. complies yous to be stablished in the precinct; (c) Soutom? gross floor area of retail premises to be established in the precinct; which is limited; combined; (c) a maximum of 150.000m² gross floor area of retail premises to be established to the following; (c) a maximum of 150.000m² gross floor area of retail premises to be established to the precinct; (a) development is designed to ensure a high level of permeability and incorporates a street network that is interconnected and highly legible whereby: (a) development is designed to ensure a high level of permeability and incorporates a street network that is interconnected and highly legible whereby: (a) development is designed to ensure a high level of permeability and incorporates a street network that is interconnected and highg					
infrastructure in the Parkland Sub-precinct to be established and to function as a community meeting space and public square which is connected with the ubban open space along the Matu C anal and framed by and integrated with adjoining buildings and development in the Matu Street North Sub-precinct O7 Development complex with the following intent for the sub-precinct: (a) development predominantly comprises medium intensity residential uses with some limited ground storey convenience retail and café activities: 		(e)			
established and to function as a community meeting space and public square which is connected with the urban open space along the Mand Camal and framed by and integrated with adjoining buildings and development in the Main Street North Sub-precinct. 07 Development complies with the following intent for the sub-precinct: (a) development predominantly comprises medium intensity residential sub-precinct (b) development accommodates generous urban open space linkages between Maud Street and the Parkland Sub-precinct and facilitates bicycle and pedestrian permeability. No acceptable solution is nominated 08 Development complies with the following development accommodates generous urban open space linkages between Maud Street and the in the precinct; which is limited to the following: (b) development accommodates generous urban open space linkages between Maud Street and the following development actilitate bicycle and pedestrian permeability. No acceptable solution is nominated 08 Development actilitate bic following:					
meeting space and public square which is connected with the urban oper space along the Maud Canal and framed by and integrated with adjoining buildings and development in the Main Street North Sub-precinct. Intent for the Residential Sub-precinct. O7 Development complies with the following intent for the sub-precinct: (a) development complies with some limitid ground storey convenience retail and café activities; (b) development complies with the following development complies with the following: O8 Development complies with the following development complies to be established in the precinct; (a) a minimum of 5,000 m² gross floor area on the Retail Sub-precinct and Main Street North Sub-precinct; No acceptable solution is nominated (b) a maximum of 5,000 m² gross floor area in the whole of the Commercial Sub-precinct, Main Street North Sub-precinct combined. No acceptable solution is nominated (c) a maximum of 150,000 m² gross floor area of commercial Sub-precinct. S9.1 (d) development is origined to respect he local instruction solution is ord more than interconnectical and highly legible whereby:- S9.1 (d) development is origined to respect he local instruction of a lot ensures on the keets of access to a public open space concervial sub-precinct. S9.1 (d) development is origined to respect he local instruction					
connected with the urban open space along the Maud Canal and framed by and integrated with adjoining buildings and development in the Main Street North Sub-precinct. Intent for the Residential Sub-precinct. 07 Development complies with the following intent for the sub-precinct: (a) development predominantly comprises medium intensity residential uses with some limited ground storey convenience realial and call of development accommodates generous urban open space linkages between Maud Street and the Parkland Sub-precinct and facilitates bicycle and pedestrian permeability. Development entitlements: (a) a maximum of 65,000m² gross floor area of real premises to be established in the precinct; which is limited to the following: No acceptable solution is nominated 08 Development complies with the following development entitlements: No acceptable solution is nominated (b) a maximum of 5,000m² gross floor area of retail premises to be established in the precinct; which is limited to the following: No acceptable solution is nominated (c) a maximum of 150,000m² gross floor area in the Retail Sub-precinct combined; (c) a maximum of 150,000m² gross floor area of the Retail Sub-precinct ental premises) to be established in the precinct; Sp. 09 Development is designed to ensure a high level of gromeability and incorporates a street network that is interconnected and highly legible whereby:- (a) development is oriented to respect the local cintaric orporates a streets ententwork that is in					
Maud Canal and Framed by and integrated with adjoining buildings and development in the Main Street North Sub-precinct. Image: Sub-precinct Sub-precinct Sub-precinct Sub-precinct: (a) Development complies with the following intent for the sub-precinct: Image: Sub-precinct Sub-precinct Sub- ground storey convenience retail and café activities; No acceptable solution is nominated (b) development accommodates generous urban open space linkages between Maud Street and the Parkland Sub-precinct and facilitates bicycle and pedestrian permeability. No acceptable solution is nominated O8 Development complies with the following development entitlements:- No acceptable solution is nominated O8 Development of 5,000m ² gross floor area of retail premises to be established in the precinct; which is limited to the following:- (i) 50,000m ² gross floor area in the Retail Sub-precinct; No acceptable solution is nominated (c) a mainimum of 150,000m ² gross floor area of permeability and incorporates a street network that is interconnectical and by-precinct, thain Street South Sub-precinct combined in the commercial Sub-precinct, thain Street South Sub-precinct combined (c) S9.1 O9 Development is oriented to respect the local interconnected and highly legible whereby:- (a) S9.1 O10 Development is oriented to respect the local opublic open space or civic plaza that serves as a community focal point and gathering places. S10.1 O10 Development is designed so that the size and orien					
adjoining buildings and development in the Main Street Network Sub-precinct. 07 Development complies with the following intent for the sub-precinct: (a) development predominantly comprises medium intensity residential uses with some limited ground storey convenience retail and café activities; (b) development accommodates generous urban open space linkages between Maud Street and the Parkland Sub-precinct and facilitates Development Entitlements O8 Development entitlements: (a) a mainimum of 5,000m² gross floor area of retail premises to be established in the precinct; (b) downg gross floor area in the Retail Sub-precinct; (c) a maximum of 5,000m² gross floor area of retail premises to be established in the precinct; which is limited to the following:- (c) 15,00,000m² gross floor area in the Retail Sub-precinct; (c) 4 evelopment is designed to ensure a high level of the Commercial Sub-precinct Adm Adm Street North Sub-precinct dom Adm Street network that is interconnected and highly legible whereby:- (a) development is designed to ensure a high level of premebility and incorporates a street network that is interconnected and highly legible whereby:- (a) development is oriented to respect the local cinnaic opportunities with streets oriented to maximize access to prevailing precess; and (b) development is designed so that the size and public open space or civic plaza that serves as a community focal point and gathering places. O10 Development is designed so that the size and public open space or civic plaza that serves as a community focal point and gathering places. O10 Development is designed so that the					
Intent for the Residential Sub-precinct No acceptable solution is nominated 07 Development complies with the following intent for the sub-precinct: No acceptable solution is nominated (a) development accommodates generous urban open space linkages between Maud Street and the Parkland Sub-precinct and facilitates bicycle and pedestrian permeability. No acceptable solution is nominated 08 Development complies with the following development entitlements:- (a) a mainimum of 65,000m ² gross floor area on retail premises to be established in the precinct; which is limited to the following:- (b) 5.00.00m ² gross floor area in the Retail Sub-precinct and Main Street North Sub-precinct Adm Main Street North Sub-precinct Adm Main Street North Sub-precinct dom Main Street North Sub-precinct dom Kain Street network that is interconnected and highly legible whereby:- (a) development is oriented to respect the local cinnaic opportunities with street network that is interconnected and highly legible whereby:- (a) development is oriented to respect the local cinnaic opportunities with street network that is interconnected and highly legible whereby:- (a) development is oriented to respect the local cinnaic opportunities with streets oriented to maximize access to prevaing precess; and (b) development provides high levels of access to a public open space or civic plaza that serves as a community focal point and gathering places. S9.1 010 Development is designed so that the size and to the the durban or also tensures of north. S11.1 Development is designed to ansure of norde a safe, legible and chersize morement is designed to a the size and contaution of a lot ensures of north. S11.1 </th <th></th> <th></th> <th>adjoining buildings and development in the</th> <th></th> <th></th>			adjoining buildings and development in the		
07 Development complies with the following intent for the sub-precinct: (a) development predominantly comprises medium intensity residential uses with some limited ground storey convenience retail and café activities; (b) development accommodates generous urban open space linkages between Maud Street and the Parkland Sub-precinct and facilitates bicycle and pedestrian permeability. No acceptable solution is nominated 08 Development complies with the following development entitlements: No acceptable solution is nominated 08 Development omplies with the following: No acceptable solution is nominated (a) a minimum of 2,000 dwellings to be established in the precinct; which is limited to the following:- No acceptable solution is nominated (b) a maximum of 50,000m ² gross floor area in the ketail Sub-precinct and Main Street North Sub-precinct and Main Street North Sub-precinct and Main Street North Sub-precinct. No acceptable solution is nominated 09 Development is designed to ensure a high level of commercial uses (other than retail premises) to be established in the precinct. S9.1 010 Development is designed to ensure a high levels of access to a public open space or civic plaza that serves as a community focal point and gathering places. S10.1 010 Development is designed so that the size and orientation of a lot ensures optimum solar access. S11.1 01 Development is designed so that the size and orientation of provides high levels of accestin the whole of the turba			*		
the sub-precinct:- (a) development predominantly comprises medium intensity residential uses with some limited ground storey convenience retail and café activities: (b) development accommodates generous urban open space linkages between Maud Street and the Parkland Sub-precinct and facilitates bicycle and pedestrian permeability. Development Entitlements:- (a) a minimum of 2,000 dwellings to be established in the precinct; which is limited to the following:- (b) a maximum of 2,000 dwellings to be established in the precinct; which is limited to the following:- (b) a maximum of 65,000m ² gross floor area of retail permises to be established in the precinct; No acceptable solution is nominated (b) a maximum of 65,000m ² gross floor area in the Retail Sub-precinct momerial Sub-precinct combined; No acceptable solution is nominated (c) a maximum of 150,000m ² gross floor area in the whole of the Commercial Sub-precinct combined; (c) a maximum of 150,000m ² gross floor area of commercial uses (other than retail premises) to be established in the precinct. S9.1 Street Network Development is designed to ensure a high level of maximize access to aptible performed; S9.1 (a) development is oriented to respect the local climatic opportunities with streets oriented to maximize access to a public open space or civic plaza that serves as a community focal point and gathering places. S10.1 Obevelopment is designed to the respects the local climatic opportunities with streets oriented maximize access to a public open space or civic plaza that serves as a community focal point and gathering places. S10	6		A	1	
(a) development predominantly comprises medium intensity residential uses with some limited ground storey convenience retail and café activities; (b) development accommodates generous urban open space linkages between Maud Street and the Parkland Sub-precinct and facilitates bicycle and pedestrian permeability. Development Entitlements: (a) a mainum of 5,000 m² gross floor area of retail premises to be established in the precinct; (b) a maximum of 65,000 m² gross floor area of retail premises to be established in the precinct; (b) a maximum of 65,000 m² gross floor area of retail sub-precinct. (i) 15,000 m² gross floor area of retail sub-precinct. No acceptable solution is nominated (c) a maximum of 65,000 m² gross floor area of commercial sub-precinct. (i) 15,000 m² gross floor area of the Commercial Sub-precinct. Main Street South Sub-precinct. Main Street South Sub-precinct. No acceptable solution is nominated 90 Development is designed to ensure a high level of permeability and incorporates a street network that is interconnected and highly legible whereby:-(a) development is oriented to respect the local climatic opportunities with streets oriented to maximize access to prevailing breezes; and (b) development provides high levels of access to a public open space or civic plaza that serves as a community focal point and gathering places. Stol. 010 Development is designed to ensures that the responsive to the urban context and which provide opportunities Stol. Development is designed to ensure a grad gathering places. 010 Development provides for streets that are responsive to the urban context and which provide opportu	07				No acceptable solution is nominated
intensity residential uses with some limited ground storey convenience retail and café activities; intensity residential uses with some limited ground storey convenience retail and café activities; (b) development accommodates generous urban open space linkages between Maud Street and the Parkland Sub-precinct and facilitates bicycle and pedestrian permeability. No acceptable solution is nominated Development Entitlements: (a) a maximum of 2,000 dwellings to be established in the precinct; No acceptable solution is nominated (a) a maximum of 65,000m ² gross floor area of retail premises to be established in the precinct; No acceptable solution is nominated (b) a maximum of 65,000m ² gross floor area in the whole of the Commercial Sub-precinct; No acceptable solution is nominated (c) a maximum of 150,000m ² gross floor area in the whole of the Commercial sub-precinct and Main Street North Sub-precinct combined; S9.1 (c) a maximum of 150,000m ² gross floor area of permeability and incorporates a street network that is interconnected and highly legible whereby:- (a) development is oriented to respect the local climatic opportunities with streets oriented to maximize access to a public open space or civic plaza that serves as a community focal point and gathering places. 010 Development is designed so that the size and orientation of a lot ensures optimum solar access. S10.1 Development is designed to resure to may and their design of too streets and than store stores and and streets are aligned to 20 degrees of north. S11.1		the s	1		
ground storey convenience retail and café activities; (b) development accommodates generous urban open space linkages between Maud Street and her Parkkand Sub-precinent and facilitates bicycle and pedestrian permeability. Development Entitlements Development complies with the following development entitlements:- (a) a minimum of 2.000 dwellings to be established in the precinct; which is limited to the following:- No acceptable solution is nominated (b) a maximum of 55,000m ² gross floor area of retail premises to be established in the precinct; No acceptable solution is nominated (c) a minimum of 5,000m ² gross floor area in the Retail Sub-precinct; No acceptable solution is nominated (i) 15,000m ² gross floor area in the whole of the Commercial Sub-precinct, Main Street North Sub-precinct and Main Street North Sub-precinct for an access to prevailing breezes; and di directorportunities with streets oriented to permeability and incorporates a street network that is interconnected and highly leight whereby:- B9.1 09 Development is oriented to respect the local climatic opportunities with streets oriented to maximize access to prevailing breezes; and diverse oriented to respect the local climatic opoportunitis with streets oriented to apuels and cochesive movement		(a)			
activities; (b) development accommodates generous urban open space linkages between Maud Street and the Parkland Sub-precinct and facilitates bicycle and pedestrian permeability. Development Entitlements: 08 O8 Development complies with the following development entitlements:- (a) a minimum of 2,000 dwellings to be established in the precinct; which is limited to the following:- No acceptable solution is nominated (b) a maximum of 65,000m ² gross floor area of retail premises to be established in the precinct; No acceptable solution is nominated (i) 50,000m ² gross floor area in the Retail Sub-precinct (min Street South Sub-precinct; explicit, Sub-precinct; No acceptable solution is nominated (ii) 15,000m ² gross floor area in the whole of the Commercial Sub-precinct, and Main Street North Sub-precinct, and Main Street North Sub-precinct, and Main Street North Sub-precinct, and for area in the whole of permeability and incorporates a street network that is interconnected and highly legible whereby:- S9.1 (a) development is oriented to respect the local climatic opportunities with streets oriented to maximize access to prevailing breezes; and public open space or civic plaza that serves as a community focal point and gathering place. S9.1 O10 Development is designed so that the size and orientation of a lot ensure of streets that are responsive to the urban context and which provide portunities S1.1 Development is designed to respect that are responsive to the urban context and maximus caccess. S10.1					
(b) development accommodates generous urban open space linkages between Maud Street and the Parkhand Sub-precinct and facilitates bicycle and pedestrian permeability. Image: Comment of the precinct of the following development complies with the following development antitements:- (a) a minimum of 2,000 dwellings to be established in the precinct; (b) a maximum of 65,000m² gross floor area of retail premises to be established in the precinct; (b) a maximum of 65,000m² gross floor area in the Retail Sub-precinct: (i) 15,000m² gross floor area in the Retail Sub-precinct; and Main Street South Sub-precinct and Main Street South Sub-precinct and Main Street North Sub-precinct (Matter Planutint) and the interconnected and highly legible whereby:- (a) development is oriented to respect the local climatic opportunities with streets oriented to respect the local climatic opportunities with streets oriented to maximize access to prevailing breezes; and the development provides high levels of access to a public open space or civic plaza that serves as a community focal point and gathering places. O10 Development is designed so that the size and orientation of a lot ensures optimum solar access. O11 Development is designed so that the size and orie			• •		
open space linkages between Maud Street and the Parkland Sub-precinct and facilitates bicycle and pedestrian permeability. Development Entitlements O8 Development complies with the following development entitlements:- (a) a minimum of 2,000 dwellings to be established in the precinct; (b) a maximum of 50,000m² gross floor area of retail premises to be established in the precinct; (i) 50,000m² gross floor area in the Retail Sub-precinct; (ii) 15,000m² gross floor area in the Retail Sub-precinct; (ii) 15,000m² gross floor area in the Retail Sub-precinct; (ii) 15,000m² gross floor area of commercial Sub-precinct; Main Street South Sub-precinct combined; (c) a maximum of 150,000m² gross floor area of commercial uses (other than retail premises) to be established in the precinct. Development ensures that street blocks are based on a grid pattern with a block dimension of not more than 170m and a length to with ratio of not more than 170m and a length to with ratio of not more than 170m and a length to with ratio of not more than 170m and a length to with ratio of not more than 170m and a length to with ratio of not more than 170m and a length to with ratio of not more than 170m and a length to with ratio of not more than 170m and a length to with ratio of not more than 170m and a length to with ratio of not more than 170m and a length to with ratio of not more than 170m and a length to with ratio of not more than 170m and a length to with ratio of not more than 170m and a length to with ratio of not more than 170m and a length to with ratio of not more than 170m and a length to with ratio of not more than 170m and a length to with ratio of not more than 170m and a length to with ratio of not more than 17		(h)	· · · · · · · · · · · · · · · · · · ·		
the Parkland Sub-precinct and facilitates bicycle and pedestrian permeability. Development Entitlements: O8 Development complies with the following development entitlements:- (a) a minimum of 2,000 dwellings to be established in the precinct; (b) a maximum of 65,000m² gross floor area of retail premises to be established in the precinct; (i) 50,000m² gross floor area in the Retail Sub-precinct and Main Street Network (c) a maximum of 150,000m² gross floor area of commercial sub-precinct, Main Street North Sub-precinct combined; (c) a maximum of 150,000m² gross floor area of commercial uses (other than retail premises) to be established in the precinct. S9.1 Street Network OP Development is designed to ensure a high level of permeability and incorporates a street network that is interconnected and highly legible whereby:-		(0)			
Development Entitlements O8 Development complies with the following development entitlements:- (a) a minimum of 2,000 dwellings to be established in the precinct; (b) a maximum of 65,000m² gross floor area of retail premises to be established in the precinct; (i) 50,000m² gross floor area in the Retail Sub-precinct; much is limited to the following:- (i) 50,000m² gross floor area in the whole of the Commercial Sub-precinct, Main Street North Sub-precinct combined; (c) a maximum of 150,000m² gross floor area of commercial uses (other than retail premises) to be established in the precinct. Street Network O9 Development is designed to ensure a high level of commercial uses (other than retail premises) to be established in the precinct. (a) development is oriented to respect the local climatic opportunities with street soriented to maximize access to prevailing breezes; and (b) development is oriented to respect the local climatic opportunities with streets oriented to maximize access to prevailing breezes; and (b) development is designed so that the size and orientation of a lot ensures optimum solar access. S10.1 Development is designed so that the size and orientation of a lot ensure soptimum solar access. S11.1 Development is designed to ensure are provide for a diversity of lot sizes and cross streets and lanes to diversity of lot sizes and cross streets and lanes to diversity of lot sizes and cross streets and lanes to diversity of lot sizes and cross streets and lanes to diversity of lot sizes and cross streets and lanes to diversity of lot sizes and cross streets and lanes to diversity of lot sizes and cross streets and lanes to d					
08 Development complies with the following development entitlements:- (a) a minimum of 2,000 dwellings to be established in the precinct; (b) a maximum of 65,000m² gross floor area of retail premises to be established in the precinct; (i) 50,000m² gross floor area in the Retail Sub-precinct; (ii) 15,000m² gross floor area in the Retail Sub-precinct; (ii) 15,000m² gross floor area in the Retail Sub-precinct; (ii) 15,000m² gross floor area of commercial sub-precinct, Main Street South Sub-precinct combined; (c) a maximum of 150,000m² gross floor area of commercial uses (other than retail premises) to be established in the precinct. Street Network O9 Development is designed to ensure a high level of permeability and incorporates a street network that is interconnected and highly legible whereby:-					
development entitlements:- (a) a minimum of 2,000 dwellings to be established in the precinct; (b) a maximum of 65,000m ² gross floor area of retail premises to be established in the precinct; which is limited to the following:- (i) 50,000m ² gross floor area in the Retail Sub-precinct; (i) 15,000m ² gross floor area in the whole of the Commercial Sub-precinct, (ii) 15,000m ² gross floor area of commercial Sub-precinct, Main Street North Sub-precinct combined; (c) a maximum of 150,000m ² gross floor area of commercial uses (other than retail premises) to be established in the precinct. Street Network 09 Development is designed to ensure a high level of permeability and incorporates a street network that is interconnected and highly legible whereby:- (a) development is oriented to respect the local climatic opportunities with streets oriented to maximize access to prevailing breezes; and (b) development provides high levels of access to a public open space or civic plaza that serves as a community focal point and gathering places. S10.1 Development is designed so that the size and orientation of a lot ensure optimum solar access. S11.1 Development is designed to ensure that are responsive to the urban context and which provide opportunities		1			1
 (a) a minimum of 2,000 dwellings to be established in the precinct; (b) a maximum of 65,000m² gross floor area of retail premises to be established in the precinct; which is limited to the following:- (i) 50,000m² gross floor area in the Retail Sub-precinct; (ii) 15,000m² gross floor area in the whole of the Commercial Sub-precinct, Main Street South Sub-precinct and Main Street North Sub-precinct combined; (c) a maximum of 150,000m² gross floor area of commercial uses (other than retail premises) to be established in the precinct. Street Network OPevelopment is designed to ensure a high level of permeability and incorporates a street network that is interconnected and highly legible whereby:- (a) development is oriented to respect the local climatic opportunities with streets oriented to maximize access to prevailing breezes; and (b) development provides high levels of access to a public open space or civic plaza that serves as a community focal point and gathering places. OBevelopment is designed so that the size and orientation of a lot ensures optimum solar access. Development is designed to ensure a responsive to the urban context and which provide opportunities S11.1 	08		1 1 0		No acceptable solution is nominated
 in the precinct; a maximum of 150,000m² gross floor area of commercial uses (other than retail premises) to be established in the precinct. Street Network Bevelopment is designed to ensure a high level of permeability and incorporates a street network that is interconnected and highly legible whereby:- (a) development is oriented to respect the local climatic opportunities with streets oriented to maximize access to prevailing brezes; and (b) development provides high levels of access to a public open space or civic plaza that serves as a community focal point and gathering places. Bovelopment is designed so that the size and orientation of a lot ensures optimum solar access. Bovelopment is designed so that the size and orientation of a lot ensures optimum solar access. Bovelopment is designed to ensure that are responsive to the whan context and which provide opportunities S11.1 Development is designed to ensure that are responsive to the whan context and which provide opportunities 			1		
 (b) a maximum of 65,000m² gross floor area of retail premises to be established in the precinct; which is limited to the following:- (i) 50,000m² gross floor area in the Retail Sub-precinct; (ii) 15,000m² gross floor area in the Retail Sub-precinct; (iii) 15,000m² gross floor area in the whole of the Commercial Sub-precinct, Main Street South Sub-precinct and Main Street North Sub-precinct combined; (c) a maximum of 150,000m² gross floor area of commercial uses (other than retail premises) to be established in the precinct. Street Network 9Perceologine is designed to ensure a high level of permeability and incorporates a street network that is interconnected and highly legible whereby:-		(a)	6		
retail premises to be established in the precinct; which is limited to the following:- (i) 50,000m² gross floor area in the Retail Sub-precinct; (ii) 15,000m² gross floor area in the whole of the Commercial Sub-precinct, Main Street South Sub-precinct and Main Street North Sub-precinct combined; (c) a maximum of 150,000m² gross floor area of commercial uses (other than retail premises) to be established in the precinct.S9.1Street NetworkO09Development is designed to ensure a high level of permeability and incorporates a street network that is interconnected and highly legible whereby:- (a) development is oriented to respect the local climatic opportunities with streets oriented to maximize access to prevailing breezes; and (b) development provides high levels of access to a public open space or civic plaza that serves as a community focal point and gathering places.S10.1010Development is designed so that the size and orientation of a lot ensures optimum solar access.S11.1Development is designed to ensure that are responsive to the urban context and which provide opportunities		(b)			
 which is limited to the following:- (i) 50,000m² gross floor area in the Retail Sub-precinct; (ii) 15,000m² gross floor area in the whole of the Commercial Sub-precinct, Main Street South Sub-precinct and Main Street North Sub-precinct combined; (c) a maximum of 150,000m² gross floor area of commercial uses (other than retail premises) to be established in the precinct. Street Network OP Development is designed to ensure a high level of permeability and incorporates a street network that is interconnected and highly legible whereby:- (a) development is oriented to respect the local climatic opportunities with streets oriented to maximize access to prevailing breezes; and (b) development provides high levels of access to a public open space or civic plaza that serves as a community focal point and gathering places. O10 Development is designed so that the size and orientation of a lot ensures optimum solar access. O11 Development is designed to ensure a responsive to the uban context and which provide opportunities		(0)			
(i) 50,000m² gross floor area in the Retail Sub-precinct;(ii) 15,000m² gross floor area in the whole of the Commercial Sub-precinct, Main Street South Sub-precinct and Main Street North Sub-precinct combined;(ii) 15,000m² gross floor area of commercial uses (other than retail premises) to be established in the precinct.Street Network09Development is designed to ensure a high level of permeability and incorporates a street network that is interconnected and highly legible whereby:- (a) development is oriented to respect the local climatic opportunities with streets oriented to maximize access to prevailing breezes; and (b) development provides high levels of access to a public open space or civic plaza that serves as a community focal point and gathering places.S9.1Development is designed so that the size and orientation of a lot ensures optimum solar access.010Development is designed so that the size and orientation of a lot ensures optimum solar access.S10.1Development is designed to ensure lots provide for a diversity of lot sizes and cross streets and lanes to					
Sub-precinct; (ii) 15,000m² gross floor area in the whole of the Commercial Sub-precinct and Main Street South Sub-precinct combined; (c) a maximum of 150,000m² gross floor area of commercial uses (other than retail premises) to be established in the precinct.Sub- precinct and Main Street North Sub-precinct and Main Street North Sub-precinct combined; (c) a maximum of 150,000m² gross floor area of commercial uses (other than retail premises) to be established in the precinct.Sub- precinct and Main Street North Sub-precinct and Main Street North Sub-precinct and Main Street North Sub-precinct and Main Street North Sub-precinct and Name Street Street North Sub-precinct And Name Street North Sub-precinct And Name Street North Sub-precinct And Name Street North Sub-precinct And Nich Street Street North Sub-precinct And Nich Street Street North Sub-precinct And Nich Street Street North And Nore Street Street North And Nich Street Street North An and a length to width ratio of not more than 1:4.09Development is oriented to respect the local climatic opportunities with streets oriented to maximize access to prevailing breezes; and (b) development provides high levels of access to a public open space or civic plaza that serves as a community focal point and gathering places.S9.1Development is designed so that the majority of streets are aligned to 20 degrees of north.010Development is designed so that the size and orientation of a lot ensures optimum solar access.S10.1Development is designed to ensure lo					
the Commercial Sub-precinct, Main Street South Sub-precinct combined; (c) a maximum of 150,000m² gross floor area of commercial uses (other than retail premises) to be established in the precinct.S9.1Street NetworkDevelopment is designed to ensure a high level of permeability and incorporates a street network that is interconnected and highly legible whereby:- (a) development is oriented to respect the local climatic opportunities with streets oriented to maximize access to prevailing breezes; and (b) development provides high levels of access to a public open space or civic plaza that serves as a community focal point and gathering places.S10.1Development is designed so that the majority of streets are aligned to 20 degrees of north.010Development provides for streets that are responsive to the urban context and which provide opportunitiesS11.1Development is designed to ensure lots provide for a diversity of lot sizes and cross streets and lanes to					
South Sub-precinct and Main Street North Sub-precinct combined; (c) a maximum of 150,000m² gross floor area of commercial uses (other than retail premises) to be established in the precinct.South Sub-precinct combined; (c) a maximum of 150,000m² gross floor area of commercial uses (other than retail premises) to be established in the precinct.South Sub-precinct combined; (c) a maximum of 150,000m² gross floor area of commercial uses (other than retail premises) to be established in the precinct.South Sub-precinct combined; (c) a maximum of 150,000m² gross floor area of permeability and incorporates a street network that is interconnected and highly legible whereby:- (a) development is oriented to respect the local climatic opportunities with streets oriented to maximize access to prevailing breezes; and (b) development provides high levels of access to a public open space or civic plaza that serves as a community focal point and gathering places.South Sub-precinct (Master Plan Unit) and their design which is to provide a safe, legible and cohesive movement network will be addressed as part of the master planning process.010Development is designed so that the size and orientation of a lot ensures optimum solar access.S10.1Development is designed so that the majority of streets are aligned to 20 degrees of north.011Development provides for streets that are responsive to the urban context and which provide opportunitiesS11.1Development is designed to ensure lots provide for a diversity of lot sizes and cross streets and lanes to					
Sub-precinct combined; (c) a maximum of 150,000m² gross floor area of commercial uses (other than retail premises) to be established in the precinct.Sub-precinct combined; gross floor area of commercial uses (other than retail premises) to be established in the precinct.Street NetworkDevelopment is designed to ensure a high level of permeability and incorporates a street network that is interconnected and highly legible whereby:- (a) development is oriented to respect the local climatic opportunities with streets oriented to maximize access to prevailing breezes; and (b) development provides high levels of access to a public open space or civic plaza that serves as a community focal point and gathering places.S10.1Development is designed so that the size and are aligned to 20 degrees of north.010Development provides for streets that are responsive to the urban context and which provide opportunitiesS10.1Development is designed to ensure lots provide for a diversity of lot sizes and cross streets and lanes to					
(c) a maximum of 150,000m² gross floor area of commercial uses (other than retail premises) to be established in the precinct.Street Network09Development is designed to ensure a high level of permeability and incorporates a street network that is interconnected and highly legible whereby:- (a) development is oriented to respect the local climatic opportunities with streets oriented to maximize access to prevailing breezes; and (b) development provides high levels of access to a public open space or civic plaza that serves as a community focal point and gathering places.S9.1Development is designed so that the size and orientation of a lot ensures optimum solar access.S10.1010Development provides for streets that are responsive to the urban context and which provide opportunitiesS10.1Development is designed to ensure lots provide for a diversity of lot sizes and cross streets and lanes to					
commercial uses (other than retail premises) to be established in the precinct.SecondStreet NetworkDevelopment is designed to ensure a high level of permeability and incorporates a street network that is interconnected and highly legible whereby:- (a) development is oriented to respect the local climatic opportunities with streets oriented to maximize access to prevailing breezes; and (b) development provides high levels of access to a public open space or civic plaza that serves as a community focal point and gathering places.S9.1Development is designed so that the size and orientation of a lot ensures optimum solar access.S10.1Development is designed to ensure lots provide for a diversity of lot sizes and cross streets and lanes to		(c)			
be established in the precinct.Street Network09Development is designed to ensure a high level of permeability and incorporates a street network that is interconnected and highly legible whereby:- (a) development is oriented to respect the local climatic opportunities with streets oriented to maximize access to prevailing breezes; and (b) development provides high levels of access to a public open space or civic plaza that serves as a community focal point and gathering places.S9.1Development is designed so that the size and orientation of a lot ensures optimum solar access.S10.1Development is designed to ensure lots provide for a diversity of lot sizes and cross streets and lanes to					
Street Network 09 Development is designed to ensure a high level of permeability and incorporates a street network that is interconnected and highly legible whereby:- (a) development is oriented to respect the local climatic opportunities with streets oriented to maximize access to prevailing breezes; and (b) development provides high levels of access to a public open space or civic plaza that serves as a community focal point and gathering places. S10.1 Development is designed so that the size and orientation of a lot ensures optimum solar access. S10.1 Development is designed to ensure lots provide for a to the urban context and which provide opportunities					
 Development is designed to ensure a high level of permeability and incorporates a street network that is interconnected and highly legible whereby:- (a) development is oriented to respect the local climatic opportunities with streets oriented to maximize access to prevailing breezes; and (b) development provides high levels of access to a public open space or civic plaza that serves as a community focal point and gathering places. 010 Development is designed so that the size and orientation of a lot ensures optimum solar access. 011 Development provides for streets that are responsive to the urban context and which provide opportunities S1.1 	Street Net	twork	×	•	
 interconnected and highly legible whereby:- (a) development is oriented to respect the local climatic opportunities with streets oriented to maximize access to prevailing breezes; and (b) development provides high levels of access to a public open space or civic plaza that serves as a community focal point and gathering places. 010 Development is designed so that the size and orientation of a lot ensures optimum solar access. 011 Development provides for streets that are responsive to the urban context and which provide opportunities S10.1 Development is designed to ensure lots provide for a diversity of lot sizes and cross streets and lanes to		Dev		S9.1	Development ensures that street blocks are based on a
 (a) development is oriented to respect the local climatic opportunities with streets oriented to maximize access to prevailing breezes; and (b) development provides high levels of access to a public open space or civic plaza that serves as a community focal point and gathering places. 010 Development is designed so that the size and orientation of a lot ensures optimum solar access. 011 Development provides for streets that are responsive to the urban context and which provide opportunities S10.1 S10.1 S10			· ·		
 climatic opportunities with streets oriented to maximize access to prevailing breezes; and (b) development provides high levels of access to a public open space or civic plaza that serves as a community focal point and gathering places. Development is designed so that the size and orientation of a lot ensures optimum solar access. Development provides for streets that are responsive to the urban context and which provide opportunities S10.1 Development is designed to ensure solution of a lot ensure solution of a lot ensures optimum solar access. Development provides for streets that are responsive to the urban context and which provide opportunities 		inter	rconnected and highly legible whereby:-		170m and a length to width ratio of not more than 1:4.
Image: Community of a lot ensures optimum solar access.Image: Community of a lot ensures optimum solar access.Image: Community of a lot ensures optimum solar access.010Development provides for streets that are responsive to the urban context and which provide opportunitiesS10.1Development is designed so that the majority of streets are aligned to 20 degrees of north.011Development provides for streets that are responsive to the urban context and which provide opportunitiesS11.1Development is designed to ensure lots provide for a diversity of lot sizes and cross streets and lanes to		(a)			Mater The second Commence of Comme
 (b) development provides high levels of access to a public open space or civic plaza that serves as a community focal point and gathering places. 010 Development is designed so that the size and orientation of a lot ensures optimum solar access. 011 Development provides for streets that are responsive to the urban context and which provide opportunities S10.1 Development is designed to ensure lots provide opportunities S11.1 Development is designed to ensure lots provide for a diversity of lot sizes and cross streets and lanes to 					
 (b) development provides might levels of access to a public open space or civic plaza that serves as a community focal point and gathering places. 010 Development is designed so that the size and orientation of a lot ensures optimum solar access. 011 Development provides for streets that are responsive to the urban context and which provide opportunities S10.1 Development is designed to ensure lots provide for a diversity of lot sizes and cross streets and lanes to 			maximize access to prevailing breezes; and		
outputpublic open space of ervic plaza marserves as a community focal point and gathering places.the master planning process.010Development is designed so that the size and orientation of a lot ensures optimum solar access.S10.1Development is designed so that the majority of streets are aligned to 20 degrees of north.011Development provides for streets that are responsive to the urban context and which provide opportunitiesS11.1Development is designed to ensure lots provide for a diversity of lot sizes and cross streets and lanes to		(b)			
010 Development is designed so that the size and orientation of a lot ensures optimum solar access. S10.1 Development is designed so that the majority of streets are aligned to 20 degrees of north. 011 Development provides for streets that are responsive to the urban context and which provide opportunities S11.1 Development is designed to ensure lots provide for a diversity of lot sizes and cross streets and lanes to					· · ·
orientation of a lot ensures optimum solar access. are aligned to 20 degrees of north. 011 Development provides for streets that are responsive to the urban context and which provide opportunities S11.1 Development is designed to ensure lots provide for a diversity of lot sizes and cross streets and lanes to			community focal point and gathering places		· · · · ·
011 Development provides for streets that are responsive to the urban context and which provide opportunities S11.1 Development is designed to ensure lots provide for a diversity of lot sizes and cross streets and lanes to			community focal point and gathering places.		
to the urban context and which provide opportunities diversity of lot sizes and cross streets and lanes to	010	Dev		S10.1	Development is designed so that the majority of streets
		orie	elopment is designed so that the size and ntation of a lot ensures optimum solar access.		are aligned to 20 degrees of north.
for a range of local street profiles including provide finer grain streetscapes.		orie Dev	elopment is designed so that the size and ntation of a lot ensures optimum solar access. elopment provides for streets that are responsive		are aligned to 20 degrees of north. Development is designed to ensure lots provide for a
		ories Dev to th	elopment is designed so that the size and ntation of a lot ensures optimum solar access. elopment provides for streets that are responsive the urban context and which provide opportunities		are aligned to 20 degrees of north. Development is designed to ensure lots provide for a diversity of lot sizes and cross streets and lanes to

	Sposifia Outcomes		Accontable Solutions
	Specific Outcomes laneways, rear lanes and main streets.		Acceptable Solutions
012	Development provides for the following: (a) larger consolidated floor plates for commercial development;	S12.1	Development provides for a residential building to face north onto streets where possible.
	(b) longer narrower sites which enable cross ventilation for residential development.	S12.2	Development provides a commercial building to face south where possible.
Mix of U			
013	Development provides for the mix of residential and non-residential uses stated in the Table below:- Retail and Main Street Main Street North Sub- precincts Commercial Sub-precincts Main Street South Sub- precincts Residential Sub-precinct Maximum 40% of the gross floor area for residential uses. 100% of the gross floor area for residential uses. Maximum 70% of the gross floor area for residential uses. Minimum 90% of the gross floor area for residential uses.		No acceptable solution is nominated
Built For		L	
014	 Development does not exceed the maximum building height specifically identified on Map 5.5 (Maroochydore Master Planned Area Height of Buildings and Structures) with the exception of the following:- (a) development provides for buildings of a maximum height of (56 metres and not more than 16 storeys) within the Retail Sub-precinct of the Maroochydore Central Precinct (Master Plan Unit) where it can be demonstrated that the buildings achieve excellence in environmentally sustainable building design; (b) development provides for one landmark building to a maximum height of 70 metres but not more than 18 storeys within the Retail Sub-precinct (Master Plan Unit) where it can be demonstrated that building to a maximum height of 70 metres but not more than 18 storeys within the Retail Sub-precinct of the Maroochydore Central Precinct (Master Plan Unit) where it can be demonstrated that the building: (i) achieves excellence in environmentally sustainable building design; and 	S14.1 S14.2	 Development for a building stated in Specific Outcome 014(a) achieves a certified minimum 4 star rating in accordance with the Green Star Office Rating System or otherwise meets or exceeds contemporary best practice measured at a national level. Development for a building stated in Specific Outcome 014(b): (a) achieves a certified minimum 5 star rating in accordance with the Green Star Office Rating System or otherwise meets or exceeds contemporary best practice measured at a national level; and (b) is endorsed by the Council's Urban Design Advisory Board.
	(ii) is iconic in nature and of the highest		
015	architectural design excellence. Development does not exceed, unless stated in a master plan, the following plot ratio:- (a) 3.0 where in a 10 storey building height area; (b) 2.0 where in a 6 storey building height area; (c) 1.5 where in a 4 storey building height area.		No acceptable solution is nominated
016	Development provides the landscape and frontage treatments and other urban design elements for the site specified on Map 5.6 (Maroochydore PAC Master Planned Area Active Frontages, Gateways and Activity Nodes).		No acceptable solution is nominated
017	 Development provides that a building in the Retail Sub-precinct, Main Street North Sub-precinct and Community Facilities Sub-precincts has a clearly defined podium and slender tower form to achieve the following:- (a) allow for light and air penetration; (b) provide for an adequate level of privacy and outlook; (c) avoid excessively wide facades; (d) ensure a human scale of development at street level; (e) avoid wind tunnelling effects. 		No acceptable solution is nominated
018	Development ensures that a building achieves the		No acceptable solution is nominated

	Specific Outcomes following:-	Acceptable Solutions
	 (a) contributes to a cohesive streetscape; (b) provides for a human scale at street level and adjoining urban open space, bicycle and pedestrian thoroughfares. 	
019	Development ensures that the civic plaza is well connected to parts of the Parkland Sub-precinct.	No acceptable solution is nominated
O20	Development provides a transit station and interchange (CAMCOS) as an essential component of the Retail Sub-precinct of the Maroochydore Central Precinct (Master Plan Unit), delivering multi modal local and regional public transport services to the heart of the Maroochydore Principal Activity Centre, which is integrated with surrounding public spaces and built form.	No acceptable solution is nominated
021	 Development provides for 40% of land within the precinct as urban open space (including waterway area), which achieves the following:- (a) is integrated with the external open space network; (b) is capable of accommodating elements of the sub-regional level parkland network; (c) facilitates opportunities for passive and active recreation and community event and gathering places; (d) can accommodate formal gardens, community gardens and natural vegetation; (e) is integrated with and provides for the establishment of an expansive public pedestrian promenade in public ownership along the full length of the Maud Canal in accordance with the specifications shown in Figure 5.1 (Maroochydore Public Pedestrian Promenade Location and Design) 	No acceptable solution is nominated
022	 Development provides for the following:- (a) the finished ground surface levels of new lots following building work to be above the defined flood event to protect the development from the risk of flooding; (b) undeveloped lots which will be subject to subsequent building work that is likely to involve basement excavation may temporarily have lower ground surface levels which may be raised to above the defined flood event at the time of building work utilising fill material from basement excavation works; (c) all lots are to be free draining, avoid pondage of stormwater and are not to cause any adverse amenity impact or other nuisance. 	No acceptable solution is nominated
	lity and Accessibility	
023	 Development provides for the following:- (a) a public pedestrian promenade in public ownership extending along the full frontage of Cornmeal Creek and the Maud Canal to the transit station and interchange (CAMCOS); (b) shade structures, landscaping and directional signage to be installed within the promenade. 	S23.1 Development provides a public pedestrian promenade along the full frontage of Cornmeal Creek and the Maud Canal to the transit station and interchange (CAMCOS) designed and constructed in accordance with the specifications shown on Figure 5.1 (Maroochydore Public Pedestrian Promenade Location and Design).
024	Development treats Maud Canal as a key landscape feature which supports, rather than prevents, interconnectivity within the Maroochydore Central Precinct (Master Plan Unit) and to other precincts in the Maroochydore Principal Activity Centre.	No acceptable solution is nominated
025	Development designs the Parkland Sub-precinct and in particular the Maud Canal waterway to provide for flood immunity for the balance of the Maroochydore Central Precinct (Master Plan Unit) for the defined flood event.	No acceptable solution is nominated
O26	Development designs the Maud Canal channel to ensure it remains tidal, with permanent water capable	No acceptable solution is nominated

	Specific Outcomes		Acceptable Solutions
	of maintaining an acceptable level of water quality, amenity and usability for recreational purposes.		
Natural H	lazards		
027	 Development provides an efficient drainage network which:- (a) provides capacity for stormwater discharge; (b) minimises flood risk from major rainfall events; and (c) does not result in adverse impacts upstream or downstream. 	S27.1	Development provides development and storm water drainage infrastructure in accordance with a flood and drainage study submitted to and approved by the Council.
Sequencin	ng and Planning of Development		
028	Development is carried out in accordance with the master plans specified in Section 2.3 (Master Planned Area Master Planning Process).		No acceptable solution is nominated

2.5.25 Overall Outcomes for the Development of Infrastructure and Services

- (1) Development in the Master Planned Area is consistent with the development entitlements and other assumptions upon which infrastructure has been planned or provided by the local government or other infrastructure provider.
- (2) Development in the Master Planned Area provides for safe, efficient, well located and legible infrastructure and services networks in accordance with the following:-
 - (a) the Maroochydore PAC Structure Plan, in particular the structure plan maps and *Maroochy Plan 2000* other than to the extent that an infrastructure arrangement applicable to the land the subject of the development specifically states that the infrastructure arrangement is to prevail over the Maroochydore PAC Structure Plan and *Maroochy Plan 2000* to the extent of an inconsistency;
 - (b) an infrastructure arrangement applicable to the land the subject of the development.
- (3) Development in the Master Planned Area ensures the infrastructure and services necessary to service the development are provided ahead of or in conjunction with the development.
- (4) Development in the Master Planned Area ensures the infrastructure and services are protected and enhanced.
- (5) Development in the Master Planned Area ensures the infrastructure and services are safe, efficient, well located and legible.
- (6) Development in the Master Planned Area ensures that infrastructure corridors and areas are identified, planned and designed to minimise land use conflict, allow effective integration within the design of the development and allow for flexibility to accommodate future needs.
- (7) Development in the Master Planned Area ensures that infrastructure is co-located to achieve cost efficiencies and reduce the potential environmental and social impacts generated by the construction, operation and maintenance of multiple infrastructure corridors.
- (8) Development in the Master Planned Area ensures that infrastructure is planned, designed and constructed to maximise immunity to risks associated with natural disasters and other public emergencies.

2.5.26 Specific Outcomes for the Development of Infrastructure and Ser

	Specific Outcomes	Acceptable Solutions
Infrastri	icture Generally	
01	 Development provides for the orderly and efficient provision of planned infrastructure as specified in the following:- (a) the Maroochydore PAC Structure Plan; (b) the other parts of the Maroochy Plan 2000; (c) for the Maroochydore Central Precinct (Master Plan Unit), the sequencing of development and infrastructure identified conceptually on Map. 5.7 (Maroochydore PAC Master Planned Area Maroochydore Central Precinct (Master Plan Unit) Sequencing of Development and Infrastructure) and Table 2.5.26 Sequencing of Development and Infrastructure for the Maroochydore Central Precinct (Master Plan Unit). 	No acceptable solution is nominated
02	 Development facilitates and does not delay or compromise the efficient, effective, timely and sustainable provision of the following:- (a) the infrastructure specified in the structure plan maps; (b) other infrastructure not specified in the structure plan maps; (c) services in the Master Planned Area. 	No acceptable solution is nominated
03	Development is carried out in accordance with the infrastructure networks specified in the structure plan maps unless otherwise stated in an infrastructure arrangement applicable to the relevant items of the applicable infrastructure network.	No acceptable solution is nominated.
04	Development is consistent with the development entitlements upon which the infrastructure and	No acceptable solution is nominated

161

	Specific Outcomes	Acceptable Solutions
	other development obligations have been provided	
	and planned by the local government or other	
	infrastructure providers.	
05	Development does not adversely impact on or	No acceptable solution is nominated.
	compromise existing or planned infrastructure and	1
	services networks.	
06	Development protects that part of the Master	No acceptable solution is nominated.
	Planned Area which is required for planned or	
	proposed infrastructure and services.	
07	Development provides infrastructure to service the	No acceptable solution is nominated
	development where:-	
	(a) the existing infrastructure provided by an	
	infrastructure provider that is necessary to	
	service the development is not adequate; or	
	(b) the infrastructure to be provided by an infrastructure provider to service the	
	development is necessary, but is not yet available; or	
	(c) the development is not consistent with the	
	development entitlements and assumptions	
	upon which infrastructure has been provided	
	or is planned to be provided by an	
	infrastructure provider.	
08	Development provides infrastructure and services	No acceptable solution is nominated
	which achieves the following:-	
	(a) meets the standards at the least whole of life	
	cycle cost, including avoiding unnecessary	
	duplication;	
	(b) is robust and fit for the purpose and intended	
	period of operation;	
	(c) is easily maintained without unnecessarily	
	requiring specialist expertise or equipment;	
	(d) is comprised of components and materials that are as readily accessible and available as	
	reasonably practicable;	
	(e) is readily integrated with the existing	
	infrastructure and service networks and	
	facilitates the orderly provision of future	
	infrastructure and service networks.	
Road Tran.	sport Infrastructure Network	
Road Tran. 09	sport Infrastructure Network Development is carried out in accordance with:-	No acceptable solution is nominated.
	Development is carried out in accordance with:-	No acceptable solution is nominated.
	Development is carried out in accordance with:- (a) the road transport infrastructure network	No acceptable solution is nominated.
	Development is carried out in accordance with:- (a) the road transport infrastructure network identified conceptually for the	No acceptable solution is nominated.
	Development is carried out in accordance with:- (a) the road transport infrastructure network identified conceptually for the Maroochydore Central Precinct (Master	No acceptable solution is nominated.
	Development is carried out in accordance with:- (a) the road transport infrastructure network identified conceptually for the	No acceptable solution is nominated.
	Development is carried out in accordance with:- (a) the road transport infrastructure network identified conceptually for the Maroochydore Central Precinct (Master Plan Unit) and identified specifically outside	No acceptable solution is nominated.
	Development is carried out in accordance with:- (a) the road transport infrastructure network identified conceptually for the Maroochydore Central Precinct (Master Plan Unit) and identified specifically outside of the Maroochydore Central Precinct	No acceptable solution is nominated.
	Development is carried out in accordance with:- (a) the road transport infrastructure network identified conceptually for the Maroochydore Central Precinct (Master Plan Unit) and identified specifically outside of the Maroochydore Central Precinct (Master Plan Unit) on Map 5.8 (Maroochydore PAC Master Planned Area Road Transport Infrastructure	No acceptable solution is nominated.
	Development is carried out in accordance with:- (a) the road transport infrastructure network identified conceptually for the Maroochydore Central Precinct (Master Plan Unit) and identified specifically outside of the Maroochydore Central Precinct (Master Plan Unit) on Map 5.8 (Maroochydore PAC Master Planned Area Road Transport Infrastructure Network); and	No acceptable solution is nominated.
	Development is carried out in accordance with:- (a) the road transport infrastructure network identified conceptually for the Maroochydore Central Precinct (Master Plan Unit) and identified specifically outside of the Maroochydore Central Precinct (Master Plan Unit) on Map 5.8 (Maroochydore PAC Master Planned Area Road Transport Infrastructure Network); and (b) the road transport infrastructure network	No acceptable solution is nominated.
	Development is carried out in accordance with:- (a) the road transport infrastructure network identified conceptually for the Maroochydore Central Precinct (Master Plan Unit) and identified specifically outside of the Maroochydore Central Precinct (Master Plan Unit) on Map 5.8 (Maroochydore PAC Master Planned Area Road Transport Infrastructure Network); and (b) the road transport infrastructure network complies with the standards specified in the	No acceptable solution is nominated.
	Development is carried out in accordance with:- (a) the road transport infrastructure network identified conceptually for the Maroochydore Central Precinct (Master Plan Unit) and identified specifically outside of the Maroochydore Central Precinct (Master Plan Unit) on Map 5.8 (Maroochydore PAC Master Planned Area Road Transport Infrastructure Network); and (b) the road transport infrastructure network complies with the standards specified in the Planning Scheme Policy for the	No acceptable solution is nominated.
	Development is carried out in accordance with:- (a) the road transport infrastructure network identified conceptually for the Maroochydore Central Precinct (Master Plan Unit) and identified specifically outside of the Maroochydore Central Precinct (Master Plan Unit) on Map 5.8 (Maroochydore PAC Master Planned Area Road Transport Infrastructure Network); and (b) the road transport infrastructure network complies with the standards specified in the	No acceptable solution is nominated.
09	 Development is carried out in accordance with:- (a) the road transport infrastructure network identified conceptually for the Maroochydore Central Precinct (Master Plan Unit) and identified specifically outside of the Maroochydore Central Precinct (Master Plan Unit) on Map 5.8 (Maroochydore PAC Master Planned Area Road Transport Infrastructure Network); and (b) the road transport infrastructure network complies with the standards specified in the <i>Planning Scheme Policy</i> for the <i>Maroochydore PAC Structure Plan.</i> 	
	Development is carried out in accordance with:- (a) the road transport infrastructure network identified conceptually for the Maroochydore Central Precinct (Master Plan Unit) and identified specifically outside of the Maroochydore Central Precinct (Master Plan Unit) on Map 5.8 (Maroochydore PAC Master Planned Area Road Transport Infrastructure Network); and (b) the road transport infrastructure network complies with the standards specified in the Planning Scheme Policy for the Maroochydore PAC Structure Plan. Development provides road transport infrastructure	No acceptable solution is nominated. No acceptable solution is nominated.
09	Development is carried out in accordance with:- (a) the road transport infrastructure network identified conceptually for the Maroochydore Central Precinct (Master Plan Unit) and identified specifically outside of the Maroochydore Central Precinct (Master Plan Unit) on Map 5.8 (Maroochydore PAC Master Planned Area Road Transport Infrastructure Network); and (b) the road transport infrastructure network complies with the standards specified in the Planning Scheme Policy for the Maroochydore PAC Structure Plan. Development provides road transport infrastructure which achieves the following:-	
09	Development is carried out in accordance with:- (a) the road transport infrastructure network identified conceptually for the Maroochydore Central Precinct (Master Plan Unit) and identified specifically outside of the Maroochydore Central Precinct (Master Plan Unit) on Map 5.8 (Maroochydore PAC Master Planned Area Road Transport Infrastructure Network); and (b) the road transport infrastructure network complies with the standards specified in the Planning Scheme Policy for the Maroochydore PAC Structure Plan. Development provides road transport infrastructure which achieves the following:- (a) services the development;	
09	Development is carried out in accordance with:- (a) the road transport infrastructure network identified conceptually for the Maroochydore Central Precinct (Master Plan Unit) and identified specifically outside of the Maroochydore Central Precinct (Master Plan Unit) on Map 5.8 (Maroochydore PAC Master Planmed Area Road Transport Infrastructure Network); and (b) the road transport infrastructure network complies with the standards specified in the Planning Scheme Policy for the Maroochydore PAC Structure Plan. Development provides road transport infrastructure which achieves the following:- (a) services the development; (b) integrates with the existing and planned road	
09	Development is carried out in accordance with:- (a) the road transport infrastructure network identified conceptually for the Maroochydore Central Precinct (Master Plan Unit) and identified specifically outside of the Maroochydore Central Precinct (Master Plan Unit) on Map 5.8 (Maroochydore PAC Master Planned Area Road Transport Infrastructure Network); and (b) the road transport infrastructure network complies with the standards specified in the Planning Scheme Policy for the Maroochydore PAC Structure Plan. Development provides road transport infrastructure which achieves the following:- (a) services the development; (b) integrates with the existing and planned road transport infrastructure plan.	
09	Development is carried out in accordance with:- (a) the road transport infrastructure network identified conceptually for the Maroochydore Central Precinct (Master Plan Unit) and identified specifically outside of the Maroochydore Central Precinct (Master Plan Unit) on Map 5.8 (Maroochydore PAC Master Planmed Area Road Transport Infrastructure Network); and (b) the road transport infrastructure network complies with the standards specified in the Planning Scheme Policy for the Maroochydore PAC Structure Plan. Development provides road transport infrastructure which achieves the following:- (a) services the development; (b) integrates with the existing and planned road transport infrastructure entwork complex the development; (b) integrates with the existing and planned road transport infrastructure network complex the development; (b) integrates with the existing and planned road transport infrastructure network, public transport infrastructure network and bicycle	
09	Development is carried out in accordance with:- (a) the road transport infrastructure network identified conceptually for the Maroochydore Central Precinct (Master Plan Unit) and identified specifically outside of the Maroochydore Central Precinct (Master Plan Unit) on Map 5.8 (Maroochydore PAC Master Planmed Area Road Transport Infrastructure Network); and (b) the road transport infrastructure network complies with the standards specified in the Planning Scheme Policy for the Maroochydore PAC Structure Plan. Development provides road transport infrastructure which achieves the following:- (a) services the development; (b) integrates with the existing and planned road transport infrastructure entwork, public transport infrastructure network;	
09	Development is carried out in accordance with:- (a) the road transport infrastructure network identified conceptually for the Maroochydore Central Precinct (Master Plan Unit) and identified specifically outside of the Maroochydore Central Precinct (Master Plan Unit) on Map 5.8 (Maroochydore PAC Master Planned Area Road Transport Infrastructure Network); and (b) the road transport infrastructure network complies with the standards specified in the Planning Scheme Policy for the Maroochydore PAC Structure Plan. Development provides road transport infrastructure which achieves the following:- (a) services the development; (b) integrates with the existing and planned road transport infrastructure network, public transport infrastructure network;	
09	 Development is carried out in accordance with:- (a) the road transport infrastructure network identified conceptually for the Maroochydore Central Precinct (Master Plan Unit) and identified specifically outside of the Maroochydore Central Precinct (Master Plan Unit) on Map 5.8 (Maroochydore PAC Master Planned Area Road Transport Infrastructure Network); and (b) the road transport infrastructure network complies with the standards specified in the <i>Planning Scheme Policy</i> for the <i>Maroochydore PAC Structure Plan</i>. Development provides road transport infrastructure which achieves the following:- (a) services the development; (b) integrates with the existing and planned road transport infrastructure network, public transport infrastructure network, gublic transport infrastructure network; (c) protects and enhances the function of roads in the road hierarchy; 	
09	Development is carried out in accordance with:- (a) the road transport infrastructure network identified conceptually for the Maroochydore Central Precinct (Master Plan Unit) and identified specifically outside of the Maroochydore Central Precinct (Master Plan Unit) on Map 5.8 (Maroochydore PAC Master Planned Area Road Transport Infrastructure Network); and (b) the road transport infrastructure network complies with the standards specified in the Planning Scheme Policy for the Maroochydore PAC Structure Plan. Development provides road transport infrastructure which achieves the following:- (a) services the development; (b) integrates with the existing and planned road transport infrastructure network, public transport infrastructure network; (c) protects and enhances the function of roads in the road hierarchy;	
09	 Development is carried out in accordance with:- (a) the road transport infrastructure network identified conceptually for the Maroochydore Central Precinct (Master Plan Unit) and identified specifically outside of the Maroochydore Central Precinct (Master Plan Unit) on Map 5.8 (Maroochydore PAC Master Planned Area Road Transport Infrastructure Network); and (b) the road transport infrastructure network complies with the standards specified in the <i>Planning Scheme Policy</i> for the Maroochydore PAC Structure Plan. Development provides road transport infrastructure which achieves the following:- (a) services the development; (b) integrates with the existing and planned road transport infrastructure network, public transport infrastructure network; (c) protects and enhances the function of roads in the road hierarchy; (d) provides a highly connected and permeable 	

	Encoiffe Outcomos	Accentable Colutions
	(e) where required, provides dedicated public	Acceptable Solutions
	transport lanes and bus priority at major	
	intersections and is otherwise capable of	
	accommodating prioritised public transport	
	circulation;	
	(f) incorporates landscaping and verge	
	treatments that mitigate the appearance of	
	the road as a dominant urban element in the landscape:	
	(g) is safe, efficient and legible in meeting the	
	requirements of the intended use;	
	(h) where required for evacuation purposes is	
	established above the defined flood event;	
	(i) appropriate access and egress for emergency	
<u></u>	services vehicles.	
011	Development provides a road transport	No acceptable solution is nominated
	infrastructure network which:- (a) is highly permeable;	
	(b) based on a grid or modified grid pattern	
	layout; and	
	(c) ensures the priority of pedestrians, cyclists	
	and public transport users over private	
	vehicles.	
	nsport Infrastructure Network	
012	Development is carried out in accordance with:-	No acceptable solution is nominated
	(a) the public transport infrastructure network identified conceptually for the Maroochydore	
	Central Precinct (Master Plan Unit) and	
	identified specifically outside of the	
	Maroochydore Central Precinct (Master Plan	
	Unit) on Map 5.9 (Maroochydore PAC	
	Master Planned Area Public Transport	
	Infrastructure Network); and	
	(b) the public transport infrastructure network	
	complies with the standards specified in the Planning Scheme Policy for the	
	Maroochydore PAC Structure Plan.	
013	Development ensures that the dedicated transit	No acceptable solution is nominated
	corridor (CAMCOS), transit station and	
	interchange (CAMCOS), interim transit interchange	
	and public transport stops are:	
	(a) designed to ensure priority for pedestrians,	
	cyclists and public transport users over private vehicles;	
	(b) effectively connected with the sub-regional	
	public transport network outside of the Master	
	Planned Area; and	
	(c) designed, constructed and operated to provide	
	users with the following:-	
	(i) efficient connections to key destinations	
	within and outside of the Master	
	Planned Area; (ii) service frequency and reliability;	
	(iii) reduced travel times;	
	(iv) a high quality travel experience.	
014	Development provides public transport	No acceptable solution is nominated.
	infrastructure which achieves the following:-	
	(a) services the development;	
	(b) integrates with the existing and planned public transport infrastructure network;	
	(c) protects and enhances the function of public	
	transport infrastructure;	
	(d) is safe, efficient and legible in meeting the	
	requirements of the intended use.	
	king Facilities Infrastructure Network	
015	Development in the Maroochydore Central Precinct	No acceptable solution is nominated.
	(Master Plan Unit) provides land for public parking	
	facilities in consolidated locations as identified	
	conceptually on Map 5.8 (Maroochydore PAC Master Planned Area Road Transport	
	Master Planned Area Road Transport Infrastructure Network) unless specified in an	
	initiastructure inconstructures specified III all	
	approved master plan.	

	Specific Outcomes	Acceptable Solutions
016	Development provides public parking facilities	<i>No acceptable solution is nominated.</i>
	infrastructure which complies with the <i>Code for</i>	
	Transport, Traffic and Parking.	
	nd Pedestrian Infrastructure Network	
017	Development is carried out in accordance with:-	No acceptable solution is nominated
	(a) the bicycle and pedestrian infrastructure network which is identified conceptually for	
	the Maroochydore Central Precinct (Master	
	Plan Unit) and identified specifically outside	
	of the Maroochydore Central Precinct	
	(Master Plan Unit) on Map 5.10	
	(Maroochydore PAC Master Planned Area Bicycle and Pedestrian	
	Infrastructure Network); and	
	(b) the bicycle and pedestrian infrastructure	
	network complies with the standards	
	specified in the <i>Planning Scheme Policy for</i> the Maroochydore PAC Structure Plan.	
	the Maroochyaore FAC Structure Flan.	
018	Development provides a bicycle and pedestrian	No acceptable solution is nominated
	infrastructure network that ensures the priority of	
	pedestrians, cyclists and public transport users over	
019	private vehicles. Development provides bicycle and pedestrian	No accontable relation is remined at
019	infrastructure which incorporates:-	No acceptable solution is nominated
	(a) adequate facilities at common destinations of	
	cyclists and pedestrians so as to encourage	
	cycleway and pathway use, such as the	
	following:- (i) seats;	
	(ii) standby areas;	
	(iii) secure bicycle parking;	
	(iv) picnic facilities;	
	(v) drinking fountains;(vi) shade;	
	(vi) shade; (vii) lighting;	
	(viii) signage; and	
	(b) additional end of trip facilities such as	
	showers and lockers at key cyclist and	
	pedestrian destinations including commercial buildings.	
O20	Development provides bicycle and pedestrian	No acceptable solution is nominated
	infrastructure which:-	1
	(a) services the development;	
	(b) integrates with the existing and planned	
	bicycle and pedestrian infrastructure network within and external to the Master Planned	
	Area.	
	(c) accesses the existing and planned transport	
	infrastructure network, the urban open space	
	infrastructure network, the community facilities infrastructure network and facilities	
	and services within and external to the Master	
	Planned Area;	
	(d) protects and enhances the function of bicycle	
	and pedestrian infrastructure; and(e) is safe, efficient and legible in meeting the	
	requirements of the intended use.	
021	Development provides pleasant, safe, convenient	No acceptable solution is nominated
	and non-discriminatory access for bicycle and	
Wet	pedestrian infrastructure.	
Water Sup 022	Development is carried out in accordance with the	No acceptable solution is nominated.
044	water supply infrastructure network identified	no acceptable solution is nominalea.
	conceptually on Map 5.11 (Maroochydore PAC	
	Master Planned Area Water Supply	
	Infrastructure Network).	
023	Development provides water supply infrastructure	No acceptable solution is nominated.
	which complies with the requirements for water supply specified in the following:-	
	(a) the standards for the construction of water	
	supply in the applicable local planning	
	· · · · · · ·	

	Specific Outcomes		Acceptable Solutions
	instrument;		
	(b) the specifications of the relevant distributor		
	- retailer.		
024	Development provides water supply infrastructure which:-		No acceptable solution is nominated.
	(a) services the development;		
	(b) integrates with the existing and planned		
	water supply infrastructure network;		
	(c) protects and enhances the function of the		
	water supply infrastructure; and		
	(d) meets the requirements of the intended use.		
025	Development near or over water infrastructure:-	S25.1	Development near or over the water infrastructure
	(a) protects the infrastructure from physical damage; and		complies with <i>Planning Scheme Policy No. 5</i> - <i>Operational Works – Section 3.1.2.2 Clearance from</i>
	(b) allows ongoing necessary access for		Structures.
	maintenance purposes.		
O26	Development minimises demand for reticulated		No acceptable solution is nominated ³⁷
	drinking water by the following:-		
	(a) providing an independent water supply		
	system supplying water for the irrigation of		
	landscape and open space areas by the		
	following:- (i) harvested stormwater;		
	(i) collected rainwater unless otherwise		
	required for non-potable use in a		
	building;		
	(iii) recycled water;		
	(b) providing water for external fire fighting from		
	a water supply appropriately sized, treated and approved by Queensland Fire and Rescue.		
Sewer Infra	astructure Network		
027	Development is carried out in accordance with the		No acceptable solution is nominated
	sewer infrastructure network as identified		· · · ·
	conceptually on Map 5.12 (Maroochydore PAC		
	Master Planned Area Sewage Infrastructure		
0.00	Network).		
028	Development provides sewer infrastructure which complies with the requirements for sewer specified		No acceptable solution is nominated
	in the following:-		
	(a) the standards for the construction of sewer in		
	the applicable local planning instrument;		
	(b) the specifications of the relevant water entity.		
O29	Development provides sewer infrastructure which:-		No acceptable solution is nominated
	 (a) services the development; (b) interaction with the minimum of almost a		
	(b) integrates with the existing and planned sewer infrastructure;		
	(c) protects and enhances the function of sewer		
	infrastructure;		
	(d) meets the requirements of the intended use;		
	and		
	(e) is designed and constructed to protect the		
030	amenity and character of the locality. Development near or over sewer infrastructure:-	S30.1	Development near or over the sewer infrastructure
500	(a) protects the infrastructure from physical	55011	complies with <i>Planning Scheme Policy No. 5</i> -
	damage; and		Operational Works- Section 3.2.3 Design and
	(b) allows ongoing necessary access for		Construction of Reticulated Sewerage.
0.01	maintenance purposes.		
031	Development maximises the opportunities for the		No acceptable solution is nominated
032	use of recycled water. Development minimises stormwater inflow and		No acceptable solution is nominated
054	infiltration to the sewer infrastructure network.		110 acceptable solution is nominated
	auton to ale sewer initiasi detute network.	I	
	r Infrastructure Network		
	r Infrastructure Network Development is carried out in accordance with:-		No acceptable solution is nominated
Stormwater			No acceptable solution is nominated
Stormwater	Development is carried out in accordance with:- (a) the stormwater infrastructure network identified conceptually on Map 5.13		No acceptable solution is nominated
Stormwater	Development is carried out in accordance with:- (a) the stormwater infrastructure network identified conceptually on Map 5.13 (Maroochydore PAC Master Planned Area		No acceptable solution is nominated
Stormwater	Development is carried out in accordance with:- (a) the stormwater infrastructure network identified conceptually on Map 5.13 (Maroochydore PAC Master Planned Area Stormwater Infrastructure Network); and		No acceptable solution is nominated
Stormwater	Development is carried out in accordance with:- (a) the stormwater infrastructure network identified conceptually on Map 5.13 (Maroochydore PAC Master Planned Area		No acceptable solution is nominated

³⁷ The Planning Scheme Policy for the Maroochydore PAC Structure Plan provides further guidance about how this specific outcome can be achieved.

	Specific Outcomes		Acceptable Solutions
	Planning Scheme Policy for the		
	Maroochydore PAC Structure Plan for the		
	following:-		
	(i) rainwater capture and harvesting;		
	(ii) garden and landscape irrigation;(iii) stormwater capture, storage and reuse;		
	(iv) stormwater pollutant management.		
	(iv) stornivater portutant management.		
034	Development provides stormwater infrastructure which:-		No acceptable solution is nominated
	(a) services the development;		
	(b) integrates with the existing and planned		
	stormwater infrastructure network;		
	(c) protects and enhances the function of		
	stormwater infrastructure; and		
035	(d) meets the requirements of the intended use. Development provides stormwater infrastructure for		No acceptable solution is nominated
035	the drainage of the premises prevents the		No acceptable solution is nominated
	following:-		
	(a) the ponding of stormwater on site;		
	(b) a hazard to personal health and safety or		
	property.		
036	Development provides that the natural flow of surface water from the premises or adjoining		No acceptable solution is nominated
	premises is not altered so as to concentrate surface		
	water onto other premises so as to cause a risk to		
	personal health and safety or property.		
037	Development provides for stormwater infrastructure		No acceptable solution is nominated
	that is designed and constructed in accordance with		
	contemporary best practice standards for water sensitive urban design.		
	sensitive urban design.		
	The Planning Scheme Policy for the Maroochydore		
	PAC Structure Plan provides further guidance		
	regarding contemporary best practice standards		
0.20	for water sensitive urban design.		
038	Development provides road transport infrastructure, including footpaths, that accommodate the		No acceptable solution is nominated
	management of stormwater runoff through a		
	combination of water sensitive urban design		
	techniques:-		
	(a) such as the following:-		
	(i) porous pavements;		
	(i) porous pavements;(ii) swales;		
	 (i) porous pavements; (ii) swales; (iii) vegetated buffers; (iv) vegetated infiltration; (v) extended detention areas; and 		
	 (i) porous pavements; (ii) swales; (iii) vegetated buffers; (iv) vegetated infiltration; (v) extended detention areas; and (b) that are integrated with the built form and 		
	 (i) porous pavements; (ii) swales; (iii) vegetated buffers; (iv) vegetated infiltration; (v) extended detention areas; and (b) that are integrated with the built form and streetscapes, and are positioned as close as 		
039	 (i) porous pavements; (ii) swales; (iii) vegetated buffers; (iv) vegetated infiltration; (v) extended detention areas; and (b) that are integrated with the built form and streetscapes, and are positioned as close as practical to the source of the run off. 		No accentable solution is nominated
039	 (i) porous pavements; (ii) swales; (iii) vegetated buffers; (iv) vegetated infiltration; (v) extended detention areas; and (b) that are integrated with the built form and streetscapes, and are positioned as close as practical to the source of the run off. Development provides for the management of 		No acceptable solution is nominated
039	 (i) porous pavements; (ii) swales; (iii) vegetated buffers; (iv) vegetated infiltration; (v) extended detention areas; and (b) that are integrated with the built form and streetscapes, and are positioned as close as practical to the source of the run off. Development provides for the management of stormwater to incorporate appropriate parameters for climate change³⁸ which are consistent with the 		No acceptable solution is nominated
039	 (i) porous pavements; (ii) swales; (iii) vegetated buffers; (iv) vegetated infiltration; (v) extended detention areas; and (b) that are integrated with the built form and streetscapes, and are positioned as close as practical to the source of the run off. Development provides for the management of stormwater to incorporate appropriate parameters for climate change³⁸ which are consistent with the anticipated functional lifespan of the stormwater 		No acceptable solution is nominated
	 (i) porous pavements; (ii) swales; (iii) vegetated buffers; (iv) vegetated infiltration; (v) extended detention areas; and (b) that are integrated with the built form and streetscapes, and are positioned as close as practical to the source of the run off. Development provides for the management of stormwater to incorporate appropriate parameters for climate change³⁸ which are consistent with the anticipated functional lifespan of the stormwater infrastructure. 	540.1	
O39 O40	 (i) porous pavements; (ii) swales; (iii) vegetated buffers; (iv) vegetated infiltration; (v) extended detention areas; and (b) that are integrated with the built form and streetscapes, and are positioned as close as practical to the source of the run off. Development provides for the management of stormwater to incorporate appropriate parameters for climate change³⁸ which are consistent with the anticipated functional lifespan of the stormwater infrastructure. Development maximises stormwater treatment by 	S40.1	Development provides for all impervious surfaces not to
	 (i) porous pavements; (ii) swales; (iii) vegetated buffers; (iv) vegetated infiltration; (v) extended detention areas; and (b) that are integrated with the built form and streetscapes, and are positioned as close as practical to the source of the run off. Development provides for the management of stormwater to incorporate appropriate parameters for climate change³⁸ which are consistent with the anticipated functional lifespan of the stormwater treatment by the following:- 	S40.1	Development provides for all impervious surfaces not to be connected to the stormwater infrastructure network
	 (i) porous pavements; (ii) swales; (iii) vegetated buffers; (iv) vegetated infiltration; (v) extended detention areas; and (b) that are integrated with the built form and streetscapes, and are positioned as close as practical to the source of the run off. Development provides for the management of stormwater to incorporate appropriate parameters for climate change³⁸ which are consistent with the anticipated functional lifespan of the stormwater infrastructure. Development maximises stormwater treatment by 	S40.1	Development provides for all impervious surfaces not to
	 (i) porous pavements; (ii) swales; (iii) vegetated buffers; (iv) vegetated infiltration; (v) extended detention areas; and (b) that are integrated with the built form and streetscapes, and are positioned as close as practical to the source of the run off. Development provides for the management of stormwater to incorporate appropriate parameters for climate change³⁸ which are consistent with the anticipated functional lifespan of the stormwater infrastructure. Development maximises stormwater treatment by the following:- (a) limiting the extent of impervious surfaces; (b) using porous paving in low traffic areas; (c) draining hard surfaces towards permeable 	S40.1	Development provides for all impervious surfaces not to be connected to the stormwater infrastructure network or receiving waters by directing flow through appropriately sized and positioned vegetated swales and bio-retention areas incorporated into streetscapes, public
040	 (i) porous pavements; (ii) swales; (iii) vegetated buffers; (iv) vegetated infiltration; (v) extended detention areas; and (b) that are integrated with the built form and streetscapes, and are positioned as close as practical to the source of the run off. Development provides for the management of stormwater to incorporate appropriate parameters for climate change³⁸ which are consistent with the anticipated functional lifespan of the stormwater infrastructure. Development maximises stormwater treatment by the following:- (a) limiting the extent of impervious surfaces; (b) using porous paving in low traffic areas; (c) draining hard surfaces towards permeable surfaces including turf and garden beds. 	S40.1	Development provides for all impervious surfaces not to be connected to the stormwater infrastructure network or receiving waters by directing flow through appropriately sized and positioned vegetated swales and bio-retention areas incorporated into streetscapes, public spaces and landscaping.
	 (i) porous pavements; (ii) swales; (iii) vegetated buffers; (iv) vegetated infiltration; (v) extended detention areas; and (b) that are integrated with the built form and streetscapes, and are positioned as close as practical to the source of the run off. Development provides for the management of stormwater to incorporate appropriate parameters for climate change³⁸ which are consistent with the anticipated functional lifespan of the stormwater infrastructure. Development maximises stormwater treatment by the following:- (a) limiting the extent of impervious surfaces; (b) using porous paving in low traffic areas; (c) draining hard surfaces towards permeable surfaces including turf and garden beds. 	S40.1	Development provides for all impervious surfaces not to be connected to the stormwater infrastructure network or receiving waters by directing flow through appropriately sized and positioned vegetated swales and bio-retention areas incorporated into streetscapes, public
040	 (i) porous pavements; (ii) swales; (iii) vegetated buffers; (iv) vegetated infiltration; (v) extended detention areas; and (b) that are integrated with the built form and streetscapes, and are positioned as close as practical to the source of the run off. Development provides for the management of stormwater to incorporate appropriate parameters for climate change³⁸ which are consistent with the anticipated functional lifespan of the stormwater infrastructure. Development maximises stormwater treatment by the following:- (a) limiting the extent of impervious surfaces; (b) using porous paving in low traffic areas; (c) draining hard surfaces towards permeable surfaces including turf and garden beds. Development is designed to capture, store and reuse on site surface stormwater such that:- 	S40.1	Development provides for all impervious surfaces not to be connected to the stormwater infrastructure network or receiving waters by directing flow through appropriately sized and positioned vegetated swales and bio-retention areas incorporated into streetscapes, public spaces and landscaping.
040	 (i) porous pavements; (ii) swales; (iii) vegetated buffers; (iv) vegetated infiltration; (v) extended detention areas; and (b) that are integrated with the built form and streetscapes, and are positioned as close as practical to the source of the run off. Development provides for the management of stormwater to incorporate appropriate parameters for climate change³⁸ which are consistent with the anticipated functional lifespan of the stormwater infrastructure. Development maximises stormwater treatment by the following:- (a) limiting the extent of impervious surfaces; (b) using porous paving in low traffic areas; (c) draining hard surfaces towards permeable surface stormwater such that:- (a) site surface stormwater such that:- (a) site surface stormwater such that:- 	S40.1	Development provides for all impervious surfaces not to be connected to the stormwater infrastructure network or receiving waters by directing flow through appropriately sized and positioned vegetated swales and bio-retention areas incorporated into streetscapes, public spaces and landscaping.
040	 (i) porous pavements; (ii) swales; (iii) vegetated buffers; (iv) vegetated infiltration; (v) extended detention areas; and (b) that are integrated with the built form and streetscapes, and are positioned as close as practical to the source of the run off. Development provides for the management of stormwater to incorporate appropriate parameters for climate change³⁸ which are consistent with the anticipated functional lifespan of the stormwater infrastructure. Development maximises stormwater treatment by the following:- (a) limiting the extent of impervious surfaces; (b) using porous paving in low traffic areas; (c) draining hard surfaces towards permeable surfaces including turf and garden beds. Development is designed to capture, store and reuse on site surface stormwater such that:- 	S40.1	Development provides for all impervious surfaces not to be connected to the stormwater infrastructure network or receiving waters by directing flow through appropriately sized and positioned vegetated swales and bio-retention areas incorporated into streetscapes, public spaces and landscaping.
040	 (i) porous pavements; (ii) swales; (iii) vegetated buffers; (iv) vegetated infiltration; (v) extended detention areas; and (b) that are integrated with the built form and streetscapes, and are positioned as close as practical to the source of the run off. Development provides for the management of stormwater to incorporate appropriate parameters for climate change³⁸ which are consistent with the anticipated functional lifespan of the stormwater infrastructure. Development maximises stormwater treatment by the following:- (a) limiting the extent of impervious surfaces; (b) using porous paving in low traffic areas; (c) draining hard surfaces towards permeable surfaces including turf and garden beds. Development is designed to capture, store and reuse on site surface stormwater such that:- (a) site surface stormwater drainage is directed to a stormwater storage which:- (i) is provided on the site; (ii) is separate from rainwater storages; 	S40.1	Development provides for all impervious surfaces not to be connected to the stormwater infrastructure network or receiving waters by directing flow through appropriately sized and positioned vegetated swales and bio-retention areas incorporated into streetscapes, public spaces and landscaping.
040	 (i) porous pavements; (ii) swales; (iii) vegetated buffers; (iv) vegetated infiltration; (v) extended detention areas; and (b) that are integrated with the built form and streetscapes, and are positioned as close as practical to the source of the run off. Development provides for the management of stormwater to incorporate appropriate parameters for climate change³⁸ which are consistent with the anticipated functional lifespan of the stormwater infrastructure. Development maximises stormwater treatment by the following:- (a) limiting the extent of impervious surfaces; (b) using porous paving in low traffic areas; (c) draining hard surfaces towards permeable surface stormwater such that:- (a) site surface stormwater such that:- (a) site surface stormwater drainage is directed to a stormwater storage which:- (i) is provided on the site; 	S40.1	Development provides for all impervious surfaces not to be connected to the stormwater infrastructure network or receiving waters by directing flow through appropriately sized and positioned vegetated swales and bio-retention areas incorporated into streetscapes, public spaces and landscaping.

³⁸ The *Planning Scheme Policy for the Maroochydore PAC Structure Pla*n provides guidance on provision that should be made in drainage design for the consequences of climate change.

		Specific Outcomes	Acceptable Solutions
		(iv) is appropriately treated to remove pollutants in accordance with the	
		intended use of the stormwater; and	
		(v) is integrated into the design of building	
		or site landscaping;	
	(b)	collected stormwater is pumped throughout	
		the site for garden and landscape irrigation	
		only;	
	(c)	the stormwater storage is sized to sustain the	
		irrigation of landscape and open space areas without connection to the reticulated water	
		supply system;	
	(d)	the stormwater supply is appropriately treated	
		to remove pollutants in accordance with the	
		intended use of the stormwater; and	
	(e)	the stormwater harvesting meets on-site 'fit	
		for purpose' usage with an overall 80%	
		annual reliability.	
042	Day	alopmont provides buildings that are designed	No acceptable solution is nominated.
042		elopment provides buildings that are designed apture, store and reuse rainwater such that:	No acceptable solution is nominated.
	(a)	all building roof drainage is directed to	
	(u)	rainwater storage which:	
		(i) is provided on the site;	
		(ii) is screened to exclude leaf litter and	
		insects;	
		(iii) includes a first flush device;	
		(iv) is appropriately treated to remove	
		pollutants in accordance with the intended use of the water; and	
		(v) is integrated into the design of building	
		or site landscaping;	
	(b)	collected water is pumped throughout the	
		building for use in toilet flushing and cold	
		water laundry with 85% source reliability; and	
	(c)	rainwater storages are connected to the	
		reticulated water supply system for top up	
Urban Ona	n Sna	when available supply is equal to 10%.	
010an Oper 043	<u> </u>	elopment is carried out in accordance with:-	No acceptable solution is nominated
010	(a)		The acceptance solution is nonintalea
		which is identified conceptually for the	
		Maroochydore Central Precinct (Master Plan	
		Unit) and identified specifically outside of the	
		Maroochydore Central Precinct (Master Plan	
		Unit) on Map 5.14 (Maroochydore PAC	
		Master Planned Area Urban Open Space Infrastructure Network); and	
	(b)	the urban open space infrastructure network	
	(-)	complies with the standards specified in the	
		Planning Scheme Policy for the	
		Maroochydore PAC Structure Plan for:	
		(i) urban open space infrastructure	
		generally; (ii) the design and development of the Civic	
		(ii) the design and development of the Civic Plaza:	
		(iii) the design and development of the	
		Transit Plaza,	
		(iv) the design and development of the	
		Public Amphitheatre;	
		(v) the design and development of the	
	1	District Recreational Park;	
		(vi) the design and development of the	
		Local Recreational Park;	
044	Dev	Local Recreational Park; (vii) the design and development of the	No acceptable solution is nominated
044		Local Recreational Park; (vii) the design and development of the Cornmeal Creek Plaza.	No acceptable solution is nominated
044	infra (a)	Local Recreational Park; (vii) the design and development of the Cornmeal Creek Plaza. elopment provides urban open space istructure which:- services the development;	No acceptable solution is nominated
044	infra (a)	Local Recreational Park; (vii) the design and development of the Cornmeal Creek Plaza. elopment provides urban open space astructure which:- services the development; integrates with the existing and planned urban	No acceptable solution is nominated
044	infra (a)	Local Recreational Park; (vii) the design and development of the Cornmeal Creek Plaza. elopment provides urban open space istructure which:- services the development;	No acceptable solution is nominated

	Specific Outcomes	Acceptable Solutions
	open space infrastructure network; and	
	(d) is safe, efficient and legible in meeting the	
	requirements of the intended use.	
045	Development provides for the urban open space	No acceptable solution is nominated
	infrastructure network to be provided as an	
	interconnected system that radiates from the	
	Parkland Sub-precinct of the Maroochydore Central	
	Precinct (Master Plan Unit) and provides linkages	
	in and external to Maroochydore Principal Activity	
	Centre.	
O46	Development provides for the urban open space	No acceptable solution is nominated
	infrastructure network to accommodate a wide	
	range of formal and informal active and passive	
	recreation activities in conjunction with formal	
	gardens, community gardens and natural	
	vegetation.	
O47	Development provides an urban open space	No acceptable solution is nominated
	infrastructure network that ensures priority of	
	pedestrians, cyclists and public transport users over	
	private motor vehicles.	
O48	Development provides in the urban open space for	No acceptable solution is nominated
	a continuous, safe and convenient bicycle and	
	pedestrian infrastructure network on Map 5.10	
	(Maroochydore PAC Master Planned Area	
	Bicycle and Pedestrian Infrastructure Network)	
	which is:	
	(a) identified conceptually for the Maroochydore	
	Central Precinct (Master Plan Unit); and	
	(b) identified specifically outside of the	
	Maroochydore Central Precinct (Master Plan	
	Unit).	
049	Development provides for the urban open space	No acceptable solution is nominated
	infrastructure network to accommodate	-
	environmental and flood mitigation functions with	
	appropriate consideration for the impacts of climate	
	change ³⁹ .	
050	Development which provides infrastructure in the	No acceptable solution is nominated
	urban open space infrastructure network is to	-
	ensure that it is located and designed to be resilient	
	to the likely frequency of inundation taking account	
	of the impacts of climate change.	
051	Development creates an appropriate interface with	No acceptable solution is nominated
	the urban open space infrastructure network by	
	providing for the transitioning of building height,	
	casual surveillance and accessibility to bicycle and	
	pedestrian infrastructure networks.	
052	Development provides for safe and non-	No acceptable solution is nominated
	discriminatory access to urban open space.	
Communit	y Facilities Infrastructure Network	
053	Development is carried out in accordance with:-	No acceptable solution is nominated
	(a) the community facilities infrastructure	
	network which is identified conceptually for	
	the Maroochydore Central Precinct (Master	
	Plan Unit) and identified specifically outside	
	of the Maroochydore Central Precinct	
	(Master Plan Unit) on Map 5.15	
	(Maroochydore PAC Master Planned	
	Area Community Facilities Infrastructure	
	Network); and	
	(b) the community facilities infrastructure	
	network complies with the standards	
	specified in the Planning Scheme Policy for	
	the Maroochydore PAC Structure Plan.	
054	Development provides for community facilities	No acceptable solution is nominated
	infrastructure which:-	
	(a) services the development;	
	(a) services the development;(b) is co-located with other community facilities	

³⁹ The *Planning Scheme Policy for the Maroochydore PAC Structure Plan* provides guidance on provision to be made in drainage design for the consequences of climate change. Applicants should also have regard to the *Code for Waterways and Wetlands* and the *Code for Integrated Water Management* in *Maroochy Plan 2000*

experience experience (c) is high quality in design and contributes to the creation of a sense of place and community identity: (c) is multifunctional where appropriate; (f) protects and enhances the function of community facilities infrastructure; and (g) is safe, efficient and legible in meeting the requirements of the intended use. OS5 Development provides non-discriminatory access to the community facilities infrastructure network that ensures priority of pedestrians, cyclists and public transport users over private vehicles. OS7 Development is carried out in accordance with the electricity infrastructure Network. OS8 Electricity infrastructure Network. OS8 Electricity infrastructure Network. Os8 Electricity infrastructure Network. (d) ensures that substanton buildings (excluding lightning rods and power poles) are below the level of the probleminant tee cancepy on the substanton buildings (excluding lightning rods and power poles) are below the level of the probleminant tee cancepy on the level of the probleminant tee cancepy or the landscape: (d) is tandaped in with the cloculty: (d) (d) is tandaped in with the cloculty: (d) (e) is cancallaged through the use of colours and material which buildings or other equipment are condoced with the cloculty: (d) is ta		Specific Outcomes		Acceptable Solutions
(c) incorporates principles of universal design: (d) is high quality in design and community identity: (e) is multifunctional where appropriate: (f) protects and enhances the function of community facilities infrastructure; and (f) is safe, efficient and legible in function of community facilities infrastructure network. No acceptable solution is nominated. OS5 Development provides a community facilities infrastructure network. No acceptable solution is nominated. OS6 Development provides a community facilities infrastructure network. No acceptable solution is nominated. OS6 Development provides a community facilities infrastructure network. No acceptable solution is nominated. OS6 Development provides a community facilities infrastructure Network. No acceptable solution is nominated. OS7 Development provides a community facilities infrastructure Network. No acceptable solution is nominated. OS8 Electricity infrastructure Network. No acceptable solution is nominated. OS8 Electricity infrastructure development: No acceptable solution is nominated. (e) is cannot have an adverse import on the amenity of the locality; No acceptable solution is nominated. No acceptable solution is nominated. (f) is instand the origin and prove proles) are below the level of the producting therework. No acceptable solution is nominated.				Acceptable solutions
ereation of a sense of place and community identity: (e) is multifunctional where appropriate; (f) (f) protects and enhances the function of community facilities infrastructure; and (g) (25) Development provides a community facilities infrastructure network that ensures protify of pedestrians, cyclists and public transport users over private vehicles. No acceptable solution is nominated. 056 Development provides a community facilities infrastructure network that ensures protify of pedestrians, cyclists and public transport users over private vehicles. No acceptable solution is nominated 057 Development is carried out in accordance with the development is an object of the specified on Map 5.16 (Maroochydore PAC Master Planned Area Electricity infrastructure development: (i) is visaally dominant or intrusive; (c) does not have an adverse impact on the amenity of the locality; (d) ensures that substation buildings (excluding lighting rods and power pols) are below the level of surrounding buildings and structures; and (e) is is caraooffaged through the use of colours and materials which bied nino the landscape; (f) is treated to chings and structures; and (g) is indexspect and (h) bi to the degree practicable, buildings and other structures bland in with the calculity; and (c) landscaping is provide a single of on the acceptable solution is nominated. 059 Electricity infrastructure solutions infrastructure enclosed within buildings or othered are inclosed within buildings o				
identify: is multifunctional where appropriate: (i) is multifunctional where appropriate: (ii) is act, efficient and legible in meeting the requirements of the intended use. OS5 Development provides non-discriminatory access to the community facilities infrastructure network that casures prototy of predistrians, cyclists and public transport users over private valuels. No acceptable solution is nominated OS6 Development provides a community facilities infrastructure network as specified on Map 516 (Maroochydore PAC Master Planned Area Electricity Infrastructure development: No acceptable solution is nominated OS7 Development is carried out in accordance with the electricity infrastructure development: No acceptable solution is nominated (a) is of a high quality design and construction; No acceptable solution is nominated. (b) is visually dominant or intrusive: (c) does not have an advence impact on the amenity of the locality; (d) ensures that substation buildings of colours and materials which blend into the landscape; No acceptable solution is nominated. 059 Electricity infrastructure Selectricity and pover poles) are below the level of stronoding publicity and structures and No acceptable solution is nominated. 059 Electricity infrastructure substation are designed so that: No acceptable solution is nominated. 051 treado on imme equipment are enclosed within bu				
(c) is multifunctional where appropriate: (n) protects and explose the function of community facilities infrastructure; and (g) is safe, efficient and legible in meeting the requirements of the intended use. No acceptable solution is nominated. 055 Development provides an o-discriminatory access to provide a community facilities infrastructure network. No acceptable solution is nominated. 056 Development provides a community facilities infrastructure network. No acceptable solution is nominated 057 elseviews and public transport users over privae vehicles. No acceptable solution is nominated Elseview (fintermix true networks as specified on Map 516 (Marcochydore PAC Master Planned Arce Elseview) (finterstructure Retwork). No acceptable solution is nominated 057 elseviews (finterstructure Strwork). No acceptable solution is nominated 058 (a) is of a high quality design and construction; No acceptable solution is nominated. 058 (b) is visually dimigra and structures; and No acceptable solution is nominated. 059 Elsecticity infrastructure substation sure designed so that: No acceptable solution is nominated. (c) is cancollaged through the use of colours and materials which blend into the landscape; No acceptable solution is nominated. 059 Elsecticity infrastructure substations are designed so that: No acceptable solution is nominated. <t< th=""><th></th><th>· · ·</th><th></th><th></th></t<>		· · ·		
(f) protects and enhances the function of community facilities infrastructure; and (g) is stde, efficient and legible in meeting the requirements of the intended use. No acceptable solution is nominated. 055 Development provides a community facilities infrastructure network. No acceptable solution is nominated. 056 Development provides a community facilities infrastructure network as specified on private whicks. No acceptable solution is nominated. 057 Development is consistent with the accordance with the other they infrastructure devolption of the solution is nominated infrastructure devolption of the solution is nominated. No acceptable solution is nominated. 058 Electricity infrastructure devolption of the solution is nominated. No acceptable solution is nominated. 058 Is of a high quality design and construction; No acceptable solution is nominated. 058 Electricity infrastructure devolption: No acceptable solution is nominated. 059 is of a high quality design and construction; No acceptable solution is nominated. 051 is scannolfaged through the use of colours and materials which blend into the landscape; No acceptable solution is nominated. 051 is databaseque; and other equipment are conclosed within buildings or other structures; No acceptable solution is nominated. 052 Electricity infrastructure southy contine structure;				
community facilities infrastructure; and No acceptable solution is nominated. 055 Development provides on-discriminatory access to No acceptable solution is nominated. 056 Development provides a community facilities infrastructure network. No acceptable solution is nominated. 056 Development provides a community facilities infrastructure network that ensures priority of pedestrians, cyclists and public transport users over private vehicles. No acceptable solution is nominated 057 Development is carried out in accordance with the electricity infrastructure development: No acceptable solution is nominated 058 Electricity infrastructure development: No acceptable solution is nominated. (6) is sinally integrated with the surrounding area so as not to be visually dominant or intrusive; No acceptable solution is nominated. (7) is is and spliting rods and power poles) are below the level of the preciment or substation buildings (excluding lighting rods and power poles) are below the level of surrounding buildings and structures; and No acceptable solution is nominated. (8) is canceld to communic the anochy or the level of the preciment or subspeciment in which it is located. No acceptable solution is nominated. (9) is transformers and other equipment are enclosed within buildings or other structures. No acceptable solution is nominated. (6) is and-acpeci, and<				
(g) is stafe, efficient and legible in meeting the requirements of the intended use. No acceptable solution is nominated. 055 Development provides non-discriminatory access to possible infrastructure network. No acceptable solution is nominated. 056 Development provides a community facilities infrastructure network and ensures priority of possible solution is nominated. No acceptable solution is nominated. 057 Development is carried out in accordance with the electricity infrastructure Atwork. No acceptable solution is nominated. 058 Electricity infrastructure Atworks. No acceptable solution is nominated. 058 Electricity infrastructure Atworks. No acceptable solution is nominated. 058 Electricity infrastructure Atworks. No acceptable solution is nominated. 058 Electricity infrastructure Atworks. No acceptable solution is nominated. 059 Electricity infrastructure Atworks. No acceptable solution is nominated. (a) is of a hipd quality design and construction; (b) is strated to eliminate glare and reflectivity; No acceptable solution is nominated. (b) is is induction is and prover poise; and how proves is an oto be the precinent on sub-precinent in which hel andscape; No acceptable solution is nominated. (c) is traasformers and other equipment are enclosed within buildings or other structures; No acceptable s				
Optimization Image: Control of the intended use. No acceptable solution is nominated. 055 Development provides non-discriminatory access to the communications in a main intended use. No acceptable solution is nominated. 056 Development provides non-discriminatory access to the control of the intervence information in nominated. 057 Development is carried out in accordance with the cleatricity infrastructure development: No acceptable solution is nominated. 058 Electricity infrastructure development: No acceptable solution is nominated. 058 Electricity infrastructure development: No acceptable solution is nominated. 059 Electricity infrastructure development: No acceptable solution is nominated. (6) is sixually integrated with the surrounding rate as as not to be visually dominant or intrusive: No acceptable solution is nominated. (7) is treated to eliminate glare and reflectivity: (8) is and power poles) are below the level of the precinet or sub-precinet in which it is located. No acceptable solution is nominated. (9) Electricity infrastructure substation subfigs on other structures: No acceptable solution is nominated. (1) to the degree practicable, bublidings on other structur		*		
the community facilities infrastructure network. No acceptable solution is nominated 056 Development private vehicles. No acceptable solution is nominated Electricity infrastructure Network No acceptable solution is nominated 057 Development is carried out in accordance with the electricity infrastructure Network. No acceptable solution is nominated 058 Electricity infrastructure Network. No acceptable solution is nominated 058 Electricity infrastructure development: No acceptable solution is nominated. (a) is of a high quality design and construction: No acceptable solution is nominated. (b) is visually integrated with the surrounding area so as no to be visually dominant or intrusive: No acceptable solution is nominated. (c) is canoulfaged through the use of colours and materials which bield into the landscape; No acceptable solution is nominated. (d) is annot lineat gatar and reflectivity; No is is nominated. (d) to the degree practicable, buildings and other support are enclosed within buildings or other structures; both the: No acceptable solution is nominated. (e) is cancellaged through the use of colours and materials which bield along the locality; and No acceptable solution is nominated. (f) to the degree practicable, buil				
056 Development infrastructure network that ensures priority of provancevenicies. No acceptable solution is nominated Electricity infrastructure Network No acceptable solution is nominated No acceptable solution is nominated 057 Electricity infrastructure Network No acceptable solution is nominated 058 Electricity infrastructure Network) No acceptable solution is nominated 058 Electricity infrastructure Network) No acceptable solution is nominated 059 Is of a high quality design and construction; (b) is visually integrated with the surrounding area so as not to be visually dominant or intravive; (c) (c) does not have an adverse impact on the amenity of the locality; (d) censures that substation buildings (excluding lightning rods and power poles) are below the level of the predominant tree canopy or the level of surrounding buildings and structures; and No acceptable solution is nominated. 059 Electricity infrastructure substations are designed so that: (a) transformers and other equipment are enclosed within buildings or other structures; (b) to the degree practicable, buildings and other structures blocated. No acceptable solution is nominated. 050 Development is carried out in accordance with:- (a) tandscraping alrowing or some breaks in the landscaping alrowing or some breaks in the facility, whilst allowing for some breaks in the landscaping alrowing over flamad Arca relecommunications infrastructure network; and No acceptable solution is nominated. <	055	Development provides non-discriminatory access to		No acceptable solution is nominated.
Infrastructure network that ensures priority of private vehicles. Image: Constructure intervent in the intervent int		the community facilities infrastructure network.		
pedestrians, cyclists and public transport users over private vehicles. No Electricity Infrastructure Network Secondance with the electority infrastructure network as specified on Map 5.16 (Maroochydore PAC Master Planned Area Electricity Infrastructure development: (a) is of a high quality design and construction: (b) is visually integrated with the surrounding area so can to the visually dominant or intrusive; (c) does not have an adverse impact on the amenity of the locality; (d) ensures that substation buildings (excluding lightning rods and power poles) are below the level of surrounding the use of colours and materials which blend into the landscape; (f) is treated to eliminate glare and reflectivity; (g) is landscaped; and (h) is othartise consistent with the amenenity and character of the precinct or sub-precinct in which it is located. No acceptable solution is nominated. 059 Electricity infrastructure substations are designed so that: (a) transformers and other equipment are enclosed within buildings or other structures is functionable in with the locality; and (c) landscaping is provided along the locality; (d) is landscaping is provided along the locality; (e) is landscaping allowing or some breaks in the landscaping allowing or some breaks in the landscaping allowing or some breaks in the landscaping allowing in somo breaks in the landscaping allowing infrastructure network identified conceptually on Map 5.17 (Maroochydore PAC Master Planned Arce Telecommunications Infrastructure network complex with the standands specified in the Planoing Scheur Plance Arce Telecommunications Infrastructure network complex with the standands specified in the Planoing Scheur Plance Arce Telecommunications Infrastructure network complex with the standands specified in the Planoing Scheur Planned Arce Telecommunications Infrastructure network complex with t	056			No acceptable solution is nominated
private vehicles. Image: Control of the solution of the solution of the solution is nominated. 057 Development is carried out in accordance with the electricity infrastructure network CM sates Planned Area Electricity infrastructure Network). No acceptable solution is nominated. 058 Electricity infrastructure development:				
Electricity Infrastructure Network No acceptable solution is nominated 057 Development is carried out in accordance with the electricity infrastructure network as specified on Map 5.16 (Maroochydore PAC Master Planned Area Electricity infrastructure development:				
057 Development is carried out in accordance with the electricity infrastructure network as specified on Map 5.16 (Maroochydore PAC Master Planned Area Electricity infrastructure Network). No acceptable solution is nominated 058 Electricity infrastructure Network). No acceptable solution is nominated. 058 Electricity infrastructure development:	Electricity 1			
electricity infrastructure network as specified on Mrp 5.16 (Marcochydore PAC Master Planned Area Electricity Infrastructure development:				No acceptable solution is nominated
Map 5.16 (Maroochydore PAC Master Planned Area Electricity Infrastructure Network). No acceptable solution is nominated. 058 Electricity infrastructure development: 	057			No acceptable solution is nominated
058 Electricity infrastructure development: (a) is of a high quality design and construction; (b) is visually integrated with the surrounding area so as not to be visually dominant or intrusive; (c) does not have an adverse impact on the amenity of the locality; (d) ensures that substation buildings (excluding lightning rods and power poles) are below the level of the predominant tree canopy or the level of surrounding buildings and structures; and (e) is camouflaged through the use of colours and materials which blend into the landscape; (f) is induced; (g) is landscaped; and (h) is otherwise consistent with the amenity and character of the preciont or sub-precinct in which it is located. 059 Electricity infrastructure substations are designed so that:				
(a) is of a high quality design and construction: (b) is visually integrated with the surrounding area as oa so not to be visually dominant or intrusive; (c) does not have an adverse impact on the amenity of the locality; (d) ensures that substation buildings (excluding lightning rods and power poles) are below the level of surrounding buildings and structures; and (e) is camouflaged through the use of colours and materials which blend into the landscape; (f) is roteent of chimate glare and reflectivity; (g) is is noted to climinate glare and reflectivity; (g) is is dualty is consistent with the amenity and character of the precinct or sub-precinct in which it is located. 059 Electricity infrastructure substations are designed so that: (a) transformers and other equipment are enclosed within buildings or other structures; (b) to the degree practicable, buildings and other structures blend in with the locality; and (c) landscaping is provided along the lot boundaries to provide a visual screen for the facility, whilst allowing for some breaks in the landscaping allowing overhead and underground power line access to the substation. No acceptable solution is nominated. No acceptable solution is nominated. Of Development is carried out in accordance with:- (a) the telecommunications infrastructure relations. Infrastructure relations in frastructure relations. Infrastructure network (detified conceptually on Map 5.17		Area Electricity Infrastructure Network).		
(b) is visually integrated with the surrounding area so as not to be visually dominant or intrusive; (c) does not have an adverse impact on the amenity of the locality; (c) ensures that substation buildings (excluding lightning rods and power poles) are below the level of the predominant tree canopy or the level of surrounding buildings and structures; and (e) is camouflaged through the use of colours and materials which blend into the landscape; (f) is transcaped; and (h) is otherwise consistent with the amenity and character of the precinct or sub-precinct in which it is located. 059 Electricity infrastructure substations are designed so that:- (a) transformers and other equipment are enclosed within buildings or other structures; No acceptable solution is nominated. 051 Electricity infrastructure substations are designed subtation. No acceptable solution is nominated. 050 Indexcaping allowing overhead and underground power line access to the substation. No acceptable solution is nominated. 060 Development is carried out in accordance with:- (a) the telecommunications infrastructure network identified conceptually on Map 5.17 (Maroochydore PAC Master Planned Area Telecommunications infrastructure Network); and No acceptable solution is nominated. 061 Development provides for the following soft in the Planning Scheme Policy for the Maroochydore PAC Structure Plan. Soft 1	058			No acceptable solution is nominated.
of a so notio be "issually dominant or intrus": (c) does not have an adverse impact on the amenity of the locality: (d) ensures that substation buildings (excluding lighting rods and power poles) are below the level of the predominant tree canopy or the level of the predominant tree canopy or the level of surrounding buildings and structures; and (e) is camouflaged through the use of colours and materials which blend into the landscape; (f) is treated to eliminate glare and reflectivity; (g) is is treated to eliminate glare and reflectivity; (g) is landscaped; and No acceptable solution is nominated. 059 Electricity infrastructure substations are designed so that:- No acceptable solution is nominated. (a) transformers and other equipment are enclosed within buildings or other structures; No is otherware. (b) to the degree practicable, buildings and other structures; No is otherware. (c) landscaping is provided along the lot boundaries to provide a visual screen for the facility, whilst allowing for some breaks in the landscaping allowing overhead and underground power line access to the substation. No acceptable solution is nominated. No acceptable solution is nominated. (a) the telecommunications infrastructure network identified conceptually on Map 5.17 No acceptable solution is nominated. (b) the telecommunications infrastructure network); and (b) the telecommunications infrastructure network is specified in the Planning Scheme Policy for the Marcochydore PAC Structure P				
(c) does not have an adverse impact on the amenity of the locality; (d) ensures that substation buildings (excluding lightning rods and power poles) are below the level of surrounding buildings and structures; and (e) is camouflaged through the use of colours and materials which blend into the landscape; (f) is treated to eliminate glare and reflectivity; (g) is landscaped; and (h) is otherwise consistent with the amenity and character of the precinct or sub-precinct in which it is located. 059 Electricity infrastructure substations are designed so that:- (a) transformers and other equipment are enclosed within buildings or other structures; (b) to the degree practicable, buildings and other structures; (c) landscaping is provide a long the lot boundaries to provide a visual screen for the facility, whilst allowing for some breaks in the landscaping allowing overhead and underground power line access to the substation. 7060 Development is carried out in accordance with:- (a) the telecommunications infrastructure network identified conceptually on Map 5.17 (Maroochydore PAC Master Planned Area Telecommunications infrastructure network identified complus in firstructure network; and 061 Development provides for the following				
amenity of the locality; (d) ensures that substation buildings (excluding lighting rods and power poles) are below the level of the predominant tree canopy or the level of surrounding buildings and structures; and (e) is camouflaged through the use of colours and materials which blend into the landscape; (f) is streade to eliminate glare and reflectivity; (g) is is indacaped; and (h) is otherwise consistent with the amenity and character of the precinct or sub-precinct in which it is located. 059 Electricity infrastructure substations are designed so that:- (a) transformers and other equipment are enclosed within buildings or other structures; (b) to the degree practicable, buildings and other structures; (b) to the degree practicable, buildings and other structures; (c) landscaping is provided along the lot boundaries to provide a visual screen for the facility, whilst allowing for some breaks in the landscaping allowing overhead and underground power line access to the substation. No acceptable solution is nominated. 060 Development is carried out in accordance with:- (a) the telecommunications infrastructure network identified conceptually on Map 5.17 (Maroochydore PAC Master Planned Area Telecommunications Infrastructure Network:); and (b) the telecommunications infrastructure network identified conceptually for the Maroochydore PAC Structure Plan. No acceptable solution is nominated. 061 Development provides for the following S61.1 Development provides an undergrou				
(d) ensures that substation buildings (excluding lightning rods and power poles) are below the level of surrounding buildings and structures; and (e) is camouflaged through the use of colours and materials which blend into the landscape; (f) is created to eliminate glare and reflectivity; (g) is standscaped; and (h) is otherwise consistent with the amenity and character of the precinic ro sub-precint in which it is located. No acceptable solution is nominated. 059 Electricity infrastructure substations are designed so that:- (a) transformers and other equipment are enclosed within buildings or other structures; (b) to the degree practicable, buildings and other structures; (b) to the degree practicable, buildings and other structures blend in with the locality; and (c) landscaping is provided along the lot boundaries to provide a visual screen for the facility, whilst allowing for some breaks in the landscaping allowing over head and underground power line access to the substation. No acceptable solution is nominated. 060 Development is carried out in accordance with:- (a) the telecommunications infrastructure network identified conceptually on Map 5.17		1		
Bightning rods and power poles) are below the level of the predominant tree canopy or the level of the predominant tree canopy or the level of surrounding buildings and structures; and (e) is camouflaged through the use of colours and materials which blend into the landscape; (f) is treated to eliminate glare and reflectivity; (g) is landscaped; and (h) is otherwise consistent with the amenity and character of the precinct or sub-precinct in which it is located. 059 Electricity infrastructure substations are designed so that: (a) transformers and other equipment are enclosed within buildings or other structures; (b) to the degree practicable, buildings and other structures; (c) landscaping is provided along the lot boundaries to provide a visual screen for the facility, whilst allowing for some breaks in the landscaping allowing overhead and underground power line access to the substation. Telecommunications Infrastructure network identified conceptually on Map 5.17 (Maroochydore PAC Master Planed Area Telecommunications Infrastructure Network); and (b) the telecommunications infrastructure network identified conceptually on Map 5.17 (Maroochydore PAC Structure Plan. (b) the telecommunications infrastructure network; and (c) Development provides for the following Soft.		5		
level of surrounding buildings and structures; and is level of surrounding buildings and structures; and (e) is camouflaged through the use of colours and materials which blend into the landscape; is is matecials which blend into the landscape; (f) is tratted to eliminate glare and reflectivity; is landscaped; and (b) is otherwise consistent with the amenity and character of the precinct or sub-precinct in which it is located. No acceptable solution is nominated. 059 Electricity infrastructure substations are designed so that:- No acceptable solution is nominated. (a) transformers and other equipment are enclosed within buildings or other structures; No is the degree practicable, buildings and other structures blend in with the locality; and No acceptable solution is nominated. (c) landscaping is provided along the lot boundaries to provide a visual screen for the facility, whilst allowing for some breaks in the landscaping allowing overhead and underground power line access to the substation. No acceptable solution is nominated. 060 Development is carried out in accordance with:- (a) the telecommunications infrastructure network identified conceptually on Map 5.17 (Maroochydore PAC Master Planned Area Telecommunications Infrastructure Network); and No acceptable solution is nominated. (b) the telecommunications infrastructure network complies with the standards specified in the Planning Scheme Policy for the Maroochydore PAC Structure Plan. Sel.1 O61 Development provides for the following				
and e and (e) is canouflaged through the use of colours and materials which blend into the landscape; f) is treated to eliminate glare and reflectivity; f) is treated to eliminate glare and reflectivity; (f) is treated to eliminate glare and reflectivity; f) is otherwise consistent with the amenity and character of the precinct or sub-precinct in which it is located. No acceptable solution is nominated. 059 Electricity infrastructure substations are designed so that: (a) transformers and other equipment are enclosed within buildings or other structures; (b) to the degree practicable, buildings and other structures then and scaping is provided along the lot boundaries to provide a visual screen for the facility, whilst allowing for some breaks in the landscaping allowing overhead and underground power line access to the substation. Telecommunications hfrastructure Network O60 Development is carried out in accordance with:-				
(e) is camouflaged through the use of colours and materials which blend into the landscape; (f) (f) is treated to eliminate glare and reflectivity; (g) is landscaped; and (h) is otherwise consistent with the amenity and character of the precinct or sub-precinct in which it is located. No acceptable solution is nominated. 059 Electricity infrastructure substations are designed so that:- (a) transformers and other equipment are enclosed within buildings or other structures; (b) to the degree practicable, buildings and other structures blend in with the locality; and (c) landscaping is provided along the lot boundaries to provide a long the lot boundaries arried out in accordance with:-		• •		
materials which blend into the landscape; (f) is traded to eliminate glare and reflectivity; (g) is landscaped; and (h) (h) is otherwise consistent with the amenity and character of the precinct or sub-precinct in which it is located. No acceptable solution is nominated. 059 Electricity infrastructure substations are designed so that:- (a) transformers and other equipment are enclosed within buildings or other structures; (b) to the degree practicable, buildings and other structures blend in with the locality; and (c) landscaping is provided a long the lot boundaries to provide a visual screen for the facility, whilst allowing for some breaks in the landscaping allowing overhead and underground power line access to the substation. Telecommunications Infrastructure Network O60 Development is carried out in accordance with:- (a) the telecommunications infrastructure network identified conceptually on Map 5.17 (b) the telecommunications infrastructure network complies with the standards specified in the <i>Planning Scheme Policy for the Maroochydore PAC Structure Plan.</i> O61 Development provides for the following S61.1 Development provides an underground acce 				
(f) is treated to eliminate glare and reflectivity; (g) is landscaped; and (h) is otherwise consistent with the amenity and character of the precinct or sub-precinct in which it is located. No acceptable solution is nominated. 059 Electricity infrastructure substations are designed so that:- (a) transformers and other equipment are enclosed within buildings or other structures; (b) to the degree practicable, buildings and other structures blend in with the locality; and (c) landscaping is provided along the lot boundaries to provide a visual screen for the facility, whilst allowing for some breaks in the landscaping allowing overhead and underground power line access to the substation. No acceptable solution is nominated. 060 Development is carried out in accordance with:- (a) the telecommunications infrastructure network identified conceptually on Map 5.17 (Maroochydore PAC Master Planned Area Telecommunications infrastructure network complies with the standards specified in the Planning Scheme Policy for the Maroochydore PAC Structure Plan. No acceptable solution is numerated. 061 Development provides for the following S61. Development provides an underground acce				
(g) is landscaped; and (h) is otherwise consistent with the amenity and character of the precinct or sub-precinct in which it is located. 059 Electricity infrastructure substations are designed so that:- (a) transformers and other equipment are enclosed within buildings or other structures; (b) to the degree practicable, buildings and other structures blend in with the locality; and (c) landscaping is provided along the lot boundaries to provide a visual screen for the facility, whilst allowing for some breaks in the landscaping allowing overhead and underground power line access to the substation. Telecommunications Infrastructure Network 060 Development is carried out in accordance with:-				
(h) is otherwise consistent with the amenity and character of the precinct or sub-precinct in which it is located. No acceptable solution is nominated. 059 Electricity infrastructure substations are designed so that:- (a) transformers and other equipment are enclosed within buildings or other structures; (b) to the degree practicable, buildings and other structures blend in with the locality; and (c) landscaping is provide along the lot boundaries to provide a visual screen for the facility, whilst allowing for some breaks in the landscaping allowing overhead and underground power line access to the substation. No acceptable solution is nominated. 7060 Development is carried out in accordance with:-				
Character of the precinct or sub-precinct in which it is located. No acceptable solution is nominated. 059 Electricity infrastructure substations are designed so that:- (a) transformers and other equipment are enclosed within buildings or other structures; (b) to the degree practicable, buildings and other structures; (c) landscaping is provided along the lot boundaries to provide a visual screen for the facility, whilst allowing for some breaks in the landscaping allowing overhead and underground power line access to the substation. Telecommutications Infrastructure Network O60 Development is carried out in accordance with:-				
059 Electricity infrastructure substations are designed so that:- (a) transformers and other equipment are enclosed within buildings or other structures; (b) to the degree practicable, buildings and other structures blend in with the locality; and (c) landscaping is provided along the lot boundaries to provide a visual screen for the facility, whilst allowing for some breaks in the landscaping allowing overhead and underground power line access to the substation. No acceptable solution is nominated. 7 <i>Telecommunications Infrastructure Network</i> 060 Development is carried out in accordance with:-				
so that:- (a) transformers and other equipment are enclosed within buildings or other structures; (b) to the degree practicable, buildings and other structures blend in with the locality; and (c) landscaping is provided along the lot boundaries to provide a visual screen for the facility, whilst allowing for some breaks in the landscaping allowing overhead and underground power line access to the substation. Telecommunications Infrastructure Network No acceptable solution is nominated. (a) the telecommunications infrastructure network identified conceptually on Map 5.17 (Marcochydore PAC Master Planned Area Telecommunications Infrastructure network); and No acceptable solution is nominated. (b) the telecommunications infrastructure network complies with the standards specified in the Planning Scheme Policy for the Marcochydore PAC Structure Plan. No evelopment provides an underground acce O61 Development provides for the following S61.1 Development provides an underground acce				
(a) transformers and other equipment are enclosed within buildings or other structures; (b) to the degree practicable, buildings and other structures blend in with the locality; and (c) landscaping is provided along the lot boundaries to provide a visual screen for the facility, whilst allowing for some breaks in the landscaping allowing overhead and underground power line access to the substation. Image: Comparison of the structure structure structure structure screen for the facility, whilst allowing overhead and underground power line access to the substation. Telecommunications Infrastructure Network Image: Comparison of the telecommunications infrastructure network identified conceptually on Map 5.17 No acceptable solution is nominated. (a) the telecommunications Infrastructure Network; and (b) the telecommunications infrastructure network identified conceptually on Map 5.17 No acceptable solution is nominated. (b) the telecommunications Infrastructure network complies with the standards specified in the Planning Scheme Policy for the Maroochydore PAC Structure Plan. Sol.1 Development provides an underground acce	059			No acceptable solution is nominated.
enclosed within buildings or other structures; (b) to the degree practicable, buildings and other structures blend in with the locality; and (c) landscaping is provided along the lot boundaries to provide a visual screen for the facility, whilst allowing for some breaks in the landscaping allowing overhead and underground power line access to the substation. Telecommunications Infrastructure Network No acceptable solution is nominated. 060 Development is carried out in accordance with:-				
 (b) to the degree practicable, buildings and other structures blend in with the locality; and (c) landscaping is provided along the lot boundaries to provide a visual screen for the facility, whilst allowing for some breaks in the landscaping allowing overhead and underground power line access to the substation. Telecommunications Infrastructure Network O60 Development is carried out in accordance with:- (a) the telecommunications infrastructure network identified conceptually on Map 5.17 (Maroochydore PAC Master Planned Area Telecommunications Infrastructure Network); and (b) the telecommunications infrastructure network complies with the standards specified in the Planning Scheme Policy for the Maroochydore PAC Structure Plan. O61 Development provides for the following S61.1 Development provides an underground acce 				
(c) landscaping is provided along the lot boundaries to provide a visual screen for the facility, whilst allowing for some breaks in the landscaping allowing overhead and underground power line access to the substation.Image: Construct of the substation is nominated.Telecommunications Infrastructure NetworkNo acceptable solution is nominated.060Development is carried out in accordance with:- (a) the telecommunications infrastructure network identified conceptually on Map 5.17 (Maroochydore PAC Master Planned Area Telecommunications infrastructure Network); and (b) the telecommunications infrastructure network complies with the standards specified in the Planning Scheme Policy for the Maroochydore PAC Structure Plan.No acceptable solution is nominated.061Development provides for the followingS61.1Development provides an underground acce				
boundaries to provide a visual screen for the facility, whilst allowing for some breaks in the landscaping allowing overhead and underground power line access to the substation.Image: Construction of the substation over the substation over the substation over the substation.Telecommunications Infrastructure NetworkNo acceptable solution is nominated.060Development is carried out in accordance with:- (a) the telecommunications infrastructure network identified conceptually on Map 5.17 (Maroochydore PAC Master Planned Area Telecommunications Infrastructure Network); and (b) the telecommunications infrastructure network complies with the standards specified in the Planning Scheme Policy for the Maroochydore PAC Structure Plan.No acceptable solution is nominated.061Development provides for the followingS61.1Development provides an underground acce		structures blend in with the locality; and		
facility, whilst allowing for some breaks in the landscaping allowing overhead and underground power line access to the substation.Image: Constructure of the substation overhead and underground power line access to the substation.Telecommunications Infrastructure NetworkNo acceptable solution is nominated.060Development is carried out in accordance with:- (a) the telecommunications infrastructure network identified conceptually on Map 5.17 (Maroochydore PAC Master Planned Area Telecommunications Infrastructure Network); and (b) the telecommunications infrastructure network complies with the standards specified in the Planning Scheme Policy for the Maroochydore PAC Structure Plan.No acceptable solution is nominated.061Development provides for the followingS61.1Development provides an underground acce				
the landscaping allowing overhead and underground power line access to the substation. Telecommunications Infrastructure Network 060 Development is carried out in accordance with:- (a) the telecommunications infrastructure network identified conceptually on Map 5.17 (Maroochydore PAC Master Planned Area Telecommunications infrastructure Network); and (b) the telecommunications infrastructure network complies with the standards specified in the Planning Scheme Policy for the Maroochydore PAC Structure Plan. No acceptable solution is nominated. 061 Development provides for the following S61.1				
underground power line access to the substation. Telecommunications Infrastructure Network O60 Development is carried out in accordance with:- (a) the telecommunications infrastructure network identified conceptually on Map 5.17 (Maroochydore PAC Master Planned Area Telecommunications Infrastructure Network); and (b) the telecommunications infrastructure network complies with the standards specified in the Planning Scheme Policy for the Maroochydore PAC Structure Plan. No acceptable solution is nominated. O61 Development provides for the following S61.1 Development provides an underground acce				
substation. No acceptable solution is nominated. Telecommunications Infrastructure Network No acceptable solution is nominated. (a) the telecommunications infrastructure network identified conceptually on Map 5.17 (Maroochydore PAC Master Planned Area Telecommunications Infrastructure Network); and No acceptable solution is nominated. (b) the telecommunications infrastructure network complies with the standards specified in the Planning Scheme Policy for the Maroochydore PAC Structure Plan. Development provides an underground acce				
Telecommunications Infrastructure Network O60 Development is carried out in accordance with:- (a) the telecommunications infrastructure network identified conceptually on Map 5.17 (Maroochydore PAC Master Planned Area Telecommunications Infrastructure Network); and (b) the telecommunications infrastructure network complies with the standards specified in the Planning Scheme Policy for the Maroochydore PAC Structure Plan. No acceptable solution is nominated. O61 Development provides for the following S61.1 Development provides an underground acce O61				
O60 Development is carried out in accordance with:- (a) the telecommunications infrastructure network identified conceptually on Map 5.17 (Maroochydore PAC Master Planned Area Telecommunications Infrastructure Network); and (b) the telecommunications infrastructure network complies with the standards specified in the Planning Scheme Policy for the Maroochydore PAC Structure Plan. O61 Development provides for the following S61.1 Development provides an underground acce	Telecommu			
 (a) the telecommunications infrastructure network identified conceptually on Map 5.17 (Maroochydore PAC Master Planned Area Telecommunications Infrastructure Network); and (b) the telecommunications infrastructure network complies with the standards specified in the Planning Scheme Policy for the Maroochydore PAC Structure Plan. O61 Development provides for the following S61.1 Development provides an underground acce 				No acceptable solution is nominated.
(Maroochydore PAC Master Planned Area Telecommunications Infrastructure Network); and Infrastructure (b) the telecommunications infrastructure network complies with the standards specified in the Planning Scheme Policy for the Maroochydore PAC Structure Plan. Image: Complex Structure Plan Structure Plan Structure Plan. O61 Development provides for the following S61.1 Development provides an underground accer		(a) the telecommunications infrastructure		
Telecommunications Infrastructure Network); and Infrastructure (b) the telecommunications infrastructure network complies with the standards specified in the Planning Scheme Policy for the Maroochydore PAC Structure Plan. Image: Complex Structure Plan O61 Development provides for the following S61.1 Development provides an underground accer				
Network); and Network); and (b) the telecommunications infrastructure network complies with the standards specified in the Planning Scheme Policy for the Maroochydore PAC Structure Plan. O61 Development provides for the following S61.1 Development provides an underground accer				
(b) the telecommunications infrastructure network complies with the standards specified in the Planning Scheme Policy for the Maroochydore PAC Structure Plan. Image: Complex Co				
network complies with the standards specified in the Planning Scheme Policy for the Maroochydore PAC Structure Plan. Policy for the Maroochydore PAC Structure Plan. O61 Development provides for the following S61.1 Development provides an underground accer				
in the Planning Scheme Policy for the Maroochydore PAC Structure Plan. Development provides or the following S61.1 Development provides an underground accent				
Maroochydore PAC Structure Plan. Development provides for the following S61.1 Development provides an underground accent		1 1		
		Maroochydore PAC Structure Plan.		
I talagammuniactions infrastructure to convice the line in the state of the line in the state of	061	1 1 0	S61.1	
		telecommunications infrastructure to service the		connection pit and lead-in duct in the footpath, plus a
development:- (a) a conduit from the property boundary to the following:- (b) a designed entry point in each building:-		1		
 (a) conduits and pits to enable the provision of fibre optic cabling; (b) each lot in a community title scheme; 				
(b) fibre optic cable to service each lot with lead				(b) cach for m a community thre scheme,
				Development provides the following underground
			S61.2	access at a size and capacity that is capable of
centre with active equipment installed to meet accommodating the ultimate development scenario for		centre with active equipment installed to meet		accommodating the ultimate development scenario for
Australian Standards; the site and the Master Planned Area:-		Australian Standards;		the site and the Master Planned Area:-

	Specific Outcomes		Accentable Solutions
	Specific Outcomes (d) redundant backbone connectivity; (e) open access services to be available to all customer connections; (f) the ability to provide multiple telecommunications services and providers in buildings.	S61.3 S61.4 S61.5 S61.6	 Acceptable Solutions (a) pits and conduits throughout a subdivision including fibre optic distribution hubs as necessary; (b) a central aggregation point to establish connection to a region wide network. Development provides optic fibre as follows: (a) in commercial areas, point to point network design with dedicated optic fibres; (b) in residential areas, network design with passive optic network using splitters. Development provides a dedicated or shared network management centre with head-end active equipment capable of delivering data, video, telephony, free to air TV and pay TV to Australian Standards. Development provides conduits for telecommunications infrastructure, including fibre optic cable which are:- (a) laid in common service trenches that incorporate electricity and gas services; (b) provided on alignment of 2.1 to 3.0 metres from the boundary of each lot created; and (c) constructed of 100mm diameter white PVC communications pipe.
Other Serve O62	<i>ces</i> Development provides for other services required to meet the reasonable needs of the users of the development.		No acceptable solution is nominated
063	Development provides for a reticulated gas service.	S63.1 S63.2	Development provides for the reticulated gas network to be laid in common service trenches to service individual properties. Development provides for the bulk supply of gas to the reticulated gas network to utilise the most efficient
		S63.3	supply method available in accordance with the applicable gas service entity's requirements. Development provides for the location of any required central storage facility forming part of a LPG Reticulated Gas Area Scheme to be located on a separate freehold parcel of land with appropriate security in accordance with the requirements of the applicable gas service entity.

Column1 Item	Column 2 Infrastructure Contribution	Column 3 Specification of the Infrastructure Contribution	Column 4 Description of Sequencing of Development and the Infrastructure Contribution
1. RC	DAD TRANSPORT INFRASTRUCTURE		
1.1	Road transport infrastructure for Sec	ctor A of the Maroochydore Central Precinct	(Master Plan Unit)
1.1.1	Road transport infrastructure from Point 7 to Point 7A to Point 29 to Point 23 on Map 5.8 (Maroochydore PAC Master Planned Area Road Transport Infrastructure Network).	Infrastructure contribution comprising the provision of land and work for a Main Street Collector, Sub-Arterial Main Street and Arterial Main Street including signalised and other intersection and bridge works.	Before the earlier of, the approval of a plan of subdivision or the commencement of a use for development, in any part of the Maroochydore Central Precinct (Master Planned Unit).
1.2	Road transport infrastructure for Sec	ctor B of the Maroochydore Central Precinct	(Master Plan Unit)
1.2.1	Road transport infrastructure from Point 6 to Point 6A to Point 30 and from Point 32 to Point 33 and from Point 33 to Point 6A on Map 5.8 (Maroochydore PAC Master Planned Area Road Transport Infrastructure Network).	Infrastructure contribution comprising the provision of land and work for a Main Street Collector and a Rail Corridor Collector including signalised and other intersections.	Before the commencement of a use for development, in Sub-sector B1 of the Maroochydore Central Precinct (Master Plan Unit) on Map 5.7 (Maroochydore PAC Master Planned Area (Maroochydore Central Precinct) Sequencing of Development and Infrastructure).
1.2.2	Road transport infrastructure for a Main Street Collector from Point 30 to Point 31 on Map 5.8 (Maroochydore PAC Master Planned Area Road Transport Infrastructure Network) and an Access Street/Dedicated Pedestrian and Cycle Corridor from Point 31 to Point 32 on Map 5.8 (Maroochydore PAC Master Planned Area Road Transport Infrastructure Network) and Map 5.10 (Maroochydore PAC Master Planned Are Bicycle and Pedestrian Infrastructure Network).	Infrastructure contribution comprising the provision of land and work for a Main Street Collector and an Access Street/Dedicated Pedestrian and Cycle Corridor including signalised and other intersections.	Before the commencement of a use for development, in Sub-sector B2 of the Maroochydore Central Precinct (Master Plan Unit) on Map 5.7 (Maroochydore PAC Master Planned Area (Maroochydore Central Precinct) Sequencing of Development and Infrastructure).
1.3	Road transport infrastructure for Sec	ctor C of the Maroochydore Central Precinct	(Master Plan Unit)
1.3.1	Road transport infrastructure from Point 9 to Point 9A to Point 29 on Map 5.8 (Maroochydore PAC Master Planned Area Road Transport Infrastructure Network).	Infrastructure contribution comprising the provision of land and work for a Sub- Arterial Main Street including signalised and other intersection works.	Before the earlier of, the approval of a plan of subdivision or the commencement of a use for development, in Sub-sectors C1 to C4 of the Maroochydore Central Precinct (Master Plan Unit) on Map 5.7 (Maroochydore PAC Master Planned Area (Maroochydore Central Precinct) Sequencing of Development and Infrastructure).
1.3.2	Road transport infrastructure for from Point 27 to Point 27A on Map 5.8 (Maroochydore PAC Master Planned Area Road Transport Infrastructure Network).	Infrastructure contribution comprising the provision of land and work for an Access Street including intersection works.	Before the earlier of, the approval of a plan of subdivision or the commencement of a use for development, in Sub-sectors C1 or C2 of the Maroochydore Central Precinct (Master Plan Unit) on Map 5.7 (Maroochydore PAC Master Planned Area (Maroochydore Central Precinct) Sequencing of Development and Infrastructure).
1.3.3	Road transport infrastructure from Point 27 to Point 13A on Map 5.8 (Maroochydore PAC Master Planned Area Road Transport	Infrastructure contribution comprising the provision of land and work for an Access Street including intersection works.	Before the earlier of, the approval of a plan of subdivision or the commencement of a use for development, in Sub-sector C3 or C4 of

Table 2.5.26Sequencing of Development and Infrastructure for the Maroochydore Central Precinct (Master
Plan Unit)

Amended 17 December 2010 (Maroochydore Structure Plan)

Column1 Item	Column 2 Infrastructure Contribution	Column 3 Specification of the Infrastructure Contribution	Column 4 Description of Sequencing of Development and the Infrastructure Contribution
	Infrastructure Network).		the Maroochydore Central Precinct (Master Plan Unit) on Map 5.7 (Maroochydore PAC Master Planned Area (Maroochydore Central Precinct) Sequencing of Development and Infrastructure).
1.3.4	Road transport infrastructure from Point 28 to Point 13A to Point 12 on Map 5.8 (Maroochydore PAC Master Planned Area Road Transport Infrastructure Network).	Infrastructure contribution comprising the provision of land and work for a Distributor Road including signalised and other intersection works.	Before the earlier of, the approval of a plan of subdivision or the commencement of a use for development, in Sub-sector C4 or C5 of the Maroochydore Central Precinct (Master Plan Unit) on Map 5.7 (Maroochydore PAC Master Planned Area (Maroochydore Central Precinct) Sequencing of Development and Infrastructure).
1.3.5	Road transport infrastructure from Point 28 to Point 29 on Map 5.8 (Maroochydore PAC Master Planned Area Road Transport Infrastructure Network)	Infrastructure contribution comprising the provision of land and work for a Distributor Road including signalised and other intersection works.	Before the earlier of, the approval of a plan of subdivision or the commencement of a use for development, in Sub-sector C4 of the Maroochydore Central Precinct (Master Plan Unit) on Map 5.7 (Maroochydore PAC Master Planned Area (Maroochydore Central Precinct) Sequencing of Development and Infrastructure).
1.3.6	Road transport infrastructure from Point 26 to Point 28 on Map 5.8 (Maroochydore PAC Master Planned Area Road Transport Infrastructure Network).	Infrastructure contribution comprising the provision of land and work for a Distributor Road including signalised and other intersection works.	Before the earlier of, the approval of a plan of subdivision or the commencement of a use for development, in Sub-sector C5 of the Maroochydore Central Precinct (Master Plan Unit) on Map 5.7 (Maroochydore PAC Master Planned Area (Maroochydore Central Precinct) Sequencing of Development and Infrastructure).
1.3.7	Road transport infrastructure from Point 16 to Point 16A to Point 15 to Point 26 to Point 28 to Point 29 on Map 5.8 (Maroochydore PAC Master Planned Area Road Transport Infrastructure Network).	Infrastructure contribution comprising the provision of land and work for a District Collector and a Distributor Road including signalised and other intersection works.	Before the earlier of, the approval of a plan of subdivision or the commencement of a use for development, in any part of the Maroochydore Central Precinct (Master Plan Unit) after the annual average week day traffic exceeds 18,000 vehicles per day on any section of the Main Street Collector and Sub-Arterial Main Street between Point 7 to Point 7A to Point 29 to Point 23 on Map 5.8 (Maroochydore PAC Master Planned Area Road Transport Infrastructure Network).
1.4	Road transport infrastructure for Sec	ctor D of the Maroochydore Central Precinci	(Master Plan Unit)
1.4.1	Road transport infrastructure from Point 33 to Point 42 on Map 5.8 (Maroochydore PAC Master Planned Area Road Transport Infrastructure Network).	Infrastructure contribution comprising the provision of land for a Rail Corridor Collector including signalised and other intersection works.	Before the earlier of the approval of a plan of subdivision or the commencement of a use for development, in Sub-sector D1, D3 or D6 of the Maroochydore Central Precinct (Master Plan Unit) on Map 5.7 (Maroochydore PAC Master Planned Area (Maroochydore Central Precinct) Sequencing of Development and Infrastructure).
1.4.2	Road transport infrastructure adjoining a Sub-sector of Sector D	Infrastructure contribution comprising the provision of land and work for a	Before the earlier of, the approval of a plan of subdivision or the

Column1 Item	Column 2 Infrastructure Contribution	Column 3 Specification of the Infrastructure Contribution	Column 4 Description of Sequencing of Development and the Infrastructure Contribution
	of the Maroochydore Central Precinct (Master Plan Unit) on Map 5.7 (Maroochydore PAC Master Planned Area (Maroochydore Central Precinct) Sequencing and Development of Infrastructure).	Main Street Collector including signalised and other intersection works.	commencement of a use for development, in the relevant Sub-sector of Sector D of the Maroochydore Central Precinct (Master Plan Unit) on Map 5.7 (Maroochydore PAC Master Planned Area (Maroochydore Central Precinct) Sequencing of Development and Infrastructure), to be serviced by the road transport infrastructure to which the infrastructure contribution relates.
1.5	Road transport infrastructure for Sec	ctor E of the Maroochydore Central Precinct	(Master Plan Unit)
1.5.1	Road transport infrastructure from Point 15 to Point 16 on Map 5.8 (Maroochydore PAC Master Planned Area Road Transport Infrastructure Network).	Infrastructure contribution comprising the provision of land and work for a District Collector including signalised and other intersection works.	Before the earlier of, the approval of a plan of subdivision or the commencement of a use for development, in Sub-sector E1 or E2 of the Maroochydore Central Precinct (Master Plan Unit) on Map 5.7 (Maroochydore PAC Master Planned Area (Maroochydore Central Precinct) Sequencing of Development and Infrastructure).
1.5.2	Road transport infrastructure from Point 15 to Point 26 on Map 5.8 (Maroochydore PAC Master Planned Area Road Transport Infrastructure Network).	Infrastructure contribution comprising the provision of land and work for a Distributor Road including signalised and other intersection works.	Before the earlier of, the approval of a plan of subdivision or the commencement of a use for development, in Sub-sector E1 of the Maroochydore Central Precinct (Master Plan Unit) on Map 5.7 (Maroochydore PAC Master Planned Area (Maroochydore Central Precinct) Sequencing of Development and Infrastructure).
1.5.3	Road transport infrastructure from Point 15 to Point 25 on Map 5.8 (Maroochydore PAC Master Planned Area Road Transport Infrastructure Network).	Infrastructure contribution comprising the provision of land and work for a Distributor Road including signalised and other intersection works.	Before the earlier of, the approval of a plan of subdivision or the commencement of a use for development, in Sector D or E2 of the Maroochydore Central Precinct (Master Plan Unit) on Map 5.7 (Maroochydore PAC Master Planned Area (Maroochydore Central Precinct) Sequencing of Development and Infrastructure).
1.6	Road transport infrastructure for Sec	ctor F of the Maroochydore Central Precinct	(Master Plan Unit)
1.6.1	Road transport infrastructure adjoining a Sub-sector of Sector F of the Maroochydore Central Precinct (Master Plan Unit) on Map 5.7 (Maroochydore PAC Master Planned Area (Maroochydore Central Precinct) Sequencing of Development and Infrastructure).	Infrastructure contribution comprising the provision of land and work for a Main Street Collector including signalised and other intersection works.	Before the commencement of a use for development, in the relevant Sub-sector of Sector F of the Maroochydore Central Precinct (Master Plan Unit) on Map 5.7 (Maroochydore PAC Master Planned Area (Maroochydore Central Precinct) Sequencing of Development and Infrastructure), to be serviced by the road transport infrastructure to which the infrastructure contribution relates.
1.6.2	Road transport infrastructure from Point 3A to Point 5A on Map 5.8 (Maroochydore PAC Master Planned Area Road Transport Infrastructure Network).	Infrastructure contribution comprising the provision of land and work for a Main Street Collector and District Collector including signalised and other intersection works.	Before the commencement of a use for development, in Sub-sectors F1, F2 or F3 of the Maroochydore Central Precinct (Master Plan Unit) on Map 5.7 (Maroochydore PAC Master Planned Area (Maroochydore Central Precinct) Sequencing of Development and Infrastructure).

Column1 Item	Column 2 Infrastructure Contribution	Column 3 Specification of the Infrastructure Contribution	Column 4 Description of Sequencing of Development and the Infrastructure Contribution
1.6.3	Road transport infrastructure from Point 3 to Point 3A on Map 5.8 (Maroochydore PAC Master Planned Area Road Transport Infrastructure Network).	Infrastructure contribution comprising the provision of land and work for a Main Street Collector including signalised and other intersection works.	Before the commencement of a use for development, in Sector F of the Maroochydore Central Precinct (Master Plan Unit) on Map 5.7 (Maroochydore PAC Master Planned Area (Maroochydore Central Precinct) Sequencing of Development and Infrastructure).
1.6.4	Road transport infrastructure from Point 44 to Point 45 on Map 5.8 (Maroochydore PAC Master Planned Area Road Transport Infrastructure Network).	Infrastructure contribution comprising the provision of land and work for a Main Street Collector (under investigation) including signalised and other intersection works.	Before the commencement of a use for development, in Sector F of the Maroochydore Central Precinct (Master Plan Unit) on Map 5.7 (Maroochydore PAC Master Planned Area (Maroochydore Central Precinct) Sequencing of Development and Infrastructure), if the infrastructure contribution from Point 3 to Point 3A on Map 5.8 (Maroochydore PAC Master Planned Area Road Transport Infrastructure Network) is unable to be reasonably provided.
1.7	Road transport infrastructure for Sec	ctor G of the Maroochydore Central Precinct	(Master Plan Unit)
1.7.1	Road transport infrastructure from Point 23 to Point 29 on Map 5.8 (Maroochydore PAC Master Planned Area Road Transport Infrastructure Network).	Infrastructure contribution comprising the provision of land and work for a Distributor Road including signalised and other intersection works.	Before the earlier of, the approval of a plan of subdivision or the commencement of a use for development, in any part of the Maroochydore Central Precinct (Master Plan Unit) after the annual average week day traffic exceeds 18,000 vehicles per day on: (a) any section of Maud Street; and
			(b) any section of the Distributor Road between Point 22 and Point 23 on Map 5.8 (Maroochydore PAC Master Planned Area Road Transport Infrastructure Network).
1.7.2	Road transport infrastructure from Point 15 to Point 25 to Point 37 on Map 5.8 (Maroochydore PAC Master Planned Area Road Transport Infrastructure Network).	Infrastructure contribution comprising the provision of land and work for a District Collector and a Distributor Road including signalised and other intersection works.	Before the earlier of, the approval of a plan of subdivision or the commencement of a use for development, in Sub-sectors D2, D4 or D5 of the Maroochydore Central Precinct (Master Plan Unit) on Map 5.7 (Maroochydore PAC Master Planned Area (Maroochydore Central Precinct) Sequencing of Development and Infrastructure), where the Distributor Road and District Collector from Point 29 to Point 16 on Map 5.8 (Maroochydore PAC Master Planned Area Road Transport Infrastructure Network) has been provided.
1.8	Widening Dalton Drive		
1.8.1	Road transport infrastructure from Point 18 to Point 21 to Point 22 to Point 23 on Map 5.8 (Maroochydore PAC Master Planned Area Road Transport Infrastructure Network).	Infrastructure contribution comprising the provision of work for a Controlled Distributor Road and a Distributor Road including the widening of the existing road to 4 lanes and signalised and other intersection works.	Before the earlier of, the approval of a plan of subdivision or the commencement of a use for development, in any part of the Maroochydore Central Precinct (Master Plan Unit), where the annual average week day traffic exceeds 18,000 vehicles

Column1 Item	Column 2 Infrastructure Contribution	Column 3 Specification of the Infrastructure Contribution	Column 4 Description of Sequencing of Development and the Infrastructure Contribution		
			per day on any section of Dalton Drive from Point 18 to Point 23 on Map 5.8 (Maroochydore PAC Master Planned Area Road Transport Infrastructure Network).		
1.9	Public parking facilities				
1.9.1	Road transport infrastructure being the public parking facility in Sub- sector C1 of the Maroochydore Central Precinct (Master Plan Unit) on Map 5.8 (Maroochydore PAC Master Planned Area Road Transport Infrastructure Network).	Infrastructure contribution comprising the provision of 0.5 hectares of land and work for an at grade sealed public parking facility.	Before the earlier of, the approval of a plan of subdivision or the commencement of a use for development, in Sub-sector C3 or C4 of the Maroochydore Central Precinct (Master Plan Unit) on Map 5.7 (Maroochydore PAC Master Planned Area (Maroochydore Central Precinct) Sequencing of Development and Infrastructure).		
1.9.2	Road transport infrastructure for a public parking facility in Sub- sector F3 of the Maroochydore Central Precinct (Master Plan Unit) on Map 5.8 (Maroochydore PAC Master Planned Area Road Transport Infrastructure Network).	Infrastructure contribution comprising the provision of 0.5 hectares of land and work for an at grade sealed public parking facility.	Before the earlier of, the approval of a plan of subdivision or the commencement of a use for development, in Sector F of the Maroochydore Central Precinct (Master Plan Unit) on Map 5.7 (Maroochydore PAC Master Planned Area (Maroochydore Central Precinct) Sequencing of Development and Infrastructure).		
2.	BICYCLE AND PEDESTRIAN INFR	ASTRUCTURE			
2.1	Bicycle and pedestrian infrastructure	e within the road transport infrastructure			
2.1.1	Bicycle and pedestrian infrastructure within the road transport infrastructure to be provided.	Infrastructure contribution comprising the provision of work for pedestrian paths and on road bicycle lanes within the road transport infrastructure.	Before the time for the provision of the road transport infrastructure within which the part of the bicycle and pedestrian infrastructure network is to be provided.		
2.2	Bicycle and pedestrian infrastructure	e within the urban open space infrastructure			
2.2.1	Bicycle and pedestrian infrastructure within the urban open space infrastructure to be provided.	Infrastructure contribution comprising the provision of work for shared bicycle and pedestrian paths within the urban open space infrastructure.	Before the time for the provision of the urban open space infrastructure within which the part of the bicycle and pedestrian infrastructure network is to be provided.		
2.3	Bicycle and pedestrian bridges, unde	erpasses and overpasses			
2.3.1	Bicycle and pedestrian infrastructure being bicycle and pedestrian bridges, underpasses, overpasses in the Maroochydore Central Precinct (Master Plan Unit)	Infrastructure contribution comprising the provision of work for bicycle and pedestrian bridges, underpasses and overpasses in the Maroochydore Central Precinct (Master Plan Unit).	For that part of the bicycle and pedestrian infrastructure network within:- (a) the road transport infrastructure,		
	as indicatively identified on Map 5.10 (Maroochydore PAC Master Planned Area Bicycle and Pedestrian Infrastructure		the same time as the provision of the road transport infrastructure; or(b) the urban open space		
	Network).		infrastructure, the time specified by the Council in an approval.		
2.4	Public pedestrian promenade along Maud Canal				
2.4.1	Bicycle and pedestrian infrastructure for a public pedestrian promenade along Maud Canal as indicatively identified on Map 5.10 (Maroochydore PAC Master Planned Area Bicycle and Pedestrian Infrastructure	Infrastructure contribution comprising the provision of work for a public pedestrian promenade along Maud Canal.	 For the part of the public pedestrian promenade within:- (a) the road transport infrastructure, the same time as the provision of the road transport infrastructure; or 		

Structure Plans

Amended 17 December 2010 (Maroochydore Structure Plan)

Column1 Item	Column 2 Infrastructure Contribution	Column 3 Specification of the Infrastructure Contribution	Column 4 Description of Sequencing of Development and the Infrastructure Contribution
	Network).		(b) the urban open space infrastructure, the time specified by the Council in an approval.
3.	STORMWATER INFRASTRUCTURI	E	
3.1	Development of waterway, waterway	v buffer and water recirculation system	
3.1.1	Stormwater infrastructure being a waterway and waterway corridor as indicatively identified on Map 5.13 (Maroochydore PAC Structure Plan Area Stormwater Infrastructure Network).	Infrastructure contribution comprising the provision of land and work in the Maroochydore Central Precinct (Master Plan Unit) of an area of no less than 4.2 hectares for a waterway and a waterway buffer.	Before the earlier of, the approval of a plan of subdivision or the commencement of a use for development, in any part of the Maroochydore Central Precinct (Master Plan Unit).
3.2 0	peration and maintenance of waterway, w	vaterway buffer and water recirculation syste	em
3.2.1	Stormwater infrastructure being the operation and maintenance of the waterway, waterway corridor and water recirculation system as indicatively identified on Map 5.13 (Maroochydore PAC Structure Plan Area Stormwater Infrastructure Network).	Infrastructure contribution comprising the provision of work for the operation and maintenance of the waterway and water recirculation system.	For a period of 5 years starting from the date the Council gives a notice stating the infrastructure contribution in item 3.1.1 has been completed.
4.	URBAN OPEN SPACE INFRASTRU	CTURE	
4.1	Regional recreation park including of	civic plaza	
4.1.1	Urban open space infrastructure being the regional recreation park at Point 1 on Map 5.14 (Maroochydore PAC Master Planned Area Urban Open Space Infrastructure Network).	 Infrastructure contribution comprising the provision of the following:- (a) land in the Maroochydore Central Precinct (Master Plan Unit) for a regional recreation park, including a civic plaza; (b) work for the embellishment of the regional recreation park including a civic plaza in accordance with Table DC5.4.2 Desired Standards of Service for Recreation Parks (including formal parks and gardens, play and picnic parks, plazas and other hard urban areas) in Maroochy Shire Council 	Before the earlier of, the approval of a plan of subdivision or the commencement of a use for development, of any part of the Maroochydore Central Precinct (Master Plan Unit).
		Planning Scheme Policy No. DC5 Public Parks Infrastructure.	
4.2	Regional recreation park including t	ransit plaza	
4.2.1	Urban open space infrastructure being the regional recreation park at Point 2 on Map 5.14 (Maroochydore PAC Master Planned Area Urban Open Space Infrastructure Network).	 Infrastructure contribution comprising the provision of the following:- (a) land in the Maroochydore Central Precinct (Master Plan Unit) for a regional recreation park, including a transit plaza; (b) work for the embellishment of the regional recreation park. 	Before the commencement of a use for development, in Sub-sector B1 of the Maroochydore Central Precinct (Master Plan Unit) on Map 5.7 (Maroochydore PAC Master Planned Area (Maroochydore Central Precinct) Sequencing of Development Infrastructure).
4.3	D. I.I		
4.3	Public amphitheatre		
4.3.1	Urban open space infrastructure being the public amphitheatre at Point 3 on Map 5.14 (Maroochydore PAC Master Planned Area Urban Open Space	Infrastructure contribution comprising the provision of land in the Maroochydore Central Precinct (Master Plan Unit) for a public amphitheatre.	Before the earlier of, the approval of a plan of subdivision or the commencement of a use for development, in any part of the Maroochydore Central Precinct (Master

Column1 Item	Column 2 Infrastructure Contribution Infrastructure Network).	Column 3 Specification of the Infrastructure Contribution	Column 4 Description of Sequencing of Development and the Infrastructure Contribution Plan Unit).
4.3.2	Urban open space infrastructure being the public amphitheatre at Point 3 on Map 5.14 (Maroochydore PAC Master Planned Area Urban Open Space Infrastructure Network).	Infrastructure contribution comprising the provision of work for the embellishment of the public amphitheatre.	Before the commencement of a use for development, in Sub-sector C4, C5 or B2 of the Maroochydore Central Precinct (Master Plan Unit) on Map 5.7 (Maroochydore PAC Master Planned Area (Maroochydore Central Precinct) Sequencing of Development Infrastructure).
4.4	District recreation park		
4.4.1	Urban open space infrastructure being the district recreation park at Point 4 on Map 5.14 (Maroochydore PAC Master Planned Area Urban Open Space Infrastructure Network).	Infrastructure contribution comprising the provision of land in the Maroochydore Central Precinct (Master Plan Unit) for a district recreation park, excluding the land area of the waterway buffer.	Before the earlier of, the approval of a plan of subdivision or the commencement of a use for development, of any part of the Maroochydore Central Precinct (Master Plan Unit).
4.4.2	Urban open space infrastructure being the district recreation park at Point 4 on Map 5.14 (Maroochydore PAC Master Planned Area Urban Open Space Infrastructure Network).	 Infrastructure contribution comprising the provision of work for the following:- (a) embellishment of the district recreation park; (b) access to the district recreation park from the road transport infrastructure between Point 23 and Point 46 on Map 5.8 (Maroochydore PAC Master Planned Area Road Transport Infrastructure Network). 	Before the commencement of a use for development, in Sector E of the Maroochydore Central Precinct (Master Plan Unit) on Map 5.7 (Maroochydore PAC Master Planned Area (Maroochydore Central Precinct) Sequencing of Development Infrastructure).
4.5	Local recreation park		
4.5.1	Urban open space infrastructure being the local recreation park at Point 5 on Map 5.14 (Maroochydore PAC Master Planned Area Urban Open Space Infrastructure Network).	Infrastructure contribution comprising the provision of land in the Maroochydore Central Precinct (Master Plan Unit) for a local recreation park.	Before the earlier of, the approval of a plan of subdivision or the commencement of a use for development, in any part of the Maroochydore Central Precinct (Master Plan Unit).
4.5.2	Urban open space infrastructure being the local recreation park at Point 5 on Map 5.14 (Maroochydore PAC Master Planned Area Urban Open Space Infrastructure Network).	Infrastructure contribution comprising the provision of work for the embellishment of the local recreation park.	Before the commencement of a use for development, in Sub-sectors D2, D4 or D5 of the Maroochydore Central Precinct (Master Plan Unit) on Map 5.7 (Maroochydore PAC Master Planned Area (Maroochydore Central Precinct) Sequencing of Development Infrastructure).
5.	COMMUNITY FACILITIES INFRASTRUCTURE		
5.1	Regional community facilities		
5.1.1	Community facilities infrastructure being the regional community facilities at Point 1 and Point 2 on Map 5.15 (Maroochydore PAC Master Planned Area Community Facilities Infrastructure Network).	Infrastructure contribution comprising the provision of land within the Maroochydore Central Precinct (Master Plan Unit) for regional community facilities.	Before the earlier of, the approval of a plan of subdivision or the commencement of a use for development, in any part of the Maroochydore Central Precinct (Master Plan Unit).
6.	TELECOMMUNICATIONS INFRAS	TRUCTURE	

Column1 Item	Column 2 Infrastructure Contribution	Column 3 Specification of the Infrastructure Contribution	Column 4 Description of Sequencing of Development and the Infrastructure Contribution
6.1	Telecommunications infrastructure		
6.1.1	Telecommunications infrastructure as indicatively identified on Map 5.17 (Maroochydore PAC Master Planned Area Telecommunications Infrastructure Network).	Infrastructure contribution comprising the provision of land and work in the Maroochydore Central Precinct (Master Plan Unit) for telecommunications infrastructure to service development.	 Before the following: (a) the approval of a plan of subdivision or the commencement of a use for development; in the Maroochydore Central Precinct (Master Plan Unit), which is to be serviced by the telecommunications infrastructure to which the infrastructure contribution relates; or (b) a later time specified by the
7.	WATER SUPPLY INFRASTRUCTU	DE	Council in an approval.
7.1			
	Augmentation of the Harbour Hill Re	[Defens the earlier of the environment of
7.1.1	Water supply infrastructure being the augmentation of the Harbour Hill Reservoir at Point 1 on Map 5.11 (Maroochydore PAC Master Planned Area Water Supply Infrastructure Network).	 Infrastructure contribution comprising the provision of work for the two staged augmentation of the Harbour Hill Reservoir to provide the following:- (a) in the first stage, a storage capacity of 10 megalitres; (b) in the second stage, an additional storage capacity of 6 megalitres. 	Before the earlier of, the approval of a plan of subdivision or the commencement of a use for development, in the Maroochydore Central Precinct (Master Plan Unit) which is to be serviced by the water supply infrastructure to provide a water service to the development in accordance with the desired standards of service of the relevant distributor-retailer.
7.2	Connection to existing water supply	infrastructure	
7.2.1	Water supply infrastructure being water mains from Point 1 to Point 2 to Point 3 to Point 4 to Point 5 to Point 6 to Point 7 on Map 5.11 (Maroochydore PAC Master Planned Area Water Supply Infrastructure Network).	 Infrastructure contribution comprising the provision of work for the following:- (a) a 450mm water main from Point 1 to Point 2 to Point 3 to Point 4 to Point 5; (b) a 300mm water main from Point 5 to Point 6 to Point 7; (c) pipes, valves and connections and temporary power supply and all other works necessary to operate the water mains. 	Before the earlier of, the approval of a plan of subdivision or the commencement of a use for development, in any part of the Maroochydore Central Precinct (Master Plan Unit).
8.	SEWER INFRASTRUCTURE		
8.1	Connection to existing sewer infrastr	ructure	
8.1.1	Sewer infrastructure being a gravity sewer main from Point 1 to Point 2 on Map 5.12 (Maroochydore PAC Master Planned Area Sewer Infrastructure Network).	Infrastructure contribution comprising the provision of an easement of a width of 6 metres.	Before the earlier of, the approval of a plan of subdivision or the commencement of a use for development, in any part of the Maroochydore Central Precinct (Master Plan Unit).
8.1.2	Sewer infrastructure being a gravity sewer main from Point 1 to Point 2 on Map 5.12 (Maroochydore PAC Master Planned Area Sewer Infrastructure Network).	Infrastructure contribution comprising the provision of work for the following:-(a)a 900mm gravity sewer main;(b)pipes, valves and connections	Before the earlier of, the approval of a plan of subdivision or the commencement of a use for development, of any part of the Maroochydore Central Precinct (Master Plan Unit).

Column 2 Infrastructure Contribution	Column 3 Specification of the Infrastructure Contribution	Column 4 Description of Sequencing of Development and the Infrastructure Contribution
	and temporary power supply and all other works necessary to operate the gravity sewer main.	
Sewer pump station		
Sewer infrastructure being a sewer pump station at Point 2 as indicatively identified on Map 5.12 (Maroochydore PAC Master Planned Area Sewer Infrastructure Network).	Infrastructure contribution comprising the provision land in the Maroochydore Central Precinct (Master Plan Unit) of an area of 900m ² for the construction of sewer infrastructure at Point 2 including access to the road infrastructure network.	Before the earlier of, the approval of a plan of subdivision or the commencement of a use for development, in any part of the Maroochydore Central Precinct (Master Plan Unit).
Sewer infrastructure being a sewer pump station at Point 2 on Map 5.12 (Maroochydore PAC Master Planned Area Sewer Infrastructure Network).	 Infrastructure contribution comprising the provision of work for the following:- (a) a 530 litres/second sewer pump station; (b) pipes, valves and connections and temporary power supply and all other works necessary to operate the sewer pump station. 	Before the earlier of, the approval of a plan of subdivision or the commencement of a use for development, in any part of the Maroochydore Central Precinct (Master Plan Unit).
Sewer pressure main		
Sewer infrastructure being a sewer pressure main from Point 2 to Point 3 on Map 5.12 (Maroochydore PAC Master Planned Area Sewer Infrastructure Network).	 Infrastructure contribution comprising the provision of work for the following:- (a) a 600mm sewer pressure main; (b) pipes, valves and connections and temporary power supply and all other works necessary to operate the sewer pressure main. 	Before the earlier of, the approval of a plan of subdivision or the commencement of a use for development, in any part of the Maroochydore Central Precinct (Master Plan Unit).
Sewer infrastructure being a sewer pressure main from Point 3 to Point 4 to Point 5 on Map 5.12 (Maroochydore PAC Master Planned Area Sewer Infrastructure Network).	 Infrastructure contribution comprising the provision of the following:- (a) a 600mm sewer pressure main from Point 3 to Point 4 to Point 5; (b) pipes, valves and connections and temporary power supply and all other works precessary to provide the provide the provided provi	Before the earlier of, the approval of a plan of subdivision or the commencement of a use for development, in any part of the Maroochydore Central Precinct (Master Plan Unit).
	Infrastructure Contribution Sewer pump station Sewer infrastructure being a sewer pump station at Point 2 as indicatively identified on Map 5.12 (Maroochydore PAC Master Planned Area Sewer Infrastructure Network). Sewer infrastructure Network). Sewer infrastructure being a sewer pump station at Point 2 on Map 5.12 (Maroochydore PAC Master Planned Area Sewer Infrastructure Network). Sewer infrastructure Network). Sewer infrastructure Network). Sewer infrastructure being a sewer pressure main from Point 2 to Point 3 on Map 5.12 (Maroochydore PAC Master Planned Area Sewer Infrastructure Network). Sewer infrastructure being a sewer pressure main from Point 2 to Point 3 on Map 5.12 (Maroochydore PAC Master Planned Area Sewer Infrastructure Network). Sewer infrastructure being a sewer pressure main from Point 3 to Point 4 to Point 5 on Map 5.12 (Maroochydore PAC Master Planned Area Sewer Infrastructure being a sewer pressure main from Point 3 to Point 4 to Point 5 on Map 5.12 (Maroochydore PAC Master Planned Area Sewer Sewer Pla	Infrastructure Contribution Specification of the Infrastructure Contribution and temporary power supply and all other works necessary to operate the gravity sewer main. and temporary power supply and all other works necessary to operate the gravity sewer main. Sewer pump station Infrastructure contribution comprising the provision land in the Maroochydore PAC Master Planned Area Sewer Infrastructure Network). Infrastructure contribution comprising the provision of work for the following:-5.12 (Maroochydore PAC Master Planned Area Sewer Infrastructure Network). Sewer infrastructure being a sewer pump station at Point 2 on Map 5.12 (Maroochydore PAC Master Planned Area Sewer Infrastructure Network). Infrastructure contribution comprising the provision of work for the following:-5.12 (Maroochydore PAC Master Planned Area Sewer Infrastructure Network). Sewer infrastructure being a sewer pressure main from Point 2 to Point 3 on Map 5.12 (Maroochydore PAC Master Planned Area Sewer Infrastructure Network). Infrastructure contribution comprising the provision of work for the following:-6.0.0.0.0.0.0.0.0.0.0.0.0.0.0.0.0.0.0.0

Map 5.5 Maroochydore PAC Master Planned Area Height of Buildings and Structures

Map 5.6 Maroochydore PAC Master Planned Area Active Frontages, Gateways and Activity Nodes

Map 5.7Maroochydore PAC Master Planned Area Maroochydore Central Precinct (Master Plan Unit)
Sequence of Development and Infrastructure

Map 5.8 Maroochydore PAC Master Planned Area Road Transport Infrastructure Network

Map 5.9 Maroochydore PAC Master Planned Area Public Transport Network

Map 5.10 Maroochydore PAC Master Planned Area Bicycle and Pedestrian Infrastructure Network

Map 5.11 Maroochydore PAC Master Planned Area Water Supply Infrastructure Network

Map 5.12 Maroochydore PAC Master Planned Area Sewer Infrastructure Network

Map 5.13 Maroochydore PAC Master Planned Area Stormwater Infrastructure Network

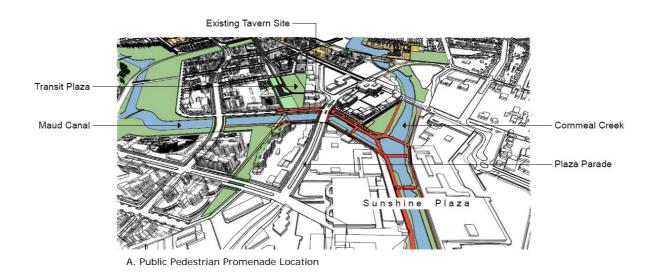
Map 5.14 Maroochydore PAC Master Planned Area Urban Open Space Infrastructure Network

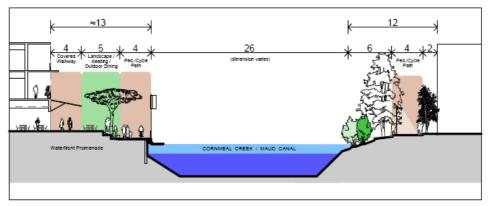
Map 5.15 Maroochydore PAC Master Planned Area Community Facilities Infrastructure Network

Map 5.16 Maroochydore PAC Master Planned Area Electricity Infrastructure Network

Map 5.17 Maroochydore PAC Master Planned Area Telecommunications Infrastructure

Figure 5.1 Maroochydore PAC Master Planned Area Public Pedestrian Promenade Location and Design





B. Public Pedestrian Promenade Indicative Section



C. Public Pedestrian Promenade Indicative Concept Design