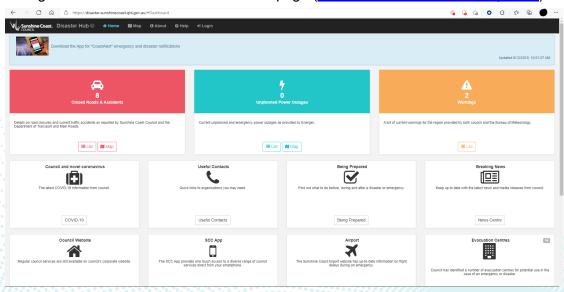


## **How to view Emergency Preparedness Flood Maps**

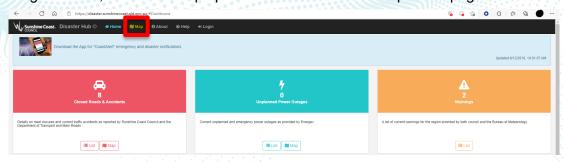
Council provides a range of flood mapping products and information to enable the community and industry professionals to make informed decisions for emergency preparedness and land use planning purposes.

If you have trouble finding or accessing the information you're looking for, please reach out to our team via email: <a href="mailto:floodmapping@sunshinecoast.qld.gov.au">floodmapping@sunshinecoast.qld.gov.au</a>.

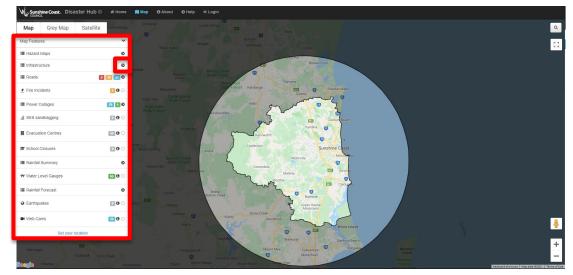
1. Navigate to Council's Disaster Hub homepage (disaster.sunshinecoast.qld.gov.au)



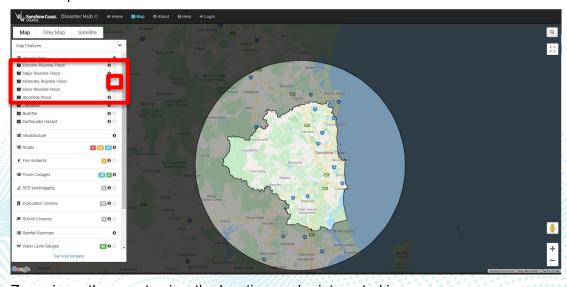
2. To get started, select the Map option in the tool bar at the top of the page.



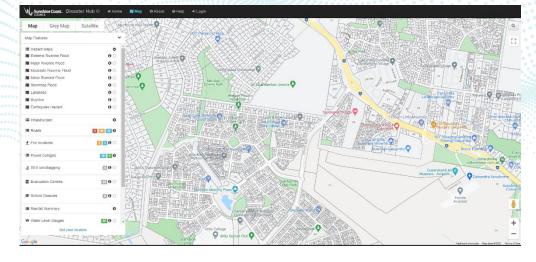
3. You should then see a map of our region. The map features box on the left contains a number of selectable layers. Click on the arrow next to Hazard Maps to expand the flood mapping layers.



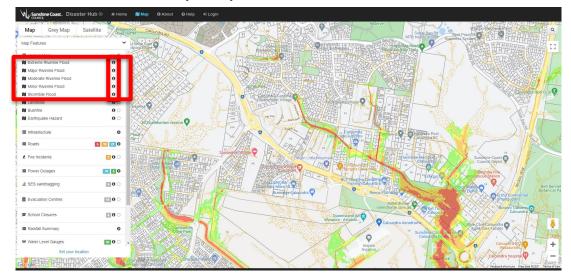
4. You should then see the different type of Emergency Preparedness Flood Mapping layers available. Click on the white buttons next to the layer of your choice to view the flood map.



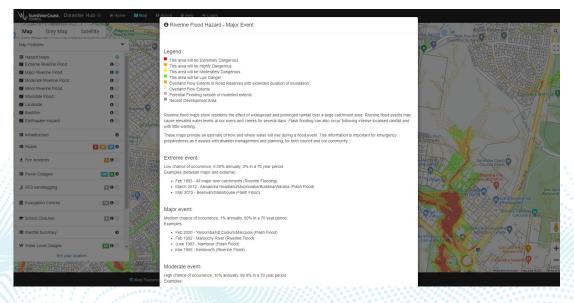
5. Zoom in on the map to view the location you're interested in.



6. The legend and additional notes about the layers can be viewed by selecting the information button next to your layer of interest.



The legend shows how the map colours can be interpreted – incliding the likelihood of occurrence for the chosen event and reference to historical flood events.



7. You can also use this map to view overland flow paths and locations of extended road flooding. To do this you just need to zoom in on the map to a property or suburb scale. Refer to the legend to identify which colours represent the overland flow.



8. The map also shows areas of development where the flood mapping is likely to change in the future.



To learn more about Council's Flood Mapping and Information, including the purpose of each mapping product please visit our webpage: <a href="mailto:sunshinecoast.qld.gov.au/floodmapping">sunshinecoast.qld.gov.au/floodmapping</a>

Correct as at September 2021

Sunshine Coast Council

www.sunshinecoast.qld.gov.au

mail@sunshinecoast.qld.gov.au

T 07 5475 7272 F 07 5475 7277

Locked Bag 72 Sunshine Coast Mail Centre Qld 4560



G 🎔 🎯