


Draft Public Domain Masterplan





Scale 1:1000 @ A0 ()

The purpose of this Masterplan is to define the blueprint for the 'look and feel' of the Palmwoods streets and public spaces. It draws inspiration from the town's identity, character and community values.

Masterplan Purpose

Key objectives of the Masterplan are to:


- To provide traffic calming outcomes and safe pedestrian crossing facilities
- To develop a new Town Square as the 'civic heart' • of Palmwoods
- To connect the retail precincts of Margaret, Main ٠ and Church Streets through vibrant, active, shady, pedestrian and cyclist friendly streets and public spaces
- To develop community gathering/seating points, • and more outdoor dining opportunities
- To develop a streetscape planting and • infrastructure palette that reflects the Palmwoods country town character
- Inform State and Federal Government of the Palmwoods community's desire for future infrastructure.
- Identify future projects, partnerships and potential • funding sources from all levels of government and the private sector.
- Inform the delivery of priority public infrastructure • through council's Capital Works Program:
 - \$2.5million Priority Streetscape Improvements (2017/18 Financial Year - subject to council budget process. NOTE: approx \$2.0M construction budget).

Place Making

Palmwoods











1.

2.

3.

4.

5.

6.

7.

8.

9.

Design Response

- Bicycle racks b
- Wayfinding signage
- Local heritage opportunity
- Environmental opportunity

<·>>



- Pedestrian Linkage Gateway / Entry Point (Traffic Calming)
- Potential intersection upgrade
- Existing railway corridor _ _ _

Potential feature planting with kerb build outs Potential traffic calming device speed cushion Potential informal pedestrian crossing facilities, Potential an refuges, kerb build-outs, ramps Potential centre median planting Potential future traffic signals / pedestrian crossing Car parking areas Potential future pedestrian connection (subject to future rail realignment and planning) Outdoor dining areas

Draft Public Domain Masterplan 24

Shaded seating areas







Town Square - Design Brief

The Town Square design brief was developed in conjunction with the Palmwoods Masterplan Reference Group at the first meeting scheduled 16 March 2014. A preliminary draft option for the Town Square was presented at the second Reference Group meeting scheduled 29 May 2014. Following from feedback received two options for the Town Square have been developed and presented in this report (refer to p28 - 29).



1.

2.

3.

4.

5.

6.

7. 8.

Design Response

b	Bicycle racks
w	Wayfinding signage
a	Integrated art opportunit
h	Local heritage opportun

Environmental opportunity

Constraint Linkage

_ _ _

Potential future pedestrian throughblock connection

Gateway / Entry Point (Traffic Calming)

Potential intersection upgrade

Existing railway corridor

Potential feature planting with kerb build-outs Potential traffic calming device speed cushion Potential formal zebra pedestrian crossing	9.
Potential informal pedestrian crossing facilities,	10.
pedestrian refuges, kerb build-outs, ramps	11.
Potential centre median planting	12.
Potential future traffic signals and pedestrian	13.
crossing	14.
Car parking areas	15.
Retain current informal car parking	

Scale 1:800 @ A3 🕚

Potential future car parking and pedestrian connection (subject to future rail realignment and planning) Outdoor dining areas Potential shaded seating areas Potential beautification of existing toilet block Potential future toilet block relocation Potential link to Station Masters House Potential traffic calming rumble strips











1.

2.

3.

4.

5.

6.

7.

8.

9.

Design Response

- Bicycle racks
- Wayfinding signage
 - Local heritage opportunity

Pedestrian Linkage **<**·>>

Potential future pedestrian throughblock connection

Existing railway corridor

Potential feature planting with kerb build-outs Potential traffic calming rumble strips Potential informal pedestrian crossing facilities, pedestrian refuges, kerb build-outs, ramps Potential shaded seating areas Potential link to Station Masters House Potential open space area to north of CWA Hall (existing road reserve)

Draft Public Domain Masterplan 26

Car parking areas Retain current informal car parking east of Main St

Retain and protect significant trees

Scale 1:800 @ A3

10.

11.

Potential future informal gravel car park (Queensland Rail) Potential future car parking to Hill Street (Subject to community feedback if desired. To be removed

from Masterplan if not desired)













1.

2.

3.

4.

5. 6.

7.

Design Response

- Bicycle racks (b)
- Wayfinding signage
 - Local heritage opportunity

Pedestrian Linkage **<**·>>

Potential future pedestrian throughblock connection

Gateway / Entry Point (landscape treatment)

Potential intersection upgrade

Existing railway corridor _ _ _

- Potential feature planting with kerb build-outs Potential informal pedestrian crossing facilities, pedestrian refuges, kerb build-outs, ramps
- Potential shaded seating areas Potential open space area to north of CWA Hall
- (existing road reserve)
- Existing playground to south of CWA Hall Car parking areas Potential future informal gravel car park
- (Queensland Rail)

Draft Public Domain Masterplan 27

Scale 1:800 @ A3 ()







Town Square - Option 1

Scale 1:250 @ A0 (T)



Perspective 1 - Town Square Area



11.

12.

16.

17.

b

Perspective 2 - Activation to south of Memorial Hall

Legend

4

5.

- 1. Improved pedestrian connection with steps and
- all-abilities access ramp
- 2. Pedestrian crossing facilities
- 3. Traffic calming rumble strips
 - Outdoor dining areas to heritage shops
 - Activation to southern edge of Memorial Hall Potential future hall information centre
- 6. 7. Family friendly grassed picnic area
- 8. Shaded seating areas with mix of clear trunk trees
- and Piccabeen Palms to retain views 9 Pergola / climbing plants with opportunity for heritage interpretation / public art
- 10. Flexible space / seating area / lookout point

- Connect open space with Memorial Clock
- Potential beautification to existing toilet block
- 13. Potential future toilet block relocation 14.
- Car parking areas 15.
 - Retain current informal car parking
 - Potential future car parking and pedestrian connection Potential link to future development and Station
 - Masters House
 - Bicycle racks
 - Wayfinding signage
 - Integrated art opportunity
 - Local heritage opportunity

Design differences - Option 1

- 3m wide activated space to south of Memorial Hall (offset from existing building edge)
- Informal design layout
- Straight wall alignment to pedestrian ramp
- Ultimate vision for Anzac Memorial (increased usable flat area, seating and landscaping)

Common Design Principles (Option 1 and Option 2)

- Maximise open space area with single pedestrian ramp layout (no switch-back)
- Clear pedestrian sight lines, navigation ٠ and legibility
- Feature steps to lead people up to the ٠ Town Square and heritage shops from Main Street
- Pergola / climbing plants with opportunity ٠ for heritage interpretation / public art
- Mixture of Piccabeen Palm and shade ٠ tree planting to retain significant views

Common Design Parameters

(Option 1 and Option 2)

- Retain existing paving and steps to ٠ frontage of heritage shops
- Minimise impact to existing Memorial ٠ Clock, heritage paving and retaining wall
- Existing bus stop taper and location of ٠ pedestrian crossing facility to Main Street
- Civil engineering and Australian Design ٠ Standards

Note

- 1. This Masterplan identifies high level conceptual design and functional areas of the Town Square. The detail design of priority streetscape areas is scheduled for 2016/2017 with construction in 2017/2018 (subject to future funding allocation).
- The Palmwoods Memorial Hall land is owned by the 2. Department of Natural Resources & Mines (DNRM) and managed by the Palmwoods Memorial Hall Association.





Town Square - Option 2

Scale 1:250 @ A0 ()



Perspective 1 - Town Square Area



11.

12.

15.

16.

b

W

Perspective 2 - Activation to south of Memorial Hall

Legend

- Improved pedestrian connection with steps and 1.
- all-abilities access ramp
- Pedestrian crossing facilities 2.
- 3. Traffic calming rumble strips 4
- Outdoor dining areas to heritage shops 5.
 - Activation to southern edge of Memorial Hall Potential future hall information centre
- 6. 7. Family friendly grassed picnic area
- Shaded seating areas with mix of clear trunk trees 8.
- and Piccabeen Palms to retain views 9. Pergola / climbing plants with opportunity for heritage interpretation / public art
- 10. Flexible space / seating area / lookout point

- Connect open space with Memorial Clock
- Potential beautification to existing toilet block
- Potential future toilet block relocation 13. 14.
 - Car parking areas
 - Retain current informal car parking Potential future car parking and pedestrian connection
- 17. Potential link to future development and Station Masters House
 - Bicycle racks
 - Wayfinding signage
 - Integrated art opportunity
 - Local heritage opportunity

29 Draft Public Domain Masterplan

Design differences - Option 2

- 6m wide activated space to south of Memorial Hall (offset from existing building edge)
- Formal design layout
- Curved wall alignment to pedestrian ramp
- Low cost design option to Anzac Memorial (potential mid level terrace)



Town Square Activation - Cross Sections



Town Square - Option 1 Normal daily function

 \bigcirc

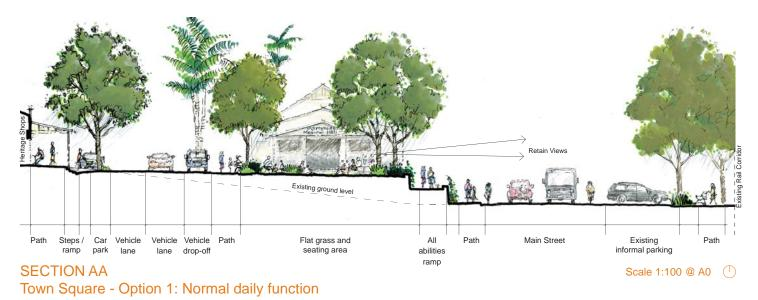


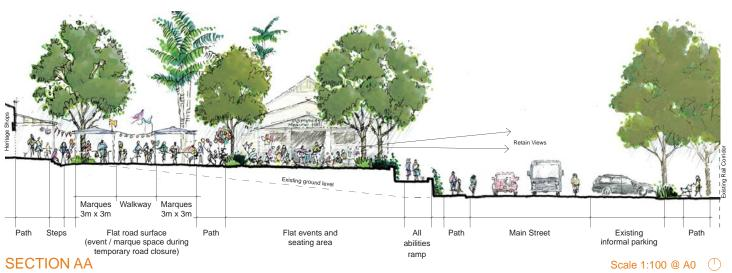
Town Square - Option 1 \bigcirc Event space during temporary road closure















ELEVATION BB Anzac Memorial - Existing



ELEVATION BB Anzac Memorial - Option 1

Note:

The Anzac Memorial is managed by the Palmwoods and District RSL and the Palmwoods Memorial Hall Association.



Existing Anzac Memorial

Scale 1:100 @ A0 ()

Scale 1:100 @ A0 ()



The Town Square is designed to be a vibrant and flexible space for community driven events and activation. Flexible spaces allow for temporary and pop-up uses that invite open-ended interactions, spontaneity, exploration, discovery and connection.

Street activation / tourism potential

Town Square events such as markets, festivals or outdoor cinema can promote the visitor and tourism potential of Palmwoods. The diverse people and culture, country town atmosphere, heritage character and sustainable lifestyle can create a point of difference as a key destination and gateway to the hinterland.

Pop-up events - '7 Senses' example

The 7 Senses Street Day is a national event to demonstrate the importance of sensory engagement in daily life. Streets can be places that engage our 7 senses and in doing so create healthier and happier communities that include people of all abilities and wellness, and cultivate activity and play. Opportunity exists to hold similar pop-up events within the Town Square (refer to website www.7senses.org.au).

Flexible seating

During street events flexible seating areas can provide opportunities to invite conversations, build relationships between adults and children; children and children; and adults and adults. Street activation / tourism potential (during temporary road closure)









Pop-up events - '7 Senses' example (during temporary road closure)















(durir



Flexible seating (during temporary road closure)











(Page left intentionally blank)

