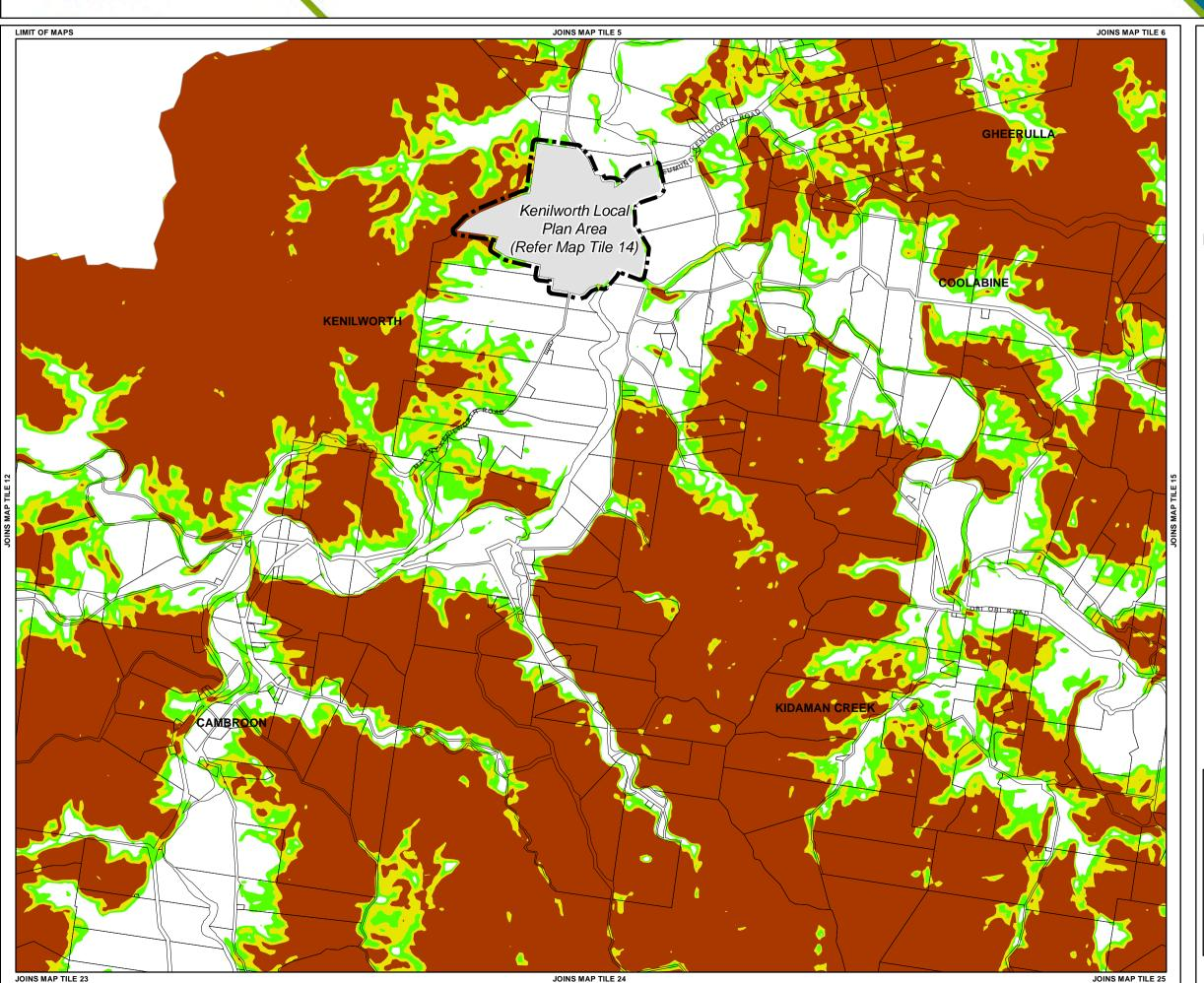
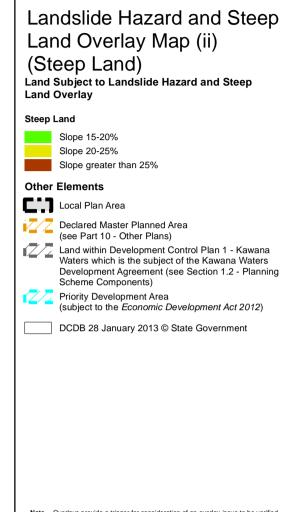


Sunshine Coast Planning Scheme 2014



Landslide Hazard and Steep Land Overlay Map (ii)



Note — Overlays provide a trigger for consideration of an overlay issue to be verified by further on-site investigations.

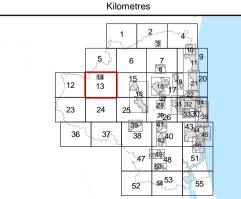
Note — In certain circumstances pre-existing development approvals may override the operation of an overlay.

Disclaimer

While every care is taken to ensure the accuracy of this product, neither the Sunshine Coast Regional Council nor the State of Queensland makes any representations or warranties about its accuracy, reliability, completeness or suitability for any particular purpose and discalaims all responsibility and all liability (including without limitation, liability in negligence) for all expenses, losses, damages (including indirect or consequential damage) and costs that may occur as a result of the product being inaccurate or incomplete in any way or for any reason.

entric Datum of Australia 1994 (GDA94)

Approx Scale @ A3 1:40,000



Overlay Map OVM 13J(ii)