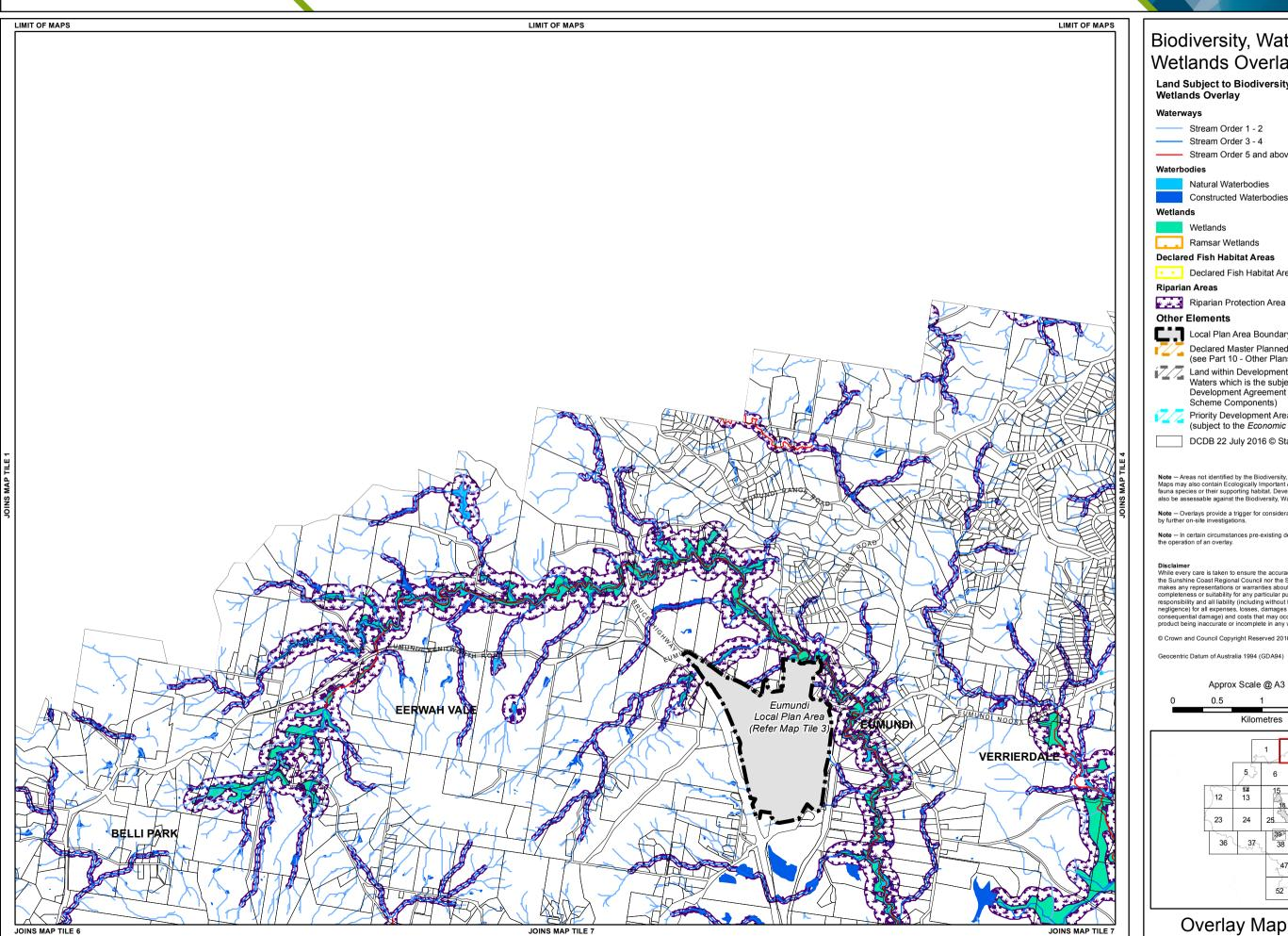


# Sunshine Coast Planning Scheme 2014



## Biodiversity, Waterways and Wetlands Overlay Map (ii)

Land Subject to Biodiversity, Waterways and

Stream Order 1 - 2

Stream Order 3 - 4

Stream Order 5 and above

Natural Waterbodies

Constructed Waterbodies

Ramsar Wetlands

### **Declared Fish Habitat Areas**

Declared Fish Habitat Area

### Riparian Areas

**Other Elements** 

Local Plan Area Boundary

Declared Master Planned Area (see Part 10 - Other Plans)

Land within Development Control Plan 1 - Kawana Waters which is the subject of the Kawana Waters Development Agreement (see Section 1.2 - Planning

Scheme Components) Priority Development Area

(subject to the *Economic Development Act 2012*) DCDB 22 July 2016 © State Government

Note — Areas not identified by the Biodiversity, Waterways and Wetlands Overlay Maps may also contain Ecologically Important Areas, rare or threatened flora and fauna species or their supporting habitat. Development occurring in such areas will also be assessable against the Biodiversity, Waterways and Wetlands Overlay Code.

Note — Overlays provide a trigger for consideration of an overlay issue to be verified by further on-site investigations.


 $\label{eq:Note-ln} \textbf{Note} - \text{ln certain circumstances pre-existing development approvals may override the operation of an overlay.}$ 

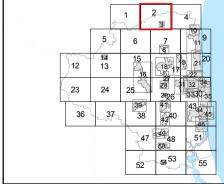
Disclaimer

While every care is taken to ensure the accuracy of this product, neither the Sunshine Coast Regional Council nor the State of Queensland makes any representations or warranties about its accuracy, reliability, completeness or suitability for any particular purpose and disclaims all responsibility and all liability (including without limitation, liability in negligence) for all expenses, losses, damages (including indirect or consequential damage) and costs that may occur as a result of the product being inaccurate or incomplete in any way or for any reason.

© Crown and Council Copyright Reserved 2016

Geocentric Datum of Australia 1994 (GDA94)





Overlay Map OVM2C(ii)