

3.0 Place Making Themes



Connecting the Community - Active Transport Network









Scale 1:1000 @ A0 ()

Masterplan Objectives

Connecting the community is key objective of the Masterplan, with this chapter identifying potential future active and sustainable transport networks. These plans show current and potential future access networks for all-ability pedestrians, mobility scooters, bicycles, public transport, vehicles and parking to decrease the dependence on private vehicles and encourage a modal shift where possible.

Provision of active transport networks such as walking and cycling contain multi-layered community benefits including improved town centre vibrancy, healthy lifestyles and contribution to the overall sustainability of the region.

Associated Strategies

- Sustainable Transport Strategy 2011-2031
- Active Transport Plan 2011-2031

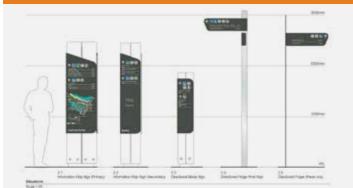
Design Response

	Local Centre Zone (as per Planning Scheme 2014)
	Primary Active Street Frontage (as per Planning Scheme 2014)
	Community Facilities Zone (as per Planning Scheme 2014)
	Open Space Network
NN	Future Town Square
11111	Potential formal zebra pedestrian crossing
\leftrightarrow	Potential informal pedestrian crossing facilities (pedestrian refuges, kerb build-outs, ramps)
«·· »	Pedestrian / cycle linkage
«···	Potential future pedestrian through-block connection
	On-road cycle facilities
b	Bicycle Racks
	Railway Station
	Bus Stop
	Toilet Place Making Palmwoods

Connecting the Community - Wayfinding & Pedestrian Signage



3.1







Scale 1:1000 @ A0 ()

Design Response

- Pedestrian / cycle linkage **<··>**
- Potential future pedestrian through-**{**... block connection
 - Major Arrival Points
 - **Decision Points**
 - Informations Signs
- \diamond

Ð

Direction Signs

Illuminated Sign (Power Required)

Pictograms



NOTE: Images show Council's Regional Wayfinding Signage Suite 2 - Timber and Aluminium. Refer to Chapter 5.0 Character Palettes for investigation into sign types that reflect the character of Palmwoods.




Connecting the Community - Vehicle Circulation



3.1









Scale 1:1000 @ A0 ()

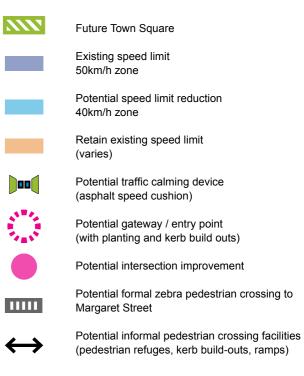
Masterplan Objectives

The Masterplan has identified improvements for traffic calming, vehicle navigation, circulation and safety with the aim of capturing and servicing potential visitors. The community has identified a strong desire to reduce vehicle speed limits along Margaret Street with improved formal and informal pedestrian facilities.

Associated Strategies

Sustainable Transport Strategy 2011-2031

Design Response





Connecting the Community - Vehicle Parking









Scale 1:1000 @ A0 ()

Masterplan Objectives

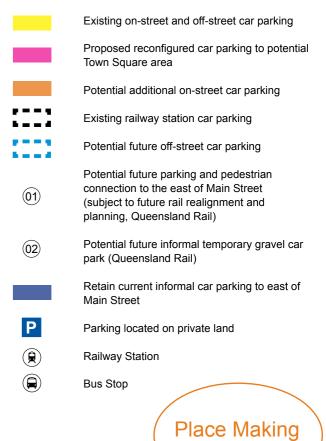
Vehicle parking management is fundamental to an integrated transport network. A car parking plan has identified existing and potential future on-street and off-street car parking opportunities.

Car parking change management plan:

Potential signage and village car parking pamphlet to increase awareness of all public and private car parking opportunities.

- Promote business owners and staff to park away from priority car parks.
- Review car parking designations and durations in town and install parking signage accordingly.
- Identify potential future public land for offstreet car parking.
- Community to encourage car parking change management actions.
- Negotiate with Queensland Rail (QR) regarding potential future car parking opportunities to east of the existing rail alignment.

Design Response



Palmwoods

Local heritage places / Vibrant and diverse community and culture









Scale 1:1000 @ A0 ()

Masterplan Objectives

The Masterplan identifies the local heritage places within Palmwoods, and seeks to support a vibrant and activated town centre with diverse community culture.

Potential future Town Square

The Masterplan responds to the community's strong desire for a new Town Square to be developed as the 'civic heart' of Palmwoods. The Town Square would provide a vibrant community hub park and flexible space for events and activation.

Stories of Palmwoods

Council completed a series of interviews with residents for compilation of the 'Stories of Palmwoods'. These stories have been used to inform the Masterplan and may guide future themes for a public art brief and possible interpretive projects.

Community Networks

- · Local business and property owners
- · Local papers, websites and social media
- Palmwoods Progress Association
- Palmwoods Memorial Hall Association
- Palmwoods Living History Society
- Palmwoods and District RSL
- Palmwoods Bowls Club Inc
- Palmwoods/Woombye Lions Club Inc

Associated Strategies

- Community Events and Celebrations
 Strategy 2010
- Festival Season Strategy 2010-2015
- Public Art Policy 2011
- Youth Strategy 2010-2015
- Open Space Strategy 2011

Design Response

h	

- Town Square Civic Heart
- Community event space
- Local Centre Zones
- Diverse activity and community culture
- Local heritage place
- Local heritage opportunity
 Potential heritage walk (funding opportunities to be identified)

a

Integrated public art opportunities

Natural environment and sustainable living



Scale 1:1000 @ A0 ()

3.3

Masterplan Objectives

The Masterplan aims to support Palmwoods as a sustainable Local Activity Centre. The community has a strong interest in promoting the town as a precinct for sustainability, creativity and local produce. Council's CommunityHub provides an online networking portal to promote events and existing programs such as:

- Living Smart Palmwoods (Council event)
- Caring for your bushland (Council program)

Local organisations / initiatives

- Lifestyle cafés, local produce, retail and holistic therapies
- Compass Institute Inc
- Palmwoods.net.au

Existing marketing initiatives for promotion of the regions fresh food:

- 'Seasons of the Sun'
- 'Local Harvest'
- Sunshine Coast Destinations
- Hinterlandtourism.com.au

Associated Strategies

- Biodiversity Strategy 2010
- Waterways & Coastal Management Strategy 2011
- Open Space Strategy 2011
- Recreation Trail Plan 2012
- Rural Futures Strategy 2013

Design Response

	Open space areas
	Character and native vegetation areas
	Opportunity to strengthen wildlife corridor through street tree planting
01)	Potential future Town Square to support local community sustainable initiatives and events
02	Potential future open space area located to north of CWA Hall (existing road reserve)
03	Protection of significant character trees
04)	Potential stormwater drainage improvements with future rail re-alignment
e	Environmental opportunity
	Waterway / Stream