PROJECT BACKGROUND

Four Big Ideas

- 1. The Healthy Thriving Place
- 2. An International Focus
- 3. Reclaiming Mooloolaba
- 4. The Resort Heart of the Coast

In November 2012 a 'big ideas' workshop was held involving members from the community, council and professional urban design organisations with a goal of generating ideas for the future of Mooloolaba without any limitations. Four 'big ideas' emerged for Mooloolaba...





Three Key Opportunities

- 1. The Foreshore
- 2. Green Links
- 3. The Wharf Site

The four 'big ideas' can be refined into three key opportunities for Mooloolaba that we would like your feedback on – but we also want to hear your other great ideas!

Principles

These three 'key opportunities' have been translated into the following guiding principles for your feedback:

- Create the future direction for Mooloolaba to become an outstanding tourist & residential locality
- Develop exciting parks and entertainment spaces
- Create better pedestrian walkways and cycle links
- Reinvigorate older areas
- Improve the transport network and parking

Have your say today!

Place Making Master Plan

August/September 2015



THE FORESHORE

open space

- An internationally recognised world class destination
- A people oriented place
- Engage with the waters edge in a green manner
- Create significant a public gathering space
- Promote vibrant events and outdoor night life
- Integrate sustainable outcomes
- Enhanced tourist and recreation amenity
- Quiet places to escape









ww.architectureau.com, Christopher Frederick Jones

What do you think of these ideas?



family focus









- Incorporate water play
- Swimming lagoon
- Ocean pool
- An iconic play space
- Integrate with dunal landform



great walk

- Explore Mooloolaba's natural assets; headland, rock pools and beach
- Cater for cycling, jogging, fitness and exercise
- New vantage points and photo opportunities including a sculptural footbridge around headland
- Diverse natural and built beach edges
- A string of waterside destinations for art, culture and meeting















GREEN LINKS

activity & connections

- Pedestrian focused laneway linking the beach and canal waterfronts
- Link future light rail to the Esplanade
- Establish subtropical gardens and streets
- An urban coastal village as an alternative experience to the Esplanade
- Highly activated public plaza and laneways













subtropical design









- Sunshine Coast vernacular design
- Climate responsive 'green' architecture
- Lush subtropical planting
- Indoor / outdoor built form
- Water sensitive urban design



diversity of uses

- Residential, resort and retail
- Opportunities for smaller scale creative businesses
- Retail and dining laneways
- Publicly accessible pocket parks and courtyard gardens
- Pop up kiosks and food trucks on the street
- Integrated multistory public car park integrated within and screened by attractive development







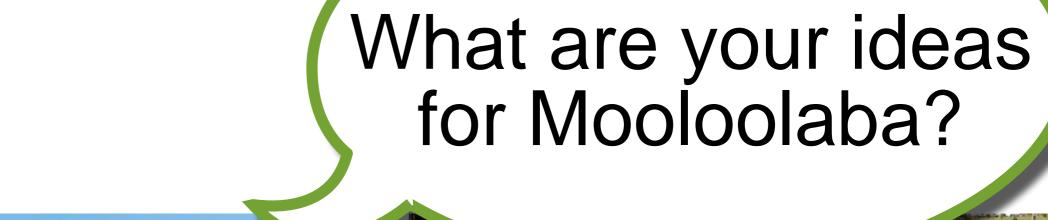




WHARF

waters edge

- Wide waterfront timber wharf promenade
- Incorporation of 'green' landscape character linking to beach front and riverside parklands
- Architectural lighting for night time activation
- Terraced edge interface to enhance access to water views
- Water touch points
- Fishing opportunities










diversity of uses







- Leisure and tourism focus
- Marina expansion
- Over water dining opportunities
- Enhanced tour boat visitor experience
- Residential / resort opportunity
- Integrated public car parking
- Night life core well lit and safe
- Pop up cultural event opportunities

access & activation

- Central pedestrian spine linking back towards the beach
- New street connection
- River as an outdoor stage
- Water transport opportunity (e.g. ferries)
- Cruise Ship passenger gateway to Mooloolaba
- Integrated waterfront dining overlooking the marina
- Interactive music and light shows on the water







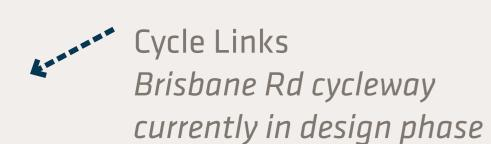




OPPORTUNITIES & CHALLENGES



Current Council Projects & Studies





Brisbane Road Widening (4-lane upgrade)

Currently in design phase



Brisbane Road Car Park Site

Three Key Opportunities

'The Foreshore'

A wide, continuous waterfront pedestrian and cycle promenade that takes in Mooloolaba's greatest natural assets via a string of community, cultural and event destinations

'Green Links'

North-south active pedestrian connections linking beach and canal waterfronts via a new coastal urban village and future light rail

'The Wharf'
A vibrant leisure and tourism focused precinct by day and by night

• • Active links

Waterfront promenade

lconic 'cliff to beach' walk

Family activity zone
(such as water play, swimming lagoon and ocean pool)

Gateway arrival node

Event hub

Development core

