#### 7.2.22 Nambour local plan code

### 7.2.22.1 Application

- (1) This code applies to assessable development:-
  - (a) within the Nambour local plan area as shown on Map ZM18 contained within Schedule 2 (Mapping); and
  - (b) identified as requiring assessment against the Nambour local plan code by the tables of assessment in **Part 5 (Tables of assessment)**.
- (2) The following provisions of the code are assessment benchmarks for applicable assessable development:-
  - (a) section 7.2.22.3 (Purpose and overall outcomes);
  - (b) Table 7.2.22.4.1 (Performance outcomes and acceptable outcomes for assessable development); and
  - (c) Figure 7.2.22A (Nambour local plan elements).

#### 7.2.22.2 Context and setting

This section is extrinsic material under section 15 of the *Statutory Instruments Act 1992* and is intended to assist in the interpretation of the Nambour local plan code.

The Nambour local plan area is located in the central hinterland of the Sunshine Coast on the North Coast Rail Line and west of the Bruce Highway. The local plan area takes in the town centre and surrounding urban areas of Nambour, which is the largest rural town on the Sunshine Coast. The local plan area has a land area of approximately 1,990 hectares.

The local plan area has a picturesque setting, framed by surrounding hills and hillside vegetation. The local plan area itself is characterised by variable topography with steeper slopes around the margins of the area and undulating land in the central parts. Petrie Creek, Paynter Creek, Whalleys Creek and Tuckers Creek are the main waterways that traverse the local plan area, with central parts of the local plan area, including the fringes of the town centre, being subject to periodic flooding.

Areas of significant riparian vegetation, open space and natural bushland are contained within the local plan area, with Petrie Creek and tributaries providing an important ecological and open space spine. Bushland parks such as Koala Park and Cilento Bushland Conservation Reserve contain high quality remnant vegetation and contribute to the visually attractive setting of Nambour. Nambour also enjoys significant vistas to the Blackall Range in the west and east along the Petrie Creek floodplain to the coast.

Nambour serves an important role as a major regional activity centre providing higher order retail, employment and service needs of its resident population and surrounding hinterland areas, including the nearby rural towns of Woombye, Palmwoods, Montville, Mapleton and Yandina.

These services are mainly provided by the traditional town centre of Nambour focused around Currie Street and Howard Street. A number of smaller local business centres provide for the convenience needs of residential neighbourhoods within the local plan area.

The local plan area also accommodates industrial uses and development, including established industrial estates located in and around Windsor Road, Daniel Street and Rigby Street. The north-eastern corner of the local plan area, focused around the Bruce Highway/Bli Bli Road interchange, includes large extractive industry operations as well as major municipal uses including a regional waste management facility and wastewater treatment plant.

A range of State and Commonwealth Government services are provided in the town and Nambour is also the centre of local government administration for the Sunshine Coast Council. Nambour is also the main regional hub for health and medical services on the Sunshine Coast accommodating two major hospitals, being Nambour General Hospital and the Nambour Selangor Private Hospital. The local plan area contains a range of educational facilities, including a number of primary and secondary schools as well as the Sunshine Coast Institute of TAFE, which is one of the key centres for learning in the region.



A range of cultural and sport and recreation facilities are also located in the local plan area, including the Nambour Civic Centre, police citizens youth club, indoor sports centre, Nambour Showgrounds and numerous other clubs and societies that provide a valuable community focus for the surrounding hinterland and the wider Sunshine Coast.

Nambour provides a mix of residential types to meet community needs, including several retirement communities. However, housing remains predominantly detached in character. Significant consolidation and redevelopment opportunities are available in the local plan area, particularly within walking distance to the town centre and railway station. The older residential parts of the local plan area contain pockets of character housing in the traditional Queensland style. Consolidation is intended to be undertaken in a manner which is sympathetic to the established character of these areas, including the retention of existing character buildings within the development design.

The main north-south road access through the local plan area is via Nambour Connection Road. Bli Bli Road and Petrie Creek Road provide the main road connections between the local plan area and the coastal urban area to the east. Nambour-Mapleton Road provides the main road connection between the local plan area and rural towns and communities to the west. The Bruce Highway passes through the north-eastern corner of the local plan area.

Nambour provides a key transit hub connecting the passenger rail system from Brisbane to the Sunshine Coast's public transport (bus) network. The proposed realignment and duplication of the North Coast Rail Line north to Nambour will further enhance opportunities for transit oriented development in and around the town centre.

Urban zoned land within the local plan area is connected, or has the ability to be connected, to reticulated water and sewerage.

#### 7.2.22.3 Purpose and overall outcomes

- (1) The purpose of the Nambour local plan code is to provide locally relevant planning provisions for the assessment of development within the Nambour local plan area.
- (2) The purpose of the Nambour local plan code will be achieved through the following overall outcomes:-
  - (a) Nambour is progressively developed as a major regional activity centre, providing a broad range of higher order uses and activities capable of servicing its resident population as well as surrounding rural towns, villages, rural residential and rural communities.
  - (b) Significant urban consolidation and redevelopment opportunities are provided for within Nambour, with a focus on transit oriented development in and around the town centre and railway station.
  - (c) Urban development within the Nambour local plan area is limited to land within the urban growth management boundary so as to protect and reinforce the separate identity of Nambour, provide for the efficient provision of *infrastructure* and services, avoid constrained land and protect the landscape character and productivity of surrounding rural lands.
  - (d) A broad range of higher order retail, commercial, community, cultural, health, entertainment and employment generating uses that support the role and function of Nambour as the dominant major regional activity centre for the central Sunshine Coast hinterland are provided to service the needs of Nambour and surrounding areas including Woombye, Palmwoods, Montville, Mapleton and Yandina.
  - (e) Whilst the retail and commercial functions of Nambour Town Centre will increase in scale and intensity, the town centre remains compact, with any expansion consolidated and contained to land included within the Major centre zone.
  - (f) Development in the Major centre zone provides for mixed use premises which support a vibrant day time and night time economy. Residents in the zone should expect a reasonable level of ambient noise associated with the benefits of living in a centre.
  - (g) Development in Precincts NAM LPP-1 (Nambour Special Entertainment Precinct) provides a range of business uses and entertainment activities including food and drink outlets, function facilities, bars, hotels and nightclub entertainment facilities that may operate after hours and include live or amplified music which creates a vibrant atmosphere. New and redeveloped



residential uses and entertainment venues within, and in close proximity to, the precinct are designed and operated to achieve specified noise criteria and attenuation requirements.

Note—noise criteria and attenuation requirements for development within a special entertainment precinct and buffer area are contained in **Section 9.4.3 (Nuisance code)**.

- (h) Development in Precinct NAM LPP-2 (Former Mill Site) consolidates Nambour's role as a major regional activity centre and integrates the site with the traditional town centre through a permeable pedestrian and street network. Building form and urban design on the site provides for an outwardly focussed, main street development which is sympathetic to Nambour's traditional built form and streetscape character.
- (i) The State heritage-listed Mill Houses form part of a courtyard setting for passive recreation and social interaction. The heritage significance of the Mill Houses is maintained and development provides for the retention and re-use of these buildings for business, community, cultural, entertainment and catering uses.
- (j) Development in Precinct NAM LPP-3 (Town Centre Frame) provides for mixed use development with retail business uses at a scale and intensity less than in other parts of the Major centre zone in accordance with Table 7.2.22.4.2 (Nambour local plan supplementary table of consistent uses and potentially consistent uses in the Major centre zone). Development in Precinct NAM LPP-3 also provides for low intensity, small scale industry uses where adverse amenity impacts to surrounding uses are avoided. Physical and visual accessibility from the town centre frame to Nambour's transit hub and town centre core is maximised.
- (k) Development within the Nambour Town Centre provides for visually interesting building elements which respond to and respect the established patterns of development in Nambour and are created to provide high levels of pedestrian comfort and convenience, meaningful architectural expression and interesting urban forms.
- (I) Development within the local plan area protects and retains the character areas in Nambour (Netherton Street, Lower Blackall Terrace and Magnolia Street) and buildings identified as having cultural heritage or streetscape significance as important elements of local character and identity.
- (m) Development retains key landscape character and natural environment elements and protects significant views contributing to the character and landscape setting of Nambour including the prominent vegetated hills, escarpments and ridgelines surrounding the town.
- (n) Development in Precinct NAM LPP-4 (Nambour Health Hub) provides for the consolidation of a sub-regional employment opportunity area, focussed around the Nambour General Hospital and Nambour Selangor Private Hospital. Development in the Local centre zone in the vicinity of the hospitals provides for the establishment of a range of health-related business uses and allied and compatible uses which are sympathetic to the residential amenity and character of the area in accordance with Table 7.2.22.4.3 (Nambour local plan supplementary table of consistent uses and potentially consistent uses in the Local centre zone). Development in this area does not detract from the role and function of Nambour's town centre as the key focus for office and retail activities.
- (o) Development in the Medium density residential zone provides for a mix of housing types and densities with *dwellings* that are generally of a domestic scale or are provided in small groups so as to reduce the perceived scale and mass of development relative to its surrounds.
- (p) Reconfiguring a lot in the Low density residential zone and Emerging community zone incorporates road and lot layouts which sensitively respond to site characteristics and are consistent with the established subdivision pattern of the town, characterised by regular shaped lots, grid street layout, open streetscape and mature street trees. Development occurs in an integrated manner and provides an interconnected network of roads, pedestrian and cycle paths and open space and buffering to surrounding rural lands.
- (q) Development in the Community facilities zone at Carter Road/Doolan Street Nambour (Sundale Nambour Garden Village) is master planned to ensure that development occurs in a functionally efficient and integrated manner. Development provides for a range of residential care facilities and retirement facilities complemented by a range of supporting small-scale business and community activities. Such activities do not detract from the role and function of the Nambour Town Centre as the key focus for business activities. Development provides a



transition of *building height* adjacent to Carter Road/Doolan Street to minimise amenity impacts and achieve appropriate building massing and scale relative to its surroundings. Development also contributes to the retention of the preferred built form charater for the Nambour local plan area.

- (r) Development is designed and sited to protect significant environmental and riparian areas and to sensitively respond to the physical characteristics and constraints of land in the local plan area, including flooding, steep slopes and ecologically important areas.
- (s) Development in the local plan area is supported by a network of open space to meet the needs of the local community and facilitate safe and convenient pedestrian and cycle connections to, between and around key destinations within the local plan area.
- (t) Development does not compromise or adversely impact upon the planned realignment and duplication of the North Coast Rail Line.

#### 7.2.22.4 Performance outcomes and acceptable outcomes

Table 7.2.22.4.1 Performance outcomes and acceptable outcomes for assessable development

Donform		Acceptable	Outcomes
	nance Outcomes		Outcomes
	pment in the Nambour Local Plan Area G		
PO1	Development provides for visually interesting building elements which:  (a) respond to and respect the traditional streetscape and architectural character of Nambour in terms of scale, siting, form, composition and use of materials; and  (b) facilitate high levels of pedestrian comfort, meaningful architectural expression and interesting urban forms.	AO1	No acceptable outcome provided.
PO2	Development provides for the retention and enhancement of key landscape elements including historical landmarks, significant views and vistas, existing character trees and areas of significant vegetation contributing to the character, setting and sense of place of Nambour.	AO2.1	Development provides for the retention of old stone retaining walls, historical landmarks, memorials and monuments.  Development protects and emphasises, and does not intrude upon, important view lines to the Blackall Range and other views to surrounding rural and natural areas where identified on Figure 7.2.22A (Nambour local plan elements).
		AO2.3	Development retains and protects existing mature trees and character vegetation contributing to the vegetated backdrop setting and streetscape character of the local plan area including:-  (a) riparian vegetation adjacent to Petrie Creek, Paynter Creek, Whalleys Creek, Tuckers Creek and tributaries;  (b) native vegetation areas along ridgelines and on prominent hillsides and escarpments framing the town; and  (c) other character vegetation identified on Figure 7.2.22A (Nambour local plan elements).  Note—in some circumstances, the eradication of weed species and planting of locally native species that make a comparable contribution to local character may also satisfy the Acceptable

Perform	ance Outcomes	Acceptable	Outcomes
PO3	Development provides for the retention and possible future operation of the former sugar cane train railway along the Mill Street/Howard Street route between the former mill site and the former marshalling yards off Howard Street, for the purpose of tourism, transportation, connectivity and retention of heritage values.	AO3	No acceptable outcome provided.
PO4	Development contributes to the establishment of attractive and coherent streetscapes and gateways to enhance the contemporary rural town character of, and sense of entry and arrival to, Nambour.	AO4.1	Development adjacent to a primary streetscape treatment area or identified gateway/entry point on Figure 7.2.22A (Nambour local plan elements) incorporates architectural and landscape treatments and other design elements which enhance the sense of entry and arrival to, and contemporary rural town character of, Nambour, and emphasise corner locations.
		AO4.2	Development adjacent to the gateway/entry point on Nambour Connection Road at Panorama Drive, identified on Figure 7.2.22A (Nambour local plan elements) provides for the retention and enhancement of significant views and maintains the dominance of natural features over built features in order to maintain the natural character of this gateway/entry point.
		AO4.3	Development provides for streetscape improvements which complement existing or proposed streetscape works in the local area to ensure continuity of <i>streetscapes</i> and landscape design.
			Note—Section 9.4.2 (Landscape code) sets out requirements for streetscape landscapes including entry statement landscapes.
			Note—a landscape master plan may provide further guidance regarding particular streetscape treatments in a local plan area.
			Note—streetscape materials and palettes can be referenced from the <i>Council's</i> Infrastructure and Guideline Standards for each centre as required.
PO5	Development on land with frontage to Petrie Creek, Paynter Creek, Whalleys Creek and Tuckers Creek, or on land otherwise identified as a local ecological linkage on Figure 7.2.22A (Nambour local plan elements), facilitates the provision of the local ecological linkage.	AO5	No acceptable outcome provided.  Editor's Note—Section 8.2.3 (Biodiversity, waterways and wetlands overlay code) sets out requirements for the provision of ecological linkages.
PO6	Development protects prominent hillsides, ridgelines and escarpments in the local plan area through sensitive and innovative lot layouts and building siting and design.	AO6	No acceptable outcome provided.
P07	Development improves local connectivity by providing pedestrian and cycle connections to and between key destinations including, but not limited to, those connections identified conceptually on Figure 7.2.22A	AO7	No acceptable outcome provided.

PO10	Development in the Major centre zone:-	AO10	Development in the Major centre zone:-
	(a) is sympathetic to and reinforces the		(a) respects the layout, scale and
	rural character and heritage values		character of development on
	of Nambour; (b) provides a walkable town centre		adjoining sites; (b) provides for <i>primary active street</i>
	which includes a permeable street		frontages, built to the front boundary,
	network, wide tree lined footpaths		where identified on Figure 7.2.22A
	and continuous weather protection		(Nambour local plan elements);
	for pedestrians along active or semi-		(c) provides for adaptive reuse, with
	active streetfront areas;		limited modification, of <i>local heritage</i>
	(c) creates vibrant and active streets and public spaces;		places that is sympathetic to the inherent character of the building and
	(d) maximises the physical and visual		the Nambour town centre context;
	accessibility to Nambour's transit		(d) provides for vertical and horizontal
	hub; and		building elements created through the
	(e) provides integrated and functional		visible expression of building design
	car parking and access arrangements that do not dominate		elements such as columns, doors and doorways, windows, awnings,
	the street.		doorways, windows, awnings, screens, shade structures, low relief
	uno surost.		decorative elements, parapet details
			and shadow lines;
			(e) incorporates variety in storey height,
			recessed upper levels, single and
			double storey colonnades and recesses for balconies and
			verandahs such that long unbroken
			blank wall planes with repetitive
			elements and continuous roof lines
			are avoided;
			(f) provides for buildings with <i>frontage</i> to Currie Street to incorporate:-
			(i) vertical building proportions that
			divide the building elevation into
			three (3) or more major vertical
			parts for every 20 metres of street
			frontage as identified on Figure
			7.2.22B (Typical vertical proportions along part of
			Currie Street);
			(ii) roof forms designed to diminish
			the visual impact of large floor
			t milete brothdiene en dilener (C. C. C.

Acceptable Outcomes

No acceptable outcome provided.

No acceptable outcome provided.

AO8

AO9

**Performance Outcomes** 

that:-

Coast Rail Line.

Sunshine

areas,

and Yandina.

subservient

Activity Centre; and

PO8

PO9

(Nambour local plan elements).

Development in the Major Centre Zone Generally

Development does not compromise the

provision and operation of transport

realignment and duplication of the North

Development in the Major centre zone

provides large scale and mixed uses

 (a) support Nambour's role and function as the dominant major regional activity centre for the central

Coast

only

Maroochydore Principal Regional

 (b) provide a wide range of higher order goods and services to Nambour's resident population and surrounding

including

Palmwoods, Montville, Mapleton

hinterland,

Woombye,

the

to

including the proposed

plate buildings and large flat roof forms by articulated roof designs

Perforn	nance Outcomes	Acceptable	
			(pitched or sloped) with multiple
			ridge lines and incorporating
			articulated upper facades as
			identified on Figure 7.2.22C
			(Articulated and 'fine grain'
			skyline); and
			(iii) understated colour schemes and
			low-reflective roofing and cladding
			materials;
			(g) ensures that signage is integrated
			with the building;
			(h) includes provision of landscaping,
			shaded seating and consistent and
			simple paving materials on footpaths;
			(i) provides all weather protection along
			active street frontages in the form of
			continuous cantilevered awnings
			and/or lightweight verandah
			structures with no load bearing posts
			over footpath areas in conjunction
			with mature or semi-mature shade
			trees planted along the site frontage;
			(j) provides for the continuation of
			existing laneways and pedestrian and
			cycle linkages where identified on
			Figure 7.2.22A (Nambour local plan
			elements); and
			(k) provides for on-site car parking at the
			rear or below ground level of the
			development.
PO11	Development in the Major centre zone	AO11	No acceptable outcome provided.
	facilitates pedestrian movement and		
	connectivity by providing pedestrian		
	through-block links that:-		
	(a) are located to connect key activity		
	nodes, including the Nambour		
	transit hub, and pedestrian		
	crossings of streets; (b) provide a safe alternative to the		
	` '		
	street-based movement network;		
	and (c) provide a comfortable pedestrian		
	environment in terms of access,		
	,		
	width, shelter, materials and function.		
Develo		ecinct NAM	LPP-1 (Nambour Special Entertainment
Precing			
PO12	Development in Precinct NAM LPP-1	AO12	No acceptable outcome provided.
	(Nambour Special Entertainment		·
	Precinct) identified on Local Plan Map		
	LPM18 provides for a range of		
	entertainment/catering business uses		
	and other business uses including food		
	and drink outlets, function facilities, bars,		
	hotels and nightclub entertainment		
	facilities that may operate after hours		
	and include live music which creates a		
	vibrant atmosphere.		
	Note that the second se		
	Note—noise criteria and attenuation		
	requirements for development within a special		1
	entertainment precinct and buffer area are		
Develo	entertainment precinct and buffer area are contained in Section 9.4.3 (Nuisance code).  Different in the Major Centre Zone in Precinc	ct NAM LPP-	2 (Former Mill Site)
Develo	entertainment precinct and buffer area are contained in Section 9.4.3 (Nuisance code).	ct NAM LPP-	2 (Former Mill Site)  No acceptable outcome provided.



Plan Map LPM18 provides for a proportional share of the total commercial business and retail business floor space for the Nambour town centre through the establishment of only one full line supermarket or discount department store, with a gross leasable floor area not exceeding 4,000m².  PO14 Development in Precinct NAM LPP-2 (Former Mill Site) provides for any large floor plate retail use to be located to the north of the Bury Street extension and on the western side of the Mill Lane extension identified on Figure 7.2.22A (Nambour local plan elements).  PO15 Development in Precinct NAM LPP-2 (Former Mill Site):  (a) provides for the establishment of an outwardly focused, active main street format; and (b) visually and physically integrates with the established town centre of Nambour and the State heritage-listed Mill Houses.  PO16 Development in Precinct NAM LPP-2 (Former Mill Site) provides a functional and permable street entwork that:  (a) is integrated with the street network in the Nambour Town Centres (b) is in the configuration identified on Figure 7.2.22A (Nambour local plan elements); and (c) incorporates he following road network and intersection improvements:  (b) is in the configuration identified on Figure 2.2.22A (Nambour local plan elements); and (c) incorporates he following road network and intersection improvements:  (c) the widening and extension of Mill Lane to connect to Mill Street adjacent to the Mill Street into the Former Mill Site; (ii) the extension of Bury Street and new Mill Street with the street network that in the Former Mill Site; (iii) the extension of Bury Street into the Former Mill Site; (iii) the extension of Bury Street into the Former Mill Site; (iii) the extension of Bury Street and new Mill Site; (iv) the extension of Sury Street and new Mill Site; (iv) the extension of Sury Street and new Mill Site; (iv) the extension of Sury Street and new Mill Site; (iv) the extension of Sury Street and new Mill Site; (iv) the extension of Sury Street and New Mill Site; (iv) the ext	Porform	iance Outcomes	Accentable	Outcomes
proportional share of the total commercial business and retail business floor space for the Nambour town centre through the establishment of only one full line supermarket or discount department store, with a gross leasable floor area not exceeding 4,000m².  PO14 Development in Precinct NAM LPP-2 (Former Mill Site) provides for any large floor plate retail use to be located to the north of the Bury Street extension and on the western side of the Mill Lane extension identified on Figure 7.2.22A (Nambour local plan elements).  PO16 Development in Precinct NAM LPP-2 (Former Mill Site):  (a) provides for the establishment of an outwardly focused, active main street format; and (b) visually and hysically integrates with the established flown centre of Nambour and the State heritage-listed Mill Houses.  PO16 Development in Precinct NAM LPP-2 (Former Mill Site): seewing comprises active retail business uses located an upper business was or catering business uses located an upper business uses located and poundaries and in the street bundaries and is provided adjacent to the Mill House Courtyard; (e) site interpretative features, such as public artwork, are provided; and (i) service lanes and loading beys are appropriately screened and are located adjacent to the rail line corridor in areas of least visibility.  (b) is in the configuration identified on Figure 7.2.22A (Nambour local plan elements); and (c) incorporates the following road network and intersection improvements:  (b) the widening and extension of Mill Lane to connect to Mill Street validical calipacent to the Mill Houses; (ii) the extension of Bury Street into the Former Mill Street, (iii) the extension for brown business used to the corridor in areas of least visibility in the extension of Mirchell Street into the Former Mill Street will Lane; and the Bury Street and the Bury Street and the Bury Street and the Mill Street Mill Lane; and the Bury Street and the Bury Street and the Bury Street and the Bury Street and the Mill Street Mill Lane; and the Mill	I GHUIII		Acceptable	- Gate offices
commercial business and retail business floor space for the Nambour town centre through the establishment of only one full line supermarket or discount department store, with a gross leasable floor area not exceeding 4,000m².  PO14 Poren Mill Stile) provides for any large floor plate retail use to be located to the north of the Bury Street extension and on the western side of the Mill Lane extension identified on Figure 7.2.22A  (b) visually and physically integrates with the establishment of an outwardly focused, active main street format, and (b) visually and physically integrates with the established town centre of Nambour foat plan elements).  (b) visually and physically integrates with the established town centre of Nambour and the State heritage-listed Mill Houses.  Po16 Nambour and the State heritage-listed Mill Houses.  (c) severing extends to the Bury Street and Mill Street boundaries and is provided adjacent to the Mill House Courtyard; (d) a civic space (mini plaza) is provided opposite the Mill House Courtyard; (d) civic space (mini plaza) is provided opposite the Mill House Courtyard; (e) site interpretative features, such as public artwork, are provided; and (f) service lanes and loading bays are appropriately screened and are located adjacent to the Mill Houses; (ii) is in the Nambour Town Centre; (b) is in the Configuration identified on Figure 7.2.22A (Nambour local plan elements); and (c) incorporates the following road network and intersection improvements:  (i) the widening and extension of Mill Lane to connect to Mill Street Mill Lane; and mitchell Street into the Former Mill Stile; (ii) the extension of Bury Street into the Former Mill Stile; (ii) the extension of Michell Street into the Former Mill Stile; (iv) intersection located at the Bury Street and new Mill Street Mill Lane; and the State Nambour and permanelle street.				
Foot space for the Nambour town centre through the establishment of only one full line supermarket or discount department store, with a gross leasable floor area not exceeding 4,000m².    Potton				
through the establishment of only one full line supermarket or discount department store, with a gross leasable floor area not exceeding 4,000m².  PO14  PO14  Development in Precinct NAM LPP-2 Acon provided from Figure 7.2.22A (Nambour local plan elements).  PO15  FO76  PO16  PO16  Development in Precinct NAM LPP-2 (Former Mill Site) provides for the extension identified on Figure 7.2.22A (Nambour local plan elements).  Development in Precinct NAM LPP-2 (Former Mill Site) is provided in a main street format; and (b) visually and physically integrates with the established town centre of Nambour and the State heritage-listed Mill Houses.  PO16  Development in Precinct NAM LPP-2 (Former Mill Site) is provided in a main street format; and (b) visually and the State heritage-listed Mill Houses.  (c) visually and the State heritage-listed Mill Houses is separated from the street by sleeving; (b) sleeving comprises active retail business uses located on upper building levels; (c) sleeving comprises active retail business uses located on upper building levels; (c) sleeving extends to the Bury Street and Mill Street boundaries and is provided algorate to the Mill House Courtyard; (d) a civic space (mini plaza) is provided opposite the Mill House Courtyard; (e) site interpretative features, such as public artwork, are provided; and (previce lanes and loading bays are appropriately screened and are located adjacent to the mill House courty and (i) incorporates the following road network and intersection improvements:  (i) the widening and extension of Mill Lane to connect to Mill Street Adjacent to the Mill Houses; (ii) the extension of Bury Street into the Former Mill Site; (ii) the extension of Bury Street into the Former Mill Site; (iii) the extension of Milchell Street Mill Lane; and (v) a new intersection located at the Bury Street and new Mill House the Bury Street and hill Street Mill Lane; and the Bury Street and hill Street Mill Lane; and the Bury Street and hill Street Mill Lane; and the Bury Street and hill Str				
full line supermarket or discount department store, with a gross leasable floor area not exceeding 4,000m?  PO14 Development in Precinct NAM LPP-2 (Former Mill Site) provides for any large floor plate retail use to be located to the north of the Bury Street extension and on the western side of the Mill Lane extension identified on Figure 77.2.22A (Nambour local plan elements).  (a) provides for the establishment of an outwardly focused, active main street format, and (b) visually and physically integrates with the established town centre of Nambour and the State heritage-listed Mill Houses.  (b) visually and physically integrates with the established town centre of Nambour and the State heritage-listed Mill Houses.  (c) size wing extends to the Bury Street and Mill Street boundaries and is provided adjacent to the Mill House Courtyard; (e) site interpretative features, such as public artwork, are provided; and (f) service lanes and loading beys are appropriately screened and are located adjacent to the mill line corridor in areas of least visibility.  PO16 Development in Precinct NAM LPP-2 (Former Mill Site) provided; and (f) service lanes and loading beys are appropriately screened and are located adjacent to the mill line corridor in areas of least visibility.  PO16 Development in Precinct NAM LPP-2 (Former Mill Site) provides a functional and permeable street network that: (a) is integrated with the street network in the Nambour Town Centre; (b) is in the configuration identified on Figure 7.2.22A (Nambour local plan elements); and (c) incorporates the following road network and intersection improvements: (i) the widening and extension of Mill Lane to connect to Mill Street adjacent to the Mill Houses; (ii) the extension of Bury Street into the Former Mill Site; (iv) intersections upgraded at Mill Street Mill Lane; and (v) a new intersection located at the Bury Street and new Mill street with the Part of the Mill Lane; and the Bury Street and new Mill street mild new Mill street mild new Mill street mild new				
PO14   Development in Precinct NAM LPP-2   A015   Former Mill Site) provides for an and exeception 4,000m².				
PO14   Development in Precinct NAM LPP-2 (Former Mill Site) provides and control resident of Nambour and the State heritage listed Mill Houses.				
PO14   Development in Precinct NAM LPP-2 (Former Mill Site) provides for any large floor plate retail use to be located to the north of the Bury Street extension and on the western side of the Mill Lane extension identified on Figure 7.2.22A (Nambour local plan elements).  PO15   Development in Precinct NAM LPP-2 (Former Mill Site) focused, active main street format; and (b) visually and physically integrates with the established town centre of Nambour and the State heritage-listed Mill Houses.    Po15   Development in Precinct Name of Amatour and the State heritage-listed Mill Houses.   Development in Precinct Name of Nambour and the State heritage-listed Mill Houses.   Development in Precinct Name of Nambour and the State heritage-listed Mill Street boundaries and is provided adjacent to the Mill House Courtyard; (d) a civic space (mini plaza) is provided opposite the Mill House Courtyard; (e) site interpretative features, such as public artwork, are provided; and service lanes and loading bays are appropriately screened and are located adjacent to the rail ling formation identified on Figure 7.2.22A (Nambour local plan elements); and (c) incorporates the following road network and intersection improvements:  (i) the widening and extension of Mill Lane to connect to Mill Street adjacent to the Mill Houses; (ii) the extension of Milchell Street into the Former Mill Site; (iii) the extension of Milchell Street into the Former Mill Site; (iii) the extension of Milchell Street into the Former Mill Site; (iv) intersection supgraded at Mill Street Amero Mill Street into the Former Mill Site; (iv) intersection located at the Bury Street and new Mill Indian Mill Street Mill Street Mill Lane; and Will Street Mill Street Mill Lane; and Will Street Mill S				
(Former Mill Site) provides for any large floor plate retail use to be located to the north of the Bury Street extension and on the western side of the Mill Lane extension identified on Figure 7.2.22A (Nambour local plan elements).  P015  (Po16 (Former Mill Site):  (a) provides for the establishment of an outwardly focused, active main street format; and (b) visually and physically integrates with the established town centre of Nambour and the State heritage-listed Mill Houses.  (b) visually and physically integrates with the established town centre of Nambour and the State heritage-listed Mill Houses.  (c) sleeving comprises active retail use is separated from the street by sleeving; (b) sleeving comprises active retail use is reproved adjacent to the Mill House Courtyard; (d) a civic space (mini plaza) is provided opposite the Mill House Courtyard; (e) site interpretative features, such as public artwork, are provided; and (f) service lanes and loading bays are appropriately screened and are located adjacent to the rail line.  P016 (Former Mill Site) provides a functional and permeable street network that:  (a) is integrated with the street network in the Nambour Town Centre; (b) is in the configuration identified on Figure 7.2.22A (Nambour local plan elements); and (c) incorporates the following road network and intersection improvements:  (i) the widening and extension of Mill Lane to connect to Mill Site; (ii) the extension of Bury Street into the Former Mill Site; (iii) the extension of Mirchell Street into the Former Mill Site; (iv) intersections upgraded at Mill Street Mill Lane; and (v) a new intersection located at the Bury Street and new Mill Intersection in the Former Mill Site; (iv) intersection located at the Bury Street and new Mill Intersection located at the Bury Street and new Mill Intersection in the Former Mill Site; (iv) intersection located at the Bury Street and new Mill Intersection located at the Bury Street and new Mill Intersection Intersection Intersection Intersection Intersection I	PO14		AO14	No acceptable outcome provided.
floor plate retail use to be located to the north of the Bury Street extension and on the western side of the Mill Lane extension identified on Figure 7.2.22A (Nambour local plan elements).  PO15  PO16  PO17  Development in Precinct NAM LPP-2 (Former Mill Site):  (a) provides for the establishment of an othwardly focused, active main street format; and (b) visually and physically integrates with the established town centre of Nambour and the State heritage-listed Mill Houses.  Bold Houses.  PO16  PO16  Development in Precinct NAM LPP-2 (Former Mill Site) is provided in a main street configuration and ensures that:  (a) a issue a state of the street possibility integrates with the established town centre of Nambour and the State heritage-listed Mill Houses.  (b) visually and physically integrates with the established town centre of Nambour and the State heritage-listed Mill Street boundaries and its provided adjacent to the Mill House Courtyard;  (c) sleeving extends to the Bury Street and Mill Street boundaries and is provided adjacent to the Mill House Courtyard;  (d) a civic space (mini plaza) is provided opposite the Mill House Courtyard;  (e) site interpretative features, such as public artwork, are provided; and (f) service lanes and loading bays are appropriately screened and are located adjacent to the rail line corridor in areas of least visibility.  PO16  PO16  Development in Precinct NAM LPP-2 (Former Mill Site) provides a functional and permeable street network that:  (a) is integrated with the street network in the Nambour Town Centre;  (b) is in the configuration identified on Figure 7.2.22A (Nambour local plan elements); and (c) incorporates the following road network and intersection improvements:  (i) the extension of Bury Street into the Former Mill Site;  (ii) the extension of Mitchell Street into the Former Mill Site;  (iv) intersections upgraded at Mill Street into the Former Mill Site;  (iv) intersection located at the Bury Street and new Mill interpretation to the Mill Lane; and (v) a new			71011	The deceptable editerne provided.
north of the Bury Street extension and on the western side of the Mill Lane extension identified on Figure 7.2.22A (Nambour local plan elements).  P015  (a) provides for the establishment of an outwardly focused, active main street format; and (b) visually and physically integrates with the established town centre of Nambour and the State heritage-listed Mill Houses.  (b) visually and physically integrates with the established town centre of Nambour and the State heritage-listed Mill Houses.  (c) sleeving extends to the Bury Street and Mill Street boundaries and is provided adjacent to the Mill House Courtyard; (e) site interpretative features, such as public artwork, are provided; and service lanes and loading bays are appropriately screened and are located adjacent to the rail line corridor in areas of least visibility.  P016  P016  Development in Precinct NAM LPP-2 (Former Mill Site) provides a functional and permeable street network that: (a) is integrated with the street network in the Nambour Town Centre; (b) is in the configuration identified on Figure 7.2.22A (Nambour local plan elements); and (c) incorporates the following road network and intersection improvements:  (i) the widening and extension of Mill Lane to connect to Mill Street into the Former Mill Site; (ii) the extension of Mitchell Street into the Former Mill Site; (iii) the extension of Mitchell Street into the Former Mill Site; (iv) intersections upgraded at Mill Street Mill Lane; and (v) a new intersection located at the Bury Street and new Mill Street with the Street Mill Lane; and (v) a new intersection located at the Bury Street and new Mill street with the Street Mill Lane; and (v) a new intersection located at the Bury Street and new Mill street with the Street Mill Lane; and (v) a new intersection located at the Bury Street and new Mill street with the Street Mill Lane; and (v) a new intersection located at the Bury Street and new Mill street with the Street Mill Lane; and (v) a new intersection located at the Bury Street and new Mi				
on the western side of the Mill Lane extension identified on Figure 7.2.22A (Nambour local plan elements).  Pots (Former Mill Site):  (a) provides for the establishment of an outwardly focused, active main street format; and (b) visually and physically integrates with the established town centre of Nambour and the State heritage-listed Mill Houses.  (b) visually and physically integrates with the established town centre of Nambour and the State heritage-listed Mill Houses.  (c) sleeving extends to the Bury Street and Mill Street boundaries and is provided adjacent to the Mill House Courtyard; (d) a civic space (mini plaza) is provided opposite the Mill House Courtyard; (e) site interpretative features, such as public artwork, are provided; and (f) service lanes and loading bays are appropriately screened and are located adjacent to the rail line corridor in areas of least visibility.  Pote (Former Mill Site) provides a functional and permeable street network that: (a) is integrated with the street network in the Nambour Town Centre; (b) is in the configuration identified on Figure 7.2.22A (Nambour local plan elements); and (c) incorporates the following road network and intersection improvements: (i) the extension of Bury Street into the Former Mill Site; (iii) the extension of Milk Lane and Mitchell Street/Mill Lane; and (v) a new intersection located at the Bury Street and new Mill				
extension identified on Figure 7.2.22A (Nambour local plan elements).  Po15  Development in Precinct NAM LPP-2 (Former Mill Site):  (a) provides for the establishment of an outwardly focused, active main street format; and (b) visually and physically integrates with the established town centre of Nambour and the State heritage-listed Mill Houses.  (b) visually and physically integrates with the established town centre of Nambour and the State heritage-listed Mill Houses.  (c) sleeving extends to the Bury Street and Mill Street boundaries and is provided adjacent to the Mill House Courtyard; (e) site integrately estends to the Bury Street and Mill Street boundaries and is provided adjacent to the Mill House Courtyard; (e) site integrated with the street network and permeable street network that:  (a) is integrated with the street network in the Nambour Town Centre; (b) is in the configuration identified on Figure 7.2.22A (Nambour local plan elements); and (c) incorporates the following road network and intersection improvements:  (i) the widening and extension of Mill Lane to connect to Mill Street into the Former Mill Site; (iii) the extension of Bury Street into the Former Mill Site; (iii) intersections upgraded at Mill Street into the Former Mill Site; (iv) intersections upgraded at Mill Street into the Former Mill Site; (iv) intersections upgraded at Mill Street into the Former Mill Street Mill Lane and Mitchell Street Mill Lane and Mitchell Street Mill Lane and Miltchell Street Mill Lane and Miltchell Street Mill Alexand Nill Mill Mill Mill Mill Mill Mill Mill				
Nambour local plan elements .				
PO15 Development in Precinct NAM LPP-2 (Former Mill Site):  (a) provides for the establishment of an outwardly focused, active main street format; and  (b) visually and physically integrates with the established town centre of Nambour and the State heritage-listed Mill Houses.  (b) visually and physically integrates with the established town centre of Nambour and the State heritage-listed Mill Houses.  (c) listed Mill Houses.  (d) visually and physically integrates with the established town centre of Nambour and the State heritage-listed Mill Houses uses or catering business uses located at ground level with residential uses and commercial business uses located on upper building levels; (d) a civic space (mini plaza) is provided opposite the Mill House Courtyard; (e) site interpretative features, such as public artwork, are provided; and (f) service lanes and loading bays are appropriately screened and are located adjacent to the rail line corridor in areas of least visibility.  PO16  Development in Precinct NAM LPP-2 (Former Mill Site) provides a functional and permeable street network that: (a) is integrated with the street network in the Nambour Town Centre; (b) is in the configuration identified on Figure 7.2.22A (Nambour local plan elements); and (c) incorporates the following road network and intersection improvements: (i) the widening and extension of Mill Lane to connect to Mill Street into the Former Mill Site; (ii) the extension of Bury Street into the Former Mill Site; (iii) the extension of Mitchell Street into the Former Mill Site; (iv) intersections upgraded at Mill Street Mill Lane, and Mitchell Street/Mill Lane and Mitchell Street/Mill Lane and mel Mill Mill Street Mill Lane and Mitchell Street/Mill L				
(Former Mill Site):  (a) provides for the establishment of an outwardly focused, active main street format; and (b) visually and physically integrates with the established town centre of Nambour and the State heritage-listed Mill Houses.  (b) visually and physically integrates with the established town centre of Nambour and the State heritage-listed Mill Houses.  (c) is every ground level with residential uses and commercial business uses located on upper building levels; (d) a civic space (mini plaza) is provided adjacent to the Mill House Courtyard; (e) site interpretative features, such as public artwork, are provided; and off service lanes and loading bays are appropriately screened and are located adjacent to the rail line corridor in areas of least visibility.  PO16 Development in Precinct NAM LPP-2 [Former Mill Site) provides a functional and permeable street network that: (a) is integrated with the street network in the Nambour Town Centre; (b) is in the configuration identified on Figure 7.2.22A (Nambour local plan elements); and (c) incorporates the following road network and intersection improvements:- (i) the widening and extension of Mill Lane to connect to Mill Street adjacent to the Mill Houses; (ii) the extension of Bury Street into the Former Mill Site; (iv) intersections upgraded at Mill Street/Mill Lane and Mitchell Street/Mill Lane; and (v) a new intersection located at the Bury Street and new Mill	PO15		AO15	Development in Precinct NAM LPP-2
(a) provides for the establishment of an outwardly focused, active main street format; and (b) visually and physically integrates with the established town centre of Nambour and the State heritage-listed Mill Houses.  (b) Visually and physically integrates with the established town centre of Nambour and the State heritage-listed Mill Houses.  (c) sleeving comprises active retail uses in separated from the street by sleeving; (b) sleeving comprises active retail uses and commercial business uses located on upper building levels; (c) sleeving extends to the Bury Street and Mill Street boundaries and is provided adjacent to the Mill House Courtyard; (e) site interpretative features, such as public artwork, are provided; and (f) service lanes and loading bays are appropriately screened and are located adjacent to the rail line corridor in areas of least visibility.  PO16 Development in Precinct NAM LPP-2 (Former Mill Site) provides a functional and permeable street network that: (a) is integrated with the street network in the Nambour Town Centre; (b) is in the configuration identified on Figure 7.2.22A (Nambour local plan elements); and (c) incorporates the following road network and intersection improvements: (i) the extension of Bury Street into the Former Mill Site; (ii) the extension of Mitchell Street into the Former Mill Site; (iii) the extension of Mitchell Street into the Former Mill Site; (iv) intersections upgraded at Mill Street/Mill Lane and Mitchell Street/Mill Lane and M				
street format; and (b) visually and physically integrates with the established town centre of Nambour and the State heritage-listed Mill Houses.    Separated from the street by sleeving; (b) sleeving comprises active retail business uses or catering business uses located at ground level with residential uses and commercial business uses located on upper building levels; (c) sleeving extends to the Bury Street and Mill Street boundaries and is provided adjacent to the Mill House Courtyard; (e) site interpretative features, such as public artwork, are provided; and (f) service lanes and loading bays are appropriately screened and are occated adjacent to the rail line corridor in areas of least visibility.    Potential				
(b) visually and physically integrates with the established town centre of Nambour and the State heritage-listed Mill Houses.  (c) sleeving extends to the Bury Street and Mill Street boundaries and is provided adjacent to the Mill House Courtyard; (d) a civic space (mini plaza) is provided opposite the Mill House Courtyard; (e) site interpretative features, such as public artwork, are provided; and (f) service lanes and loading bays are appropriately screened and are located adjacent to the rail line corridor in areas elleast visibility.  PO16 Development in Precinct NAM LPP-2 (Former Mill Site) provides a functional and permeable street network that:  (a) is integrated with the street network in the Nambour Town Centre; (b) is in the configuration identified on Figure 7.2.22A (Nambour local plan elements); and (c) incorporates the following road network and intersection improvements:  (i) the widening and extension of Mill Lane to connect to Mill Street adjacent to the Mill Houses; (ii) the extension of Bury Street into the Former Mill Site; (iii) the extension of Mitchell Street into the Former Mill Site; (iv) intersections upgraded at Mill Street/Mill Lane; and (v) a new intersection located at the Bury Street and new Mill		outwardly focused, active main		(a) any large floor plate retail use is
(b) visually and physically integrates with the established town centre of Nambour and the State heritage-listed Mill Houses.  (c) sleeving extends to the Bury Street and Mill Street boundaries and is provided adjacent to the Mill House Courtyard; (d) a civic space (mini plaza) is provided opposite the Mill House Courtyard; (e) site interpretative features, such as public artwork, are provided; and (f) service lanes and loading bays are appropriately screened and are located adjacent to the rail line corridor in areas elleast visibility.  PO16 Development in Precinct NAM LPP-2 (Former Mill Site) provides a functional and permeable street network that:  (a) is integrated with the street network in the Nambour Town Centre; (b) is in the configuration identified on Figure 7.2.22A (Nambour local plan elements); and (c) incorporates the following road network and intersection improvements:  (i) the widening and extension of Mill Lane to connect to Mill Street adjacent to the Mill Houses; (ii) the extension of Bury Street into the Former Mill Site; (iii) the extension of Mitchell Street into the Former Mill Site; (iv) intersections upgraded at Mill Street/Mill Lane; and (v) a new intersection located at the Bury Street and new Mill		street format; and		separated from the street by sleeving;
with the established town centre of Nambour and the State heritage-listed Mill Houses.    State   Stat		(b) visually and physically integrates		
Isted Mill Houses.  Isted Mill Houses.  Isted Mill Houses.  Iresidential uses and commercial business uses located on upper building levels;  (c) sleeving extends to the Bury Street and Mill Street boundaries and is provided adjacent to the Mill House Courtyard;  (d) a civic space (mini plaza) is provided opposite the Mill House Courtyard;  (e) site interpretative features, such as public artwork, are provided; and  (f) service lanes and loading bays are appropriately screened and are located adjacent to the rail line corridor in areas of least visibility.  PO16  PO16  Development in Precinct NAM LPP-2 (Former Mill Site) provides a functional and permeable street network that:  (a) is integrated with the street network in the Nambour Town Centre;  (b) is in the configuration identified on Figure 7.2.22A (Nambour local plan elements); and  (c) incorporates the following road network and intersection improvements:-  (i) the widening and extension of Mill Lane to connect to Mill Street adjacent to the Mill Houses;  (ii) the extension of Bury Street into the Former Mill Site;  (iii) the extension of Milchell Street into the Former Mill Site;  (iv) intersections upgraded at Mill Street/Mill Lane and Mitchell Street/Mill Lane; and  (v) a new intersection located at the Bury Street and new Mill				
Isted Mill Houses.  Isted Mill Houses.  Isted Mill Houses.  Iresidential uses and commercial business uses located on upper building levels;  (c) sleeving extends to the Bury Street and Mill Street boundaries and is provided adjacent to the Mill House Courtyard;  (d) a civic space (mini plaza) is provided opposite the Mill House Courtyard;  (e) site interpretative features, such as public artwork, are provided; and  (f) service lanes and loading bays are appropriately screened and are located adjacent to the rail line corridor in areas of least visibility.  PO16  PO16  Development in Precinct NAM LPP-2 (Former Mill Site) provides a functional and permeable street network that:  (a) is integrated with the street network in the Nambour Town Centre;  (b) is in the configuration identified on Figure 7.2.22A (Nambour local plan elements); and  (c) incorporates the following road network and intersection improvements:-  (i) the widening and extension of Mill Lane to connect to Mill Street adjacent to the Mill Houses;  (ii) the extension of Bury Street into the Former Mill Site;  (iii) the extension of Milchell Street into the Former Mill Site;  (iv) intersections upgraded at Mill Street/Mill Lane and Mitchell Street/Mill Lane; and  (v) a new intersection located at the Bury Street and new Mill		Nambour and the State heritage-		uses located at ground level with
building levels; (c) sleeving extends to the Bury Street and Mill Street boundaries and is provided adjacent to the Mill House Courtyard; (d) a civic space (mini plaza) is provided opposite the Mill House Courtyard; (e) site interpretative features, such as public artwork, are provided; and (f) service lanes and loading bays are appropriately screened and are located adjacent to the rail line corridor in areas of least visibility.  PO16  Development in Precinct NAM LPP-2 (Former Mill Site) provides a functional and permeable street network that: (a) is integrated with the street network in the Nambour Town Centre; (b) is in the configuration identified on Figure 7.2.22A (Nambour local plan elements); and (c) incorporates the following road network and intersection improvements:- (i) the widening and extension of Mill Lane to connect to Mill Street adjacent to the Mill Houses; (ii) the extension of Bury Street into the Former Mill Site; (iii) the extension of Mitchell Street into the Former Mill Site; (iv) intersections upgraded at Mill Street/Mill Lane and Mitchell Street/Mill Lane; and (v) a new intersection located at the Bury Street and new Mill				
(c) sleeving extends to the Bury Street and Mill Street boundaries and is provided adjacent to the Mill House Courtyard; (d) a civic space (mini plaza) is provided opposite the Mill House Courtyard; (e) site interpretative features, such as public artwork, are provided; and (f) service lanes and loading bays are appropriately screened and are located adjacent to the rail line corridor in areas of least visibility.  PO16 Development in Precinct NAM LPP-2 (Former Mill Site) provides a functional and permeable street network that: (a) is integrated with the street network in the Nambour Town Centre; (b) is in the configuration identified on Figure 7.2.22A (Nambour local plan elements); and (c) incorporates the following road network and intersection improvements: (i) the widening and extension of Mill Lane to connect to Mill Street adjacent to the Mill Houses; (ii) the extension of Bury Street into the Former Mill Site; (iii) the extension of Mitchell Street into the Former Mill Site; (iv) intersections upgraded at Mill Street/Mill Lane; and (v) a new intersection located at the Bury Street and new Mill				business uses located on upper
and Mill Street boundaries and is provided adjacent to the Mill House Courtyard;  (d) a civic space (mini plaza) is provided opposite the Mill House Courtyard;  (e) site interpretative features, such as public artwork, are provided; and (f) service lanes and loading bays are appropriately screened and are located adjacent to the rail line corridor in areas of least visibility.  PO16 Development in Precinct NAM LPP-2 (Former Mill Site) provides a functional and permeable street network that:  (a) is integrated with the street network in the Nambour Town Centre;  (b) is in the configuration identified on Figure 7.2.22A (Nambour local plan elements); and  (c) incorporates the following road network and intersection improvements:-  (i) the widening and extension of Mill Street adjacent to the Mill Houses;  (ii) the extension of Bury Street into the Former Mill Site;  (iii) the extension of Mitchell Street into the Former Mill Site;  (iv) intersections upgraded at Mill Street/Mill Lane and Mitchell Street/Mill Lane; and  (v) a new intersection located at the Bury Street and new Mill				
provided adjacent to the Mill House Courtyard; (d) a civic space (mini plaza) is provided opposite the Mill House Courtyard; (e) site interpretative features, such as public artwork, are provided; and (f) service lanes and loading bays are appropriately screened and are located adjacent to the rail line corridor in areas of least visibility.  PO16 Development in Precinct NAM LPP-2 (Former Mill Site) provides a functional and permeable street network that: (a) is integrated with the street network in the Nambour Town Centre; (b) is in the configuration identified on Figure 7.2.22A (Nambour local plan elements); and (c) incorporates the following road network and intersection improvements: (i) the widening and extension of Mill Lane to connect to Mill Street adjacent to the Mill Houses; (ii) the extension of Bury Street into the Former Mill Site; (iii) the extension of Mitchell Street into the Former Mill Site; (iv) intersections upgraded at Mill Street/Mill Lane; and Mitchell Street/Mill Lane; and Mitchell Street/Mill Lane; and (v) a new intersection located at the Bury Street and new Mill				(c) sleeving extends to the Bury Street
Courtyard; (d) a civic space (mini plaza) is provided opposite the Mill House Courtyard; (e) site interpretative features, such as public artwork, are provided; and (f) service lanes and loading bays are appropriately screened and are located adjacent to the rail line corridor in areas of least visibility.  PO16  Development in Precinct NAM LPP-2 (Former Mill Site) provides a functional and permeable street network that: (a) is integrated with the street network in the Nambour Town Centre; (b) is in the configuration identified on Figure 7.2.22A (Nambour local plan elements); and (c) incorporates the following road network and intersection improvements:- (i) the widening and extension of Mill Lane to connect to Mill Street adjacent to the Mill Houses; (ii) the extension of Bury Street into the Former Mill Site; (iii) the extension of Mitchell Street into the Former Mill Site; (iv) intersections upgraded at Mill Street/Mill Lane and Mitchell Street/Mill Lane; and (v) a new intersection located at the Bury Street and new Mill				
(d) a civic space (mini plaza) is provided opposite the Mill Houses Courtyard; (e) site interpretative features, such as public artwork, are provided; and (f) service lanes and loading bays are appropriately screened and are located adjacent to the rail line corridor in areas of least visibility.  PO16  Development in Precinct NAM LPP-2 (Former Mill Site) provides a functional and permeable street network that: (a) is integrated with the street network in the Nambour Town Centre; (b) is in the configuration identified on Figure 7.2.22A (Nambour local plan elements); and (c) incorporates the following road network and intersection improvements:- (i) the widening and extension of Mill Lane to connect to Mill Street adjacent to the Mill Houses; (ii) the extension of Bury Street into the Former Mill Site; (iii) the extension of Mitchell Street into the Former Mill Site; (iv) intersections upgraded at Mill Street/Mill Lane; and (v) a new intersection located at the Bury Street and new Mill				provided adjacent to the Mill House
poposite the Mill House Courtyard; (e) site interpretative features, such as public artwork, are provided; and (f) service lanes and loading bays are appropriately screened and are located adjacent to the rail line corridor in areas of least visibility.  PO16  Development in Precinct NAM LPP-2 (Former Mill Site) provides a functional and permeable street network that: (a) is integrated with the street network in the Nambour Town Centre; (b) is in the configuration identified on Figure 7.2.22A (Nambour local plan elements); and (c) incorporates the following road network and intersection improvements:- (i) the widening and extension of Mill Street adjacent to the Mill Houses; (ii) the extension of Bury Street into the Former Mill Site; (iii) the extension of Mitchell Street into the Former Mill Site; (iv) intersections upgraded at Mill Street/Mill Lane; and (v) a new intersection located at the Bury Street and new Mill				
(e) site interpretative features, such as public artwork, are provided; and (f) service lanes and loading bays are appropriately screened and are located adjacent to the rail line corridor in areas of least visibility.  PO16 Development in Precinct NAM LPP-2 (Former Mill Site) provides a functional and permeable street network that:  (a) is integrated with the street network in the Nambour Town Centre; (b) is in the configuration identified on Figure 7.2.22A (Nambour local plan elements); and (c) incorporates the following road network and intersection improvements:  (i) the widening and extension of Mill Lane to connect to Mill Street adjacent to the Mill Houses; (ii) the extension of Bury Street into the Former Mill Site; (iii) the extension of Mitchell Street into the Former Mill Site; (iv) intersections upgraded at Mill Street/Mill Lane; and (v) a new intersection located at the Bury Street and new Mill				(d) a civic space (mini plaza) is provided
public artwork, are provided; and (f) service lanes and loading bays are appropriately screened and are located adjacent to the rail line corridor in areas of least visibility.  PO16  Development in Precinct NAM LPP-2 (Former Mill Site) provides a functional and permeable street network that:- (a) is integrated with the street network in the Nambour Town Centre; (b) is in the configuration identified on Figure 7.2.22A (Nambour local plan elements); and (c) incorporates the following road network and intersection improvements:- (i) the widening and extension of Mill Lane to connect to Mill Street adjacent to the Mill Houses; (ii) the extension of Bury Street into the Former Mill Site; (iii) the extension of Mitchell Street into the Former Mill Site; (iv) intersections upgraded at Mill Street/Mill Lane; and (v) a new intersection located at the Bury Street and new Mill				opposite the Mill House Courtyard;
PO16 Development in Precinct NAM LPP-2 (Former Mill Site) provides a functional and permeable street network that:-  (a) is integrated with the street network in the Nambour Town Centre;  (b) is in the configuration identified on Figure 7.2.22A (Nambour local plan elements); and  (c) incorporates the following road network and intersection improvements:-  (i) the widening and extension of Mill Lane to connect to Mill Street adjacent to the Mill Houses;  (ii) the extension of Bury Street into the Former Mill Site;  (iii) the extension of Mitchell Street into the Former Mill Site;  (iv) intersections upgraded at Mill Street/Mill Lane and Mitchell Street/Mill Lane; and (v) a new intersection located at the Bury Street and new Mill				
PO16 Development in Precinct NAM LPP-2 (Former Mill Site) provides a functional and permeable street network that:- (a) is integrated with the street network in the Nambour Town Centre; (b) is in the configuration identified on Figure 7.2.22A (Nambour local plan elements); and (c) incorporates the following road network and intersection improvements:- (i) the widening and extension of Mill Lane to connect to Mill Street adjacent to the Mill Houses; (ii) the extension of Bury Street into the Former Mill Site; (iii) the extension upgraded at Mill Street/Mill Lane and Mitchell Street/Mill Lane; and (v) a new intersection located at the Bury Street and new Mill				public artwork, are provided; and
PO16 Development in Precinct NAM LPP-2 (Former Mill Site) provides a functional and permeable street network that:- (a) is integrated with the street network in the Nambour Town Centre; (b) is in the configuration identified on Figure 7.2.22A (Nambour local plan elements); and (c) incorporates the following road network and intersection improvements:- (i) the widening and extension of Mill Lane to connect to Mill Street adjacent to the Mill Houses; (ii) the extension of Bury Street into the Former Mill Site; (iii) the extension of Mitchell Street into the Former Mill Site; (iv) intersections upgraded at Mill Street/Mill Lane and Mitchell Street/Mill Lane; and (v) a new intersection located at the Bury Street and new Mill				(f) service lanes and loading bays are
PO16 Development in Precinct NAM LPP-2 (Former Mill Site) provides a functional and permeable street network that:  (a) is integrated with the street network in the Nambour Town Centre; (b) is in the configuration identified on Figure 7.2.22A (Nambour local plan elements); and (c) incorporates the following road network and intersection improvements:- (i) the widening and extension of Mill Lane to connect to Mill Street adjacent to the Mill Houses; (ii) the extension of Bury Street into the Former Mill Site; (iii) the extension of Mitchell Street into the Former Mill Site; (iv) intersections upgraded at Mill Street/Mill Lane and Mitchell Street/Mill Lane; and (v) a new intersection located at the Bury Street and new Mill				
PO16 Development in Precinct NAM LPP-2 (Former Mill Site) provides a functional and permeable street network that:-  (a) is integrated with the street network in the Nambour Town Centre;  (b) is in the configuration identified on Figure 7.2.22A (Nambour local plan elements); and  (c) incorporates the following road network and intersection improvements:-  (i) the widening and extension of Mill Lane to connect to Mill Street adjacent to the Mill Houses;  (ii) the extension of Bury Street into the Former Mill Site;  (iii) the extension of Mitchell Street into the Former Mill Site;  (iv) intersections upgraded at Mill Street/Mill Lane and Mitchell Street/Mill Lane; and  (v) a new intersection located at the Bury Street and new Mill				
(Former Mill Site) provides a functional and permeable street network that:-  (a) is integrated with the street network in the Nambour Town Centre;  (b) is in the configuration identified on Figure 7.2.22A (Nambour local plan elements); and  (c) incorporates the following road network and intersection improvements:-  (i) the widening and extension of Mill Lane to connect to Mill Street adjacent to the Mill Houses;  (ii) the extension of Bury Street into the Former Mill Site;  (iii) the extension of Mitchell Street into the Former Mill Site;  (iv) intersections upgraded at Mill Street/Mill Lane and Mitchell Street/Mill Lane; and  (v) a new intersection located at the Bury Street and new Mill				
and permeable street network that:-  (a) is integrated with the street network in the Nambour Town Centre;  (b) is in the configuration identified on Figure 7.2.22A (Nambour local plan elements); and  (c) incorporates the following road network and intersection improvements:-  (i) the widening and extension of Mill Lane to connect to Mill Street adjacent to the Mill Houses;  (ii) the extension of Bury Street into the Former Mill Site;  (iii) the extension of Mitchell Street into the Former Mill Site;  (iv) intersections upgraded at Mill Street/Mill Lane and Mitchell Street/Mill Lane; and  (v) a new intersection located at the Bury Street and new Mill	PO16		AO16	No acceptable outcome provided.
(a) is integrated with the street network in the Nambour Town Centre; (b) is in the configuration identified on Figure 7.2.22A (Nambour local plan elements); and (c) incorporates the following road network and intersection improvements:- (i) the widening and extension of Mill Lane to connect to Mill Street adjacent to the Mill Houses; (ii) the extension of Bury Street into the Former Mill Site; (iii) the extension of Mitchell Street into the Former Mill Site; (iv) intersections upgraded at Mill Street/Mill Lane; and (v) a new intersection located at the Bury Street and new Mill				
in the Nambour Town Centre; (b) is in the configuration identified on Figure 7.2.22A (Nambour local plan elements); and (c) incorporates the following road network and intersection improvements:- (i) the widening and extension of Mill Lane to connect to Mill Street adjacent to the Mill Houses; (ii) the extension of Bury Street into the Former Mill Site; (iii) the extension of Mitchell Street into the Former Mill Site; (iv) intersections upgraded at Mill Street/Mill Lane; and (v) a new intersection located at the Bury Street and new Mill				
(b) is in the configuration identified on Figure 7.2.22A (Nambour local plan elements); and (c) incorporates the following road network and intersection improvements:- (i) the widening and extension of Mill Lane to connect to Mill Street adjacent to the Mill Houses; (ii) the extension of Bury Street into the Former Mill Site; (iii) the extension of Mitchell Street into the Former Mill Site; (iv) intersections upgraded at Mill Street/Mill Lane and Mitchell Street/Mill Lane; and (v) a new intersection located at the Bury Street and new Mill		(a) is integrated with the street network		
Figure 7.2.22A (Nambour local plan elements); and  (c) incorporates the following road network and intersection improvements:-  (i) the widening and extension of Mill Lane to connect to Mill Street adjacent to the Mill Houses;  (ii) the extension of Bury Street into the Former Mill Site;  (iii) the extension of Mitchell Street into the Former Mill Site;  (iv) intersections upgraded at Mill Street/Mill Lane and Mitchell Street/Mill Lane; and  (v) a new intersection located at the Bury Street and new Mill				
plan elements); and (c) incorporates the following road network and intersection improvements:- (i) the widening and extension of Mill Lane to connect to Mill Street adjacent to the Mill Houses; (ii) the extension of Bury Street into the Former Mill Site; (iii) the extension of Mitchell Street into the Former Mill Site; (iv) intersections upgraded at Mill Street/Mill Lane and Mitchell Street/Mill Lane; and (v) a new intersection located at the Bury Street and new Mill				
(c) incorporates the following road network and intersection improvements:-  (i) the widening and extension of Mill Lane to connect to Mill Street adjacent to the Mill Houses;  (ii) the extension of Bury Street into the Former Mill Site;  (iii) the extension of Mitchell Street into the Former Mill Site;  (iv) intersections upgraded at Mill Street/Mill Lane and Mitchell Street/Mill Lane; and  (v) a new intersection located at the Bury Street and new Mill				
network and intersection improvements:-  (i) the widening and extension of Mill Lane to connect to Mill Street adjacent to the Mill Houses;  (ii) the extension of Bury Street into the Former Mill Site;  (iii) the extension of Mitchell Street into the Former Mill Site;  (iv) intersections upgraded at Mill Street/Mill Lane and Mitchell Street/Mill Lane; and  (v) a new intersection located at the Bury Street and new Mill				
improvements:-  (i) the widening and extension of Mill Lane to connect to Mill Street adjacent to the Mill Houses;  (ii) the extension of Bury Street into the Former Mill Site;  (iii) the extension of Mitchell Street into the Former Mill Site;  (iv) intersections upgraded at Mill Street/Mill Lane and Mitchell Street/Mill Lane; and  (v) a new intersection located at the Bury Street and new Mill				
(i) the widening and extension of Mill Lane to connect to Mill Street adjacent to the Mill Houses; (ii) the extension of Bury Street into the Former Mill Site; (iii) the extension of Mitchell Street into the Former Mill Site; (iv) intersections upgraded at Mill Street/Mill Lane and Mitchell Street/Mill Lane; and (v) a new intersection located at the Bury Street and new Mill				
Mill Lane to connect to Mill Street adjacent to the Mill Houses;  (ii) the extension of Bury Street into the Former Mill Site;  (iii) the extension of Mitchell Street into the Former Mill Site;  (iv) intersections upgraded at Mill Street/Mill Lane and Mitchell Street/Mill Lane; and  (v) a new intersection located at the Bury Street and new Mill				
Street adjacent to the Mill Houses;  (ii) the extension of Bury Street into the Former Mill Site;  (iii) the extension of Mitchell Street into the Former Mill Site;  (iv) intersections upgraded at Mill Street/Mill Lane and Mitchell Street/Mill Lane; and  (v) a new intersection located at the Bury Street and new Mill				
Houses;  (ii) the extension of Bury Street into the Former Mill Site;  (iii) the extension of Mitchell Street into the Former Mill Site;  (iv) intersections upgraded at Mill Street/Mill Lane and Mitchell Street/Mill Lane; and  (v) a new intersection located at the Bury Street and new Mill				
(ii) the extension of Bury Street into the Former Mill Site; (iii) the extension of Mitchell Street into the Former Mill Site; (iv) intersections upgraded at Mill Street/Mill Lane and Mitchell Street/Mill Lane; and (v) a new intersection located at the Bury Street and new Mill				
into the Former Mill Site;  (iii) the extension of Mitchell Street into the Former Mill Site;  (iv) intersections upgraded at Mill Street/Mill Lane and Mitchell Street/Mill Lane; and  (v) a new intersection located at the Bury Street and new Mill				
(iii) the extension of Mitchell Street into the Former Mill Site; (iv) intersections upgraded at Mill Street/Mill Lane and Mitchell Street/Mill Lane; and (v) a new intersection located at the Bury Street and new Mill				
into the Former Mill Site; (iv) intersections upgraded at Mill Street/Mill Lane and Mitchell Street/Mill Lane; and (v) a new intersection located at the Bury Street and new Mill				
(iv) intersections upgraded at Mill Street/Mill Lane and Mitchell Street/Mill Lane; and (v) a new intersection located at the Bury Street and new Mill		• •		
Street/Mill Lane and Mitchell Street/Mill Lane; and (v) a new intersection located at the Bury Street and new Mill				
Street/Mill Lane; and (v) a new intersection located at the Bury Street and new Mill				
(v) a new intersection located at the Bury Street and new Mill				
the Bury Street and new Mill		·		
		• •		
Lane extension.		Lane extension.		
PO17 Development in Precinct NAM LPP-2 AO17 Development in Precinct NAM LPP-2	PO17		AO17	Development in Precinct NAM LPP-2
(Former Mill Site) ensures that the State (Former Mill Site) provides for the				
		heritage listed Mill Houses:-		establishment of a 'Mill Houses Courtyard'
horitago listod Mill Houses		nemage listed Mill Houses:-		establishment of a Willi Houses Courtyard

Dorfores	vanas Outaamas	A a a a mta bla	Outcomes
Perform	ance Outcomes	Acceptable	
	<ul> <li>(a) are sensitively reused for a range of business, community and cultural activities; and</li> </ul>		that:- (a) is in the location identified on Figure 7.2.22A (Nambour local plan
	(b) form part of a courtyard setting for passive recreation and social interaction as part of the overall redevelopment of the Former Mill Site.		elements);  (b) is designed and constructed in accordance with a detailed master plan; and  (c) provides for the following:- (i) adaptive reuse of the buildings for a range of business and community activities that are sympathetic with cultural heritage values;  (ii) soft and hard landscaped surfaces that provide a public 'courtyard' as an outdoor focus for the activities in the Mill Houses;  (iii) retention of mature vegetation; (iv) shelter over the space that includes a mix of vegetation and roofed structures;  (v) reinforced pedestrian connections to the commercial activities in the Nambour Town Centre;  (vi) public art works and signage elements that celebrate the Mill Houses' heritage values;  (vii) public accessibility at all times; (viii) clear sight lines and visibility corridors to the Mill Houses; and (ix) compliance with disability access and CPTED principles and standards.
PO18	Development in Precinct NAM LPP-2 (Former Mill Site) on or adjacent to the 'Mill House Courtyard':-  (a) clearly displays its physical relationship to the Mill Houses and the Mill Houses Courtyard; and  (b) enhances the heritage values	AO18	No acceptable outcome provided.
	associated with the Mill House Courtyard through its use, form and function.		
Develor	oment in the Major Centre Zone in Precin	ct NAM LPP-	3 (Town Centre Frame)
PO19	Development in the Major centre zone in Precinct NAM LPP-3 (Town Centre Frame) identified on Local Plan Map LPM18 provides for:-  (a) mixed use development that incorporates medium to high density residential uses;  (b) a range of commercial and entertainment/catering business uses;  (c) retail business uses at a scale and	AO19	No acceptable outcome provided.
PO20	<ul> <li>(c) retail business uses at a scale and intensity less than in other parts of the Major centre zone;</li> <li>(d) showrooms; and</li> <li>(e) low intensity and small scale industry uses, provided that there are no adverse amenity impacts on surrounding uses.</li> <li>Development in the Major centre zone in</li> </ul>	AO20	No acceptable outcome provided.
	Precinct NAM LPP-3 (Town Centre		

Dorform	vanes Outsemes	Acceptable	Outcomes
renorm	ance Outcomes  Frame) identified on Local Plan Map	Acceptable	Outcomes
	LPM18 provides for:-		
	(a) a use listed as a consistent use in		
	Column 1 of Table 7.2.22.4.2		
	(Nambour local plan		
	supplementary table of		
	consistent uses and potentially		
	consistent uses in the Major		
	centre zone) to occur in the		
	precinct; and		
	(b) a use listed as a potentially		
	consistent use in Column 2 of <b>Table</b>		
	7.2.22.4.2 to occur in the precinct		
	only where further assessment has		
	determined that the use is		
	appropriate in the precinct having		
	regard to such matters as its		
	location, nature, scale and intensity.		
	Note—a use not listed in Table 7.2.22.4.2 is		
	an inconsistent use and is not intended to		
	occur in the Major centre zone in Precinct NAM LPP-3.		
	TYZNYI EL 1 °J.		
	Note—consistent and potentially consistent		
	uses for other areas within the Major centre		
	zone at Nambour are identified in Part 6		
	(Zone codes) in Table 6.2.6.2.1 (Consistent		
	uses and potentially consistent uses in the Major centre zone).		
PO21	Development in that part of Precinct	AO21	No acceptable outcome provided.
1 521	NAM LPP-3 (Town Centre Frame)	7021	140 doooptable outcome provided.
	centred on Price Street:-		
	(a) maximises the physical and visual		
	accessibility to the transit hub and		
	town centre core retail area; and		
	(b) does not inhibit, prevent or delay the		
	provision and delivery of the North		
	Coast Rail Line corridor upgrade		
	and transit hub.		
	pment in the Local Centre Zone in Precinc		
PO22	Development in the Local centre zone in	AO22	No acceptable outcome provided.
	Precinct NAM LPP-4 (Nambour Health		
	Hub) identified on Local Plan Precinct		
	Map LPM18:-		
	(a) contributes to the creation of a		
	cluster of health-related business		
	uses which complement the nearby		
	hospital uses;		
	<ul><li>(b) provides for a limited range of other business and community activities</li></ul>		
	which provide a service to the		
	health-related uses and residential		
	uses in the immediate area; and		
	(c) has an intensity and scale which		
	does not detract from the role and		
	function of the Nambour Town		
	Centre as the key focus for <i>office</i>		
	and retail activities.		
PO23	Development in the Local centre zone in	AO23	No acceptable outcome provided.
	Precinct NAM LPP-4 (Nambour Health		
	Hub) identified on Local Plan Map		
	LPM18 provides for:-		
	(a) a use listed as a consistent use in		
	Column 1 of <b>Table 7.2.22.4.3</b>		
	(Nambour local plan		
Ì	supplementary table of		

Perform	nance Outcomes	Acceptable	Outcomes
	consistent uses and potentially	•	
	consistent uses in the Local		
	centre zone) to occur in the precinct; and		
	(b) a use listed as a potentially		
	consistent use in Column 2 of <b>Table</b>		
	7.2.22.4.3 to occur in the precinct		
	only where further assessment has		
	determined that the use is		
	appropriate in the precinct having regard to such matters as its		
	location, nature, scale and intensity.		
	, , , , , , , , , , , , , , , , , , , ,		
	Note—a use not listed in <b>Table 7.2.22.4.3</b> is		
	an inconsistent use and is not intended to occur in the Local centre zone in Precinct		
	NAM LPP-4.		
	Note—consistent and potentially consistent		
	uses for other areas within the Local centre		
	zone at Nambour are identified in Part 6		
	(Zone codes) in Table 6.2.8.2.1 (Consistent uses and potentially consistent uses in the		
	Local centre zone).		
PO24	Development in the Local centre zone in	AO24.1	Development provides for the retention
	Precinct NAM LPP-4 (Nambour Health		and adaptive re-use of existing residential
	Hub):- (a) is sympathetic to the traditional built		buildings, with limited external modification.
	form and <i>streetscape</i> character of		modification.
	residential development and		OR
	identified character areas in the		
	locality;		New buildings are sited and designed to
	(b) provides an attractive streetfront address:		be of an appearance and scale that is sympathetic to existing residential
	(c) provides a high level of accessibility		development in the locality.
	and permeability for pedestrians;		dovelopment in the locality.
	and	AO24.2	Development provides for business uses
	(d) provides an integrated approach to		to address the street with attractive
	the provision of on-site car parking and the management of car parking		buildings and landscaping established along frontages to Blackall Terrace,
	demand in a manner which does not		Nambour-Mapleton Road, and Hospital
	dominate the street.		Road.
		AO24.3	Development provides for safe, efficient and legible pedestrian access to the
			hospitals and associated medical and
			related uses in the locality.
			·
		AO24.4	Development provides for on-site car
			parking areas to be located behind, under or at one side of buildings such that
			parking areas do not dominate the street
			or interfere with the continuity of the
			streetscape.
		4004.5	Barratan mand is an also to the state of the
		AO24.5	Development is undertaken in accordance with a car parking and public transport
			management plan which identifies how
			the operational needs of the development
			are to be met through a combination of
			travel modes such that there is a
			reduction in demand for on-site car
			parking.
		AO24.6	Where located in a character area
			identified on a Heritage and character
			areas overlay map, development provides

Performa	nce Outcomes	Acceptable	Outcomes
			for shared access driveways between
			sites where there is restricted access
			within one site to gain rear access.
Developn	nent in the Medium Density Residential	Zone	, , , , , , , , , , , , , , , , , , ,
(	Development in the Medium density residential zone:-  (a) provides for the establishment of medium density housing compatible with a rural town setting;  (b) is sympathetic to and respects the character of established residential areas and identified character areas;  (c) is of a domestic scale that does not dominate the streetscape and is compatible with surrounding development;	AO25	Development in the Medium density residential zone:-  (a) provides buildings which have the appearance of one or more individual buildings on the site with each building being of a dwelling house scale;  (b) where located within an identified character area identified on a Heritage and character areas overlay map:-  (i) provides for the retention and adaptive re-use of existing
	d) provides for building form that reflects the traditional Queensland style; e) contributes positively to local streetscape character; f) provides for generous open space to be maintained between buildings to preserve a predominantly open feel; g) provides for on-site car parking to be located and designed such that it does not dominate the streetscape; and h) avoids constrained land.		residential buildings, with limited external modification;  (ii) provides for shared access driveways between sites where there is restricted access within one site to gain rear access;  (c) provides for building form which reflects the traditional Queensland style with the use of timber, pitched roofs, roof overhangs, prominent entry treatments, subdued colours and non-reflective materials;  (d) incorporates verandah to at least 40% of the front facade length;  (e) provides good pedestrian and cycle connectivity to the town centre;  (f) provides for on-site car parking to be located at the rear of buildings and separated into discrete areas so that it does not dominate the streetscape; and  (g) avoids land subject to constraints.
	nent in the Low Density Residential Zon		
	Reconfiguring a lot within the Low	AO26	Reconfiguring a lot in the Low density
	density residential zone:  (a) is designed to sensitively respond to site characteristics and avoids significant scarring of the landscape;  (b) is compatible with the predominant landscape character of its location and setting; and  (c) provides for an interconnected system of local roads, pedestrian, cycle and open space links with adjoining land.		residential zone:-  (a) provides for a subdivision layout which minimises the extent of cut and fill required to accommodate new lots and roads;  (b) avoids or minimises vegetation clearing;  (c) provides street trees and landscaping which complements nearby bushland, contributing to the re-forestation of the hillsides and riparian corridors and softening the visual impact of urban development; and  (d) incorporates an interconnected internal road system, pedestrian, cycle and open space links including where identified on Figure 7.2.22A (Nambour local plan elements).
Developn	nent in the Emerging Community Zone		
PO27 [	Development in the Emerging community zone contributes to the creation of high quality, attractive, environmentally responsible and sustainable residential neighbourhoods which:-	AO27	No acceptable outcome provided.



Perform	ance Outcomes	Acceptable	Outcomes
	(a) are designed to sensitively respond		
	to site characteristics and avoids		
	significant scarring of the		
	landscape;		
	(b) are integrated with and connect to		
	established residential development		
	to the north and the east;		
	(c) have legible and permeable local		
	street systems and movement		
	networks;		
	(d) provide for the coordinated provision of <i>infrastructure</i> ; and		
	(e) retain, enhance and connect native		
	vegetation areas and other		
	ecologically important areas.		
PO28	Development in the Emerging	AO28	No acceptable outcome provided.
1 020	community zone provides for the	AOZO	The acceptable outcome provided.
	establishment of a mix of land uses and		
	housing types at a scale and intensity		
	and in a configuration that is sympathetic		
	to the character and amenity of		
	established residential neighbourhoods.		
Develop	oment in the Community Facilities Zone (	Sundale Nam	nbour Garden Village)
PO29	Development in the Community facilities	AO29	No acceptable outcome provided.
	zone (Sundale Nambour Garden		
	Village):-		
	(a) occurs in accordance with an		
	approved master plan for the whole		
	of the site that provides for facility		
	elements to be configured in a		
	functionally efficient and integrated		
	manner; (b) provides for a range of residential		
	care facilities and retirement		
	facilities;		
	(c) contributes to the creation of a		
	cluster of health-related business		
	uses which complement the		
	residential care facility/retirement		
	facility on the same site;		
	(d) provides for a limited range of other		
	business and community activities		
	which complement the residential		
	care facility/retirement facility on the		
	same <i>site</i> and residential uses in		
	the immediate area; and		
	(e) ensures that business activities have an intensity and scale which		
	do not detract from the role and		
	function of the Nambour Town		
	Centre as the key focus for		
	commercial and retail activities.		
PO30	Development in the Community facilities	AO30	In partial fulfilment of Performance
	zone (Sundale Nambour Garden Village)		Outcome PO30:-
	provides a built form that is sympathetic		
	to surrounding residential development,		Development in the community facilities
	with a transition of building height, bulk		zone (Sundale Nambour Garden Village)
	and scale at the Carter Road/Doolan		where adjoining or opposite a residential
	Street frontages.		use or land included in a residential zone,
			provides for buildings and structures to be
			setback from the corresponding site
			boundary a minimum distance equal to
DC24	Double properties the Compression to 1991	A 024	the height of the building or structure.
PO31	Development in the Community facilities zone (Sundale Nambour Garden	AO31	No acceptable outcome provided.
	zone (Sundale Nambour Garden Village):-		
	v iiiay <i>6).</i> -		

Performance C	Outcomes	Acceptable	Outcomes
(a) p	reserves the amenity of adjacent		
la	and and dwelling houses;		
(b) d	loes not dominate the streetscape		
a	nd contributes positively to local		
S	treetscape character;		
	rovides for buildings which are		
	lesigned to address and optimise		
	asual surveillance to public streets,		
	edestrian pathways, Petrie Creek		
	and other areas of community		
	ctivity;		
' '	naintains an adequate area suitable		
	or landscapes adjacent to the road		
	rontages;		
	rovides for on-site car parking to		
	e located and designed such that it		
	oes not dominate the <i>streetscape</i> ;		
, ,	naintains the visual continuity and		
	attern of buildings and landscape lements within the immediate area:		
_	provides for the protection and		
	ouffering of ecologically important		
	reas and local ecological linkages		
	dentified on Figure 7.2.22A		
1	Nambour local plan elements);		
•	ind		
	naintains and, wherever		
\ /	racticable, enhances pedestrian		
	and cycle connectivity along Petrie		
	Creek and to existing and planned		
	edestrian/cycle pathways.		

# Table 7.2.22.4.2 Nambour local plan supplementary table of consistent uses and potentially consistent uses in the Major centre zone

Note—this table overrides the consistent and potentially consistent uses specified in the zone codes in **Part 6 (Zones)** for the precincts specified.

Column 1		Column 2		
Consistent uses			entially consistent uses	
	or Centre Zone (Precinct NAM LPP-3 – Town Centro sidential activities	e Fran	ne)	
(a)	Caretaker's accommodation	Non	e	
(b)	Community residence  Dual occupancy (where forming part of a mixed use development)			
(d)	Dwelling unit			
(e)	Multiple dwelling			
(f)	Residential care facility			
(g)	Resort complex			
(h)	Retirement facility			
(i)	Rooming accommodation			
(j)	Short-term accommodation			
Bus	siness activities			
(a)	Adult store (where not located in an adult store	(a)	Garden centre (where exceeding a gross leasable	
	sensitive use area)		floor area of 300m <sup>2</sup> )	
(b)	Agricultural supplies store	(b)	Hardware and trade supplies (where exceeding a	
(c)	Bar		gross leasable floor area of 300m²)	
(d)	Car wash			
(e)	Food and drink outlet (where not incorporating a drive-through facility)			
(f)	Funeral parlour			
(g)	Garden centre (where not exceeding a gross leasable floor area of 300m²)			
(h)	Hardware and trade supplies (where not exceeding a gross leasable floor area of 300m²)			
(i)	Health care services			
(j)	Home based business (where other than a high impact home based business activity)			
(k)	Office			

Column 1		Column 2			
	Consistent uses Potentially consistent uses				
(l)	Sales office				
` '	Service station				
(n)	Shop (where occupying not more than 200m² of				
	gross leasable floor area)				
(o)	Showroom				
(p)	Veterinary services				
Industrial activities					
(a)	Low impact industry (where occupying not more	Research and technology industry			
	than 200m <sup>2</sup> of gross leasable floor area)				
(b)	Medium impact industry (where for a micro-				
	brewery)				
(c)	Service industry				
Community activities					
(a)	Child care centre	None			
(b)	Community care centre				
(c)	Community use				
(d)	Educational establishment				
(e)	Emergency services				
(f)	Place of worship				
Sport and recreation activities					
(a)	Club	None			
(b)	Indoor sport and recreation				
(c)	Park				
Other activities					
(a)	Parking station	None			
(b)	Telecommunications facility (where other than a				
	freestanding tower)				
(c)	Utility installation (where a local utility)				

## Table 7.2.22.4.3 Nambour local plan supplementary table of consistent uses and potentially consistent uses in the Local centre zone

Note—This table overrides the consistent and potentially consistent uses specified in the zone codes in **Part 6 (Zones)** for the precincts specified.

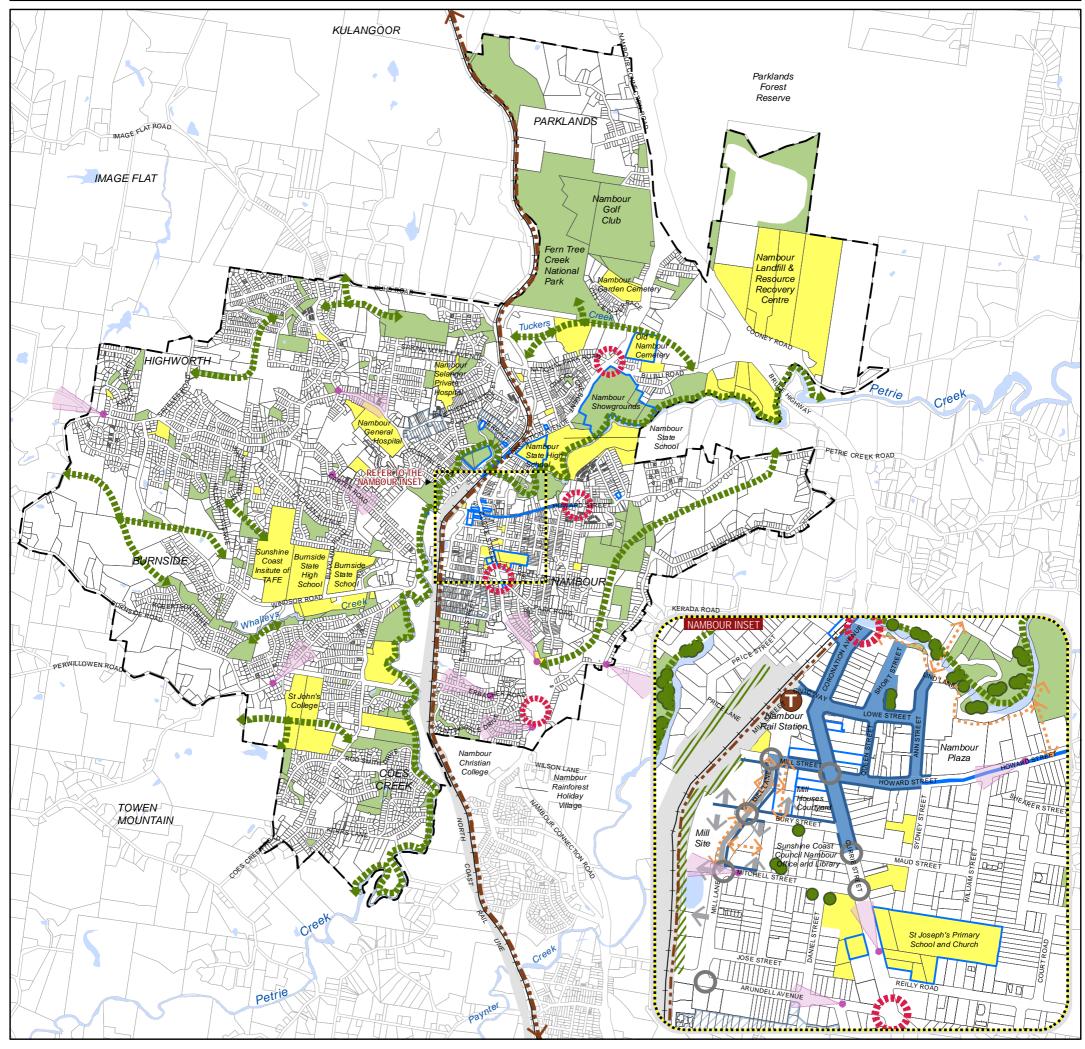
	umn 1	Column 2			
	sistent uses	Potentially consistent uses			
_	Local Centre Zone (Precinct NAM LPP-4 – Nambour Health Hub)				
	Residential activities				
(a)	Caretaker's accommodation	(a) Retirement facility			
(b)	Community residence	(b) Residential care facility			
(c)	Dual occupancy (where forming part of a <i>mixed use development</i> )				
(d)	Dwelling unit				
(e)	Multiple dwelling				
(f)	Rooming accommodation				
(g)	Short-term accommodation				
Bus	iness activities				
(a)	Food and drink outlet (other than where	Theatre (other than a multiplex cinema)			
	incorporating a drive-through facility or where for a				
	high volume convenience restaurant)				
(b)	Funeral parlour				
(c)	Health care services				
(d)	Home based business (other than where involving a				
	high impact home based business activity)				
(e)	Office				
(f)	Sales office				
(g)	Shop (where having a gross leasable floor area not exceeding 200m²)				
(h)	Shopping centre (where having a total gross				
	leasable floor area not exceeding 1000m <sup>2</sup> and any				
	individual shop tenancy does not exceed a gross				
	leasable floor area of 200m²)				
Industrial activities					
	vice industry	None			
Community activities					
(a)	Child care centre	None			
(b)	Community care centre				
(c)	Community use				
(d)	Educational establishment				
(e)	Emergency services				
(f)	Hospital				



Column 1 Consistent uses	Column 2 Potentially consistent uses		
(g) Place of worship			
Sport and recreation activities			
Park	None		
Other activities			
(a) Parking station (b) Utility installation (where a local utility)	None		



### Sunshine Coast Planning Scheme 2014 **Nambour Local Plan Area**



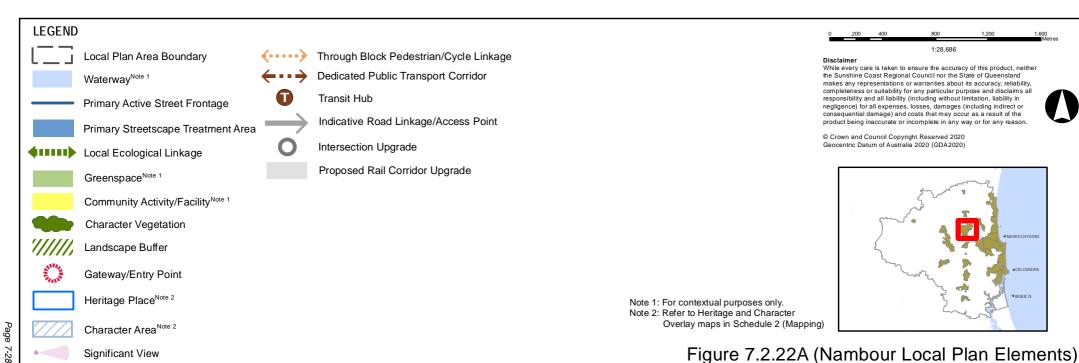


Figure 7.2.22B Typical vertical proportions along part of Currie Street

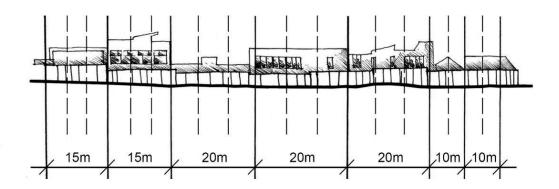


Figure 7.2.22C Articulated and 'fine grain' skyline

